\star	Roll Call Number
*****	22-1407

A	genda Item Numbei
	<i>3</i> 7

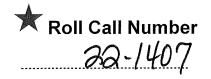
SET HEARING FOR APPROVAL OF DOCUMENTS FOR VACATION OF STREET AND ALLEY RIGHT-OF-WAY LOCATED BETWEEN SOUTHEAST 14TH STREET AND SOUTHEAST 18TH STREET, SOUTH OF EAST COURT AVENUE AND NORTH OF THE IOWA INTERSTATE RAILROAD, AND CONVEYANCE TO ROLL-OFFS OF DES MOINES, INC. FOR \$161,800.00

WHEREAS, on March 25, 2019, by Roll Call No. 19-0464, the City Council of the City of Des Moines, Iowa, received and filed a communication from the Plan and Zoning Commission recommending approval of a request from Roll-Offs of Des Moines, Inc. to vacate the following segments of right-of-way in the vicinity of the 100 block of Southeast 15th Street, between Southeast 14th Street and Southeast 18th Street, and between East Court Avenue on the north and the Iowa Interstate Railway on the south, to allow for assemblage and redevelopment:

- A) Johnson Court from a point 472 feet south of East Vine Street to the Iowa Interstate Railroad.
- B) Southeast 14th Court from a point 270 feet south of East Vine Street Avenue to the Iowa Interstate Railroad.
- C) Southeast 15th Street from a point 360 feet south of East Vine Street Avenue to the Iowa Interstate Railroad.
- D) Southeast 15th Court from a point 360 feet south of East Vine Street to the Iowa Interstate Railroad.
- E) Southeast Astor Street from a point 225 feet south of East Vine Street to the Iowa Interstate Railroad.
- F) Southeast 16th Street from a point 180 feet south of East Vine Street to the Iowa Interstate Railroad.
- G) Southeast 16th Court from a point 132 feet south of East Vine Street to the Iowa Interstate Railroad.
- H) East Vine Street from Southeast 16th Court to East 18th Street.
- I) The east/west alley between East Court Avenue and East Vine Street from Southeast 16th Court to a point approximately 220 feet to east;

subject to the following conditions:

- 1. A sufficient portion of requested East Vine Street Right-of-Way (part H) shall be excluded from the vacation given the existing railroad activity, such portion will be approved by the City Engineer;
- 2. Conveyance of any of the requested Right-of-Way shall only occur in accordance with a redevelopment plan that is approved by City Council;
- 3. Easements for any existing utilities shall be provided until such time that they are abandoned or relocated at the applicant's expense;
- 4. Any development that incorporates the subject Right-of-Way shall comply with all Zoning and Site Plan requirements;
- 5. Any development that incorporates the subject Right-of-Way shall comply with the Tree Removal and Mitigation Ordinance contained in Chapter 42 Article X of the City Code; and



Agenda Ite	m Number
2	57

WHEREAS, Roll-Offs of Des Moines, Inc. further requested the vacation and conveyance of two other small sections of East 15th Street and East 15th Court right-of-way, subject to the reservation of any necessary easements for all existing utilities in place until such time that they are abandoned or are relocated and further subject to all conditions contained in Roll Call 19-0464, the Plan and Zoning Commission recommendation to City Council, dated March 25, 2019, which request was not presented to the City's Plan and Zoning Commission for review and has instead been determined by the City Traffic Engineer to have no significant impact upon the public use of the right-of-way, in accordance with Municipal Code 102-286(b); and

WHEREAS, Roll-Offs of Des Moines, Inc., 20 East 18th Street, has offered to the City of Des Moines ("City") the purchase price of \$161,800.00 for the purchase of the right-of-way in the vicinity of the 100 block of Southeast 15th Street, between Southeast 14th Street and Southeast 18th Street, and between East Court Avenue on the north and the Iowa Interstate Railway, (hereinafter "Property") to allow for assemblage with its adjoining property for redevelopment and expansion of its existing business, subject to the following conditions:

- (1) Reservation of any necessary easements for all existing utilities in place until such time that they are abandoned or relocated at the Roll-Offs of Des Moines, Inc.'s expense;
- (2) Compliance with the City of Des Moines Tree Removal and Mitigation Ordinance contained in Chapter 42, Article X of the City Code;
- (3) Compliance with all City of Des Moines Zoning and Site Plan requirements; and
- (4) A City of Des Moines City Council approved redevelopment plan;

which price reflects the fair market value as determined by the City's Real Estate Division; and

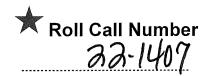
WHEREAS, the City has no known current or anticipated public need for the Property proposed to be vacated and sold, subject to the conditions stated above, and the City will not be inconvenienced by the vacation and sale of said Property.

NOW, THEREFORE, BE IT RESOLVED by the City Council of the City of Des Moines, Iowa:

1. That the City Council of the City of Des Moines, Iowa, shall consider adoption of an ordinance permanently vacating various segments of right-of-way in the vicinity of the 100 block of Southeast 15th Street, between Southeast 14th Street and Southeast 18th Street, and between East Court Avenue on the north and the Iowa Interstate Railway on the south, Des Moines, Iowa, legally described as follows:

JOHNSON COURT VACATION DESCRIPTION:

ALL THAT PART OF THE JOHNSON COURT PUBLIC RIGHT-OF-WAY LYING EAST OF AND ADJOINING LOT 56 IN THE O.P. OF THE WEST ONE-HALF OF LOT 31 IN BROOKS & CO'S ADDITION, AN OFFICIAL PLAT, DES MOINES, POLK COUNTY, IOWA. SAID TRACT OF LAND LYING SOUTH OF THE EASTERLY EXTENSION OF THE NORTH LINE OF SAID LOT 56 AND NORTH OF THE EASTERLY EXTENSION OF THE SOUTH LINE OF SAID LOT 56. SAID TRACT OF LAND CONTAINS 710 SQUARE FEET.



Agenda	Item	Number
 	8	17

SE. 14th COURT VACATION DESCRIPTION:

ALL THAT PART OF THE SE. 14th COURT PUBLIC RIGHT-OF-WAY LYING EAST OF AND ADJOINING LOTS 11, 12, 13 AND 14 IN REES'S SUBDIVISION OF LOT 30 BROOKS & CO'S ADDITION. SAID TRACT OF LAND LYING SOUTH OF THE EASTERLY EXTENSION OF THE NORTH LINE OF SAID LOT 14 AND NORTH OF THE EASTERLY EXTENSION OF THE SOUTH LINE OF SAID LOT 11. SAID TRACT OF LAND CONTAINS 9,970 SQUARE FEET.

SE. 15th STREET VACATION DESCRIPTION:

ALL THAT PART OF THE SE. 15th STREET PUBLIC RIGHT-OF-WAY LYING WEST OF AND ADJOINING LOT 9 IN BRANDT & JACOB'S SUBDIVISION, AN OFFICIAL PLAT, DES MOINES, POLK COUNTY, IOWA. SAID TRACT OF LAND LYING SOUTH OF THE WESTERLY EXTENSION OF THE NORTH LINE OF SAID LOT 9 AND NORTH OF THE NORTHERLY RIGHT-OF-WAY LINE OF THE IOWA INTERSTATE RAILROAD AS IS IT PRESENTLY ESTABLISHED. SAID PUBLIC ROAD RIGHT-OF-WAY BEING EXTENDED SOUTH TO THE NORTHERLY RIGHT-OF-WAY LINE OF SAID RAILROAD. SAID TRACT OF LAND CONTAINS 10,060 SQUARE FEET.

AND

ALL THAT PART OF SE 15TH STREET RIGHT OF WAY LYING SOUTH OF THE EASTERLY EXTENSION OF THE NORTH LINE OF LOT 7 IN D.REE'S SUBDIVISION OF LOT 30 OF BROOKS AND CO'S ADDITION, AN OFFICIAL PLAT, AND LYING NORTH OF THE WESTERLY EXTENSION OF THE NORTH LINE OF LOT 9 IN BRANDT & JACOBS' SUBDIVISION, AN OFFICIAL PLAT, ALL NOW INCLUDED IN AND FORMING A PART OF CITY OF DES MOINES, POLK COUNTY, IOWA, AND CONTAINING APPROXIMATELY 4,800 SQUARE FEET.

SE. 15th COURT VACATION DESCRIPTION:

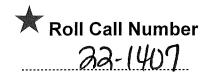
ALL THAT PART OF THE SE. 15th COURT PUBLIC RIGHT-OF-WAY LYING EAST OF AND ADJOINING LOT 9 IN BRANDT & JACOB'S SUBDIVISION, AN OFFICIAL PLAT, DES MOINES, POLK COUNTY, IOWA. SAID TRACT OF LAND LYING SOUTH OF A LINE BETWEEN THE NORTHEAST CORNER OF SAID LOT 9 AND THE NORTHWEST CORNER OF LOT 10 IN SAID BRANDT & JACOB'S SUBDIVISION. SAID TRACT OF LAND CONTAINS 2,940 SQUARE FEET.

AND

ALL THAT PART OF SE 15TH COURT RIGHT OF WAY LYING SOUTH OF THE EASTERLY EXTENSION OF THE NORTH LINE OF LOT 6 IN BRANDT & JACOBS' SUBDIVISION, AN OFFICIAL PLAT, AND LYING NORTH OF A LINE RUNNING BETWEEN THE NORTHEAST CORNER OF LOT 9 IN SAID BRANDT & JACOBS' SUBDIVISION AND THE NORTHWEST CORNER OF LOT 10 IN SAID BRANDT & JACOBS' SUBDIVISION, ALL NOW INCLUDED IN AND FORMING A PART OF CITY OF DES MOINES, POLK COUNTY, IOWA, AND CONTAINING APPROXIMATELY 7,293 SQUARE FEET.

SE. ASTOR STREET VACATION DESCRIPTION:

ALL THAT PART OF THE SE. ASTOR STREET PUBLIC ROAD RIGHT-OF-WAY LYING WEST OF AND ADJOINING LOTS 9 AND 10 IN THE O. P. OF BLOCK 28 AND PART OF LOT 27 IN BROOK'S & CO'S



Agenda Item Number
27

ADDITION, AN OFFICIAL PLAT, DES MOINES, POLK COUNTY, IOWA. SAID TRACT OF LAND LYING SOUTH OF THE WESTERLY EXTENSION OF THE NORTH LINE OF SAID LOT 9 AND NORTH OF THE NORTHERLY RIGHT-OF-WAY LINE OF THE IOWA INTERSTATE RAILROAD AS IT IS PRESENTLY ESTABLISHED. SAID PUBLIC ROAD RIGHT-OF-WAY BEING EXTENDED SOUTH TO THE NORTHERLY RIGHT-OF-WAY LINE OF SAID RAILROAD. SAID TRACT OF LAND CONTAINS 16,310 SQUARE FEET.

SE. 16th STREET VACATION DESCRIPTION:

ALL THAT PART OF THE SE 16th STREET PUBLIC ROAD RIGHT-OF-WAY LYING WEST OF AND ADJOINING LOTS 9 AND 10 IN THE SOUTH PART OF LOT 27 IN BROOK'S & CO'S ADDITION, AN OFFICIAL PLAT, DES MOINES, POLK COUNTY, IOWA. SAID TRACT OF LAND LYING SOUTH OF A LINE BETWEEN THE NORTHWEST CORNER OF SAID LOT 9 IN SAID PART OF LOT 27 IN BROOK'S & CO'S ADDITION AND THE NORTHEAST CORNER OF LOT 12 IN THE O. P. OF BLOCK 28 AND PART OF LOT 27 IN BROOK'S & CO'S ADDITION, AN OFFICIAL PLAT, DES MOINES, POLK COUNTY, IOWA, AND NORTH OF THE NORTHERLY RIGHT-OF-WAY LINE OF THE IOWA INTERSTATE RAILROAD AS IT IS PRESENTLY ESTABLISHED. SAID PUBLIC ROAD RIGHT-OF-WAY BEING EXTENDED SOUTH TO THE NORTHERLY RIGHT-OF-WAY LINE OF SAID RAILROAD. SAID TRACT OF LAND CONTAINS 14,045 SQUARE FEET.

SE. 16th COURT VACATION DESCRIPTION:

ALL THAT PART OF THE SE 16th COURT PUBLIC ROAD RIGHT-OF-WAY LYING EAST OF AND ADJOINING LOTS 7 AND 11 IN THE SOUTH PART OF LOT 27 IN BROOK'S & CO'S ADDITION, AN OFFICIAL PLAT, DES MOINES, POLK COUNTY, IOWA. SAID TRACT OF LAND LYING SOUTH OF THE EASTERLY EXTENSION OF THE NORTH LINE OF SAID LOT 7 AND NORTH OF THE NORTHERLY RIGHT-OF-WAY LINE OF THE IOWA INTERSTATE RAILROAD AS IT IS PRESENTLY ESTABLISHED. SAID PUBLIC ROAD RIGHT-OF-WAY BEING EXTENDED SOUTH TO THE NORTHERLY RIGHT-OF-WAY LINE OF SAID RAILROAD. SAID TRACT OF LAND CONTAINS 9,585 SQUARE FEET.

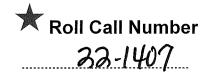
BLOCK 1, I. N. THOMAS SUBDIVISION ALLEY VACATION DESCRIPTION:

ALL THAT PART OF THE EAST-WEST PUBLIC ALLEY RIGHT-OF-WAY LYING NORTH OF AND ADJOINING LOTS 12 THRU 16 INCLUSIVE IN BLOCK 1, I. N. THOMAS SUBDIVISION, AN OFFICIAL PLAT, DES MOINES, POLK COUNTY, IOWA. SAID TRACT OF LAND LYING WEST OF THE NORTHERLY EXTENSION OF THE EAST LINE OF SAID LOT 16 AND EAST OF THE EASTERLY RIGHT-OF-WAY LINE OF SE. 16th COURT AS IT IS PRESENTLY ESTABLISHED. SAID TRACT OF LAND CONTAINS 5,120 SQUARE FEET.

EAST VINE STREET VACATION DESCRIPTION: (PARCEL 2019-115)

AN IRREGULAR SHAPED PORTION OF EAST VINE STREET LYING EAST OF EAST 16th COURT AND WEST OF EAST 18th STREET AS THEY ARE PRESENTLY ESTABLISHED IN THE CITY OF DES MOINES, POLK COUNTY, IOWA DESCRIBED AS;

BEGINNING AT THE SOUTHEAST CORNER OF LOT 22 IN I. N. THOMAS SUBDIVISION, AN OFFICIAL PLAT, DES MOINES, POLK COUNTY, IOWA; THENCE S67°22'40"W, A DISTANCE OF 208.66 FEET TO THE NORTHEAST CORNER OF PARCEL 2018-130 AS SHOWN IN BOOK 17105 AT



Agenda Item Number

Date September 12, 2022

PAGE 817 IN THE OFFICE OF THE POLK COUNTY RECORDER; THENCE S89°55'20"W ALONG THE SOUTH RIGHT-OF-WAY LINE OF SAID VACATED EAST VINE STREET AND ALONG THE NORTH LINE OF SAID PARCEL 2018-130, A DISTANCE OF 511.30 FEET TO THE NORTHWEST CORNER OF SAID PARCEL 2018-130 AND TO THE EAST RIGHT-OF-WAY LINE OF SAID EAST 16th COURT; THENCE N00°22'30"W ALONG THE EAST RIGHT-OF-WAY LINE OF SAID EAST 16th COURT, A DISTANCE OF 80.00 FEET TO THE SOUTHWEST CORNER OF LOT 12 BLOCK 1 IN SAID I. N. THOMAS SUBDIVISION; THENCE N89°55'20"E ALONG THE NORTH RIGHT-OF-WAY LINE OF SAID VACATED EAST VINE STREET AND ALONG THE SOUTH LINE OF LOTS 12 THRU 22 IN SAID BLOCK 1, INCLUSIVE, A DISTANCE 704.43 FEET TO THE POINT OF BEGINNING. SAID TRACT OF LAND CONTAINS 48,620 SQUARE FEET (1.16 ACRES);

- 2. The City Council of the City of Des Moines, Iowa, further proposes to sell the vacated street right-of-way, as legally described and to the grantees and for the consideration identified below, subject to the following conditions:
 - (1) Reservation of any necessary easements for all existing utilities in place until such time that they are abandoned or relocated at the Roll-Offs Des Moines, Inc.'s expense;
 - (2) Compliance with the City of Des Moines Tree Removal and Mitigation Ordinance contained in Chapter 42, Article X of the City Code;
 - (3) Compliance with all City of Des Moines Zoning and Site Plan requirements; and
 - (4) A City of Des Moines City Council approved redevelopment plan;

Grantee: Roll-Offs Des Moines, Inc.

Consideration: \$161,800.00

Legal Description:

JOHNSON COURT DESCRIPTION:

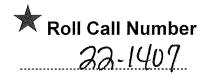
ALL THAT PART OF THE VACATED JOHNSON COURT PUBLIC RIGHT-OF-WAY LYING EAST OF AND ADJOINING LOT 56 IN THE O.P. OF THE WEST ONE-HALF OF LOT 31 IN BROOKS & CO'S ADDITION, AN OFFICIAL PLAT, DES MOINES, POLK COUNTY, IOWA. SAID TRACT OF LAND LYING SOUTH OF THE EASTERLY EXTENSION OF THE NORTH LINE OF SAID LOT 56 AND NORTH OF THE EASTERLY EXTENSION OF THE SOUTH LINE OF SAID LOT 56. SAID TRACT OF LAND CONTAINS 710 SQUARE FEET.

SE. 14th COURT DESCRIPTION:

ALL THAT PART OF THE VACATED SE. 14th COURT PUBLIC RIGHT-OF-WAY LYING EAST OF AND ADJOINING LOTS 11, 12, 13 AND 14 IN REES'S SUBDIVISION OF LOT 30 BROOKS & CO'S ADDITION. SAID TRACT OF LAND LYING SOUTH OF THE EASTERLY EXTENSION OF THE NORTH LINE OF SAID LOT 14 AND NORTH OF THE EASTERLY EXTENSION OF THE SOUTH LINE OF SAID LOT 11. SAID TRACT OF LAND CONTAINS 9,970 SQUARE FEET.

SE. 15th STREET DESCRIPTION:

ALL THAT PART OF THE VACATED SE. 15th STREET PUBLIC RIGHT-OF-WAY LYING WEST OF AND ADJOINING LOT 9 IN BRANDT & JACOB'S SUBDIVISION, AN OFFICIAL PLAT, DES MOINES, POLK COUNTY, IOWA. SAID TRACT OF LAND LYING SOUTH OF THE WESTERLY EXTENSION OF



Agenda Item Number

Date September 12, 2022

THE NORTH LINE OF SAID LOT 9 AND NORTH OF THE NORTHERLY RIGHT-OF-WAY LINE OF THE IOWA INTERSTATE RAILROAD AS IS IT PRESENTLY ESTABLISHED. SAID PUBLIC ROAD RIGHT-OF-WAY BEING EXTENDED SOUTH TO THE NORTHERLY RIGHT-OF-WAY LINE OF SAID RAILROAD. SAID TRACT OF LAND CONTAINS 10,060 SQUARE FEET.

AND

ALL THAT PART OF VACATED SE 15TH STREET RIGHT OF WAY LYING SOUTH OF THE EASTERLY EXTENSION OF THE NORTH LINE OF LOT 7 IN D.REE'S SUBDIVISION OF LOT 30 OF BROOKS AND CO'S ADDITION, AN OFFICIAL PLAT, AND LYING NORTH OF THE WESTERLY EXTENSION OF THE NORTH LINE OF LOT 9 IN BRANDT & JACOBS' SUBDIVISION, AN OFFICIAL PLAT, ALL NOW INCLUDED IN AND FORMING A PART OF CITY OF DES MOINES, POLK COUNTY, IOWA, AND CONTAINING APPROXIMATELY 4,800 SQUARE FEET.

SE. 15th COURT DESCRIPTION:

ALL THAT PART OF THE VACATED SE. 15th COURT PUBLIC RIGHT-OF-WAY LYING EAST OF AND ADJOINING LOT 9 IN BRANDT & JACOB'S SUBDIVISION, AN OFFICIAL PLAT, DES MOINES, POLK COUNTY, IOWA. SAID TRACT OF LAND LYING SOUTH OF A LINE BETWEEN THE NORTHEAST CORNER OF SAID LOT 9 AND THE NORTHWEST CORNER OF LOT 10 IN SAID BRANDT & JACOB'S SUBDIVISION. SAID TRACT OF LAND CONTAINS 2,940 SQUARE FEET.

AND

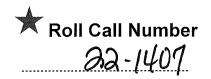
ALL THAT PART OF VACATED SE 15TH COURT RIGHT OF WAY LYING SOUTH OF THE EASTERLY EXTENSION OF THE NORTH LINE OF LOT 6 IN BRANDT & JACOBS' SUBDIVISION, AN OFFICIAL PLAT, AND LYING NORTH OF A LINE RUNNING BETWEEN THE NORTHEAST CORNER OF LOT 9 IN SAID BRANDT & JACOBS' SUBDIVISION AND THE NORTHWEST CORNER OF LOT 10 IN SAID BRANDT & JACOBS' SUBDIVISION, ALL NOW INCLUDED IN AND FORMING A PART OF CITY OF DES MOINES, POLK COUNTY, IOWA, AND CONTAINING APPROXIMATELY 7,293 SQUARE FEET.

SE. ASTOR STREET DESCRIPTION:

ALL THAT PART OF THE VACATED SE. ASTOR STREET PUBLIC ROAD RIGHT-OF-WAY LYING WEST OF AND ADJOINING LOTS 9 AND 10 IN THE O. P. OF BLOCK 28 AND PART OF LOT 27 IN BROOK'S & CO'S ADDITION, AN OFFICIAL PLAT, DES MOINES, POLK COUNTY, IOWA. SAID TRACT OF LAND LYING SOUTH OF THE WESTERLY EXTENSION OF THE NORTH LINE OF SAID LOT 9 AND NORTH OF THE NORTHERLY RIGHT-OF-WAY LINE OF THE IOWA INTERSTATE RAILROAD AS IT IS PRESENTLY ESTABLISHED. SAID PUBLIC ROAD RIGHT-OF-WAY BEING EXTENDED SOUTH TO THE NORTHERLY RIGHT-OF-WAY LINE OF SAID RAILROAD. SAID TRACT OF LAND CONTAINS 16,310 SQUARE FEET.

SE. 16th STREET DESCRIPTION:

ALL THAT PART OF THE VACATED SE 16th STREET PUBLIC ROAD RIGHT-OF-WAY LYING WEST OF AND ADJOINING LOTS 9 AND 10 IN THE SOUTH PART OF LOT 27 IN BROOK'S & CO'S ADDITION, AN OFFICIAL PLAT, DES MOINES, POLK COUNTY, IOWA. SAID TRACT OF LAND LYING SOUTH OF A LINE BETWEEN THE NORTHWEST CORNER OF SAID LOT 9 IN SAID PART OF LOT 27 IN



Agenda	Item	Nun	aber
	(3	

BROOK'S & CO'S ADDITION AND THE NORTHEAST CORNER OF LOT 12 IN THE O. P. OF BLOCK 28 AND PART OF LOT 27 IN BROOK'S & CO'S ADDITION, AN OFFICIAL PLAT, DES MOINES, POLK COUNTY, IOWA, AND NORTH OF THE NORTHERLY RIGHT-OF-WAY LINE OF THE IOWA INTERSTATE RAILROAD AS IT IS PRESENTLY ESTABLISHED. SAID PUBLIC ROAD RIGHT-OF-WAY BEING EXTENDED SOUTH TO THE NORTHERLY RIGHT-OF-WAY LINE OF SAID RAILROAD. SAID TRACT OF LAND CONTAINS 14,045 SQUARE FEET.

SE. 16th COURT DESCRIPTION:

ALL THAT PART OF THE VACATED SE 16th COURT PUBLIC ROAD RIGHT-OF-WAY LYING EAST OF AND ADJOINING LOTS 7 AND 11 IN THE SOUTH PART OF LOT 27 IN BROOK'S & CO'S ADDITION, AN OFFICIAL PLAT, DES MOINES, POLK COUNTY, IOWA. SAID TRACT OF LAND LYING SOUTH OF THE EASTERLY EXTENSION OF THE NORTH LINE OF SAID LOT 7 AND NORTH OF THE NORTHERLY RIGHT-OF-WAY LINE OF THE IOWA INTERSTATE RAILROAD AS IT IS PRESENTLY ESTABLISHED. SAID PUBLIC ROAD RIGHT-OF-WAY BEING EXTENDED SOUTH TO THE NORTHERLY RIGHT-OF-WAY LINE OF SAID RAILROAD. SAID TRACT OF LAND CONTAINS 9,585 SQUARE FEET.

BLOCK 1, I. N. THOMAS SUBDIVISION ALLEY DESCRIPTION:

ALL THAT PART OF THE VACATED EAST-WEST PUBLIC ALLEY RIGHT-OF-WAY LYING NORTH OF AND ADJOINING LOTS 12 THRU 16 INCLUSIVE IN BLOCK 1, I. N. THOMAS SUBDIVISION, AN OFFICIAL PLAT, DES MOINES, POLK COUNTY, IOWA. SAID TRACT OF LAND LYING WEST OF THE NORTHERLY EXTENSION OF THE EAST LINE OF SAID LOT 16 AND EAST OF THE EASTERLY RIGHT-OF-WAY LINE OF SE. 16th COURT AS IT IS PRESENTLY ESTABLISHED. SAID TRACT OF LAND CONTAINS 5,120 SQUARE FEET.

EAST VINE STREET DESCRIPTION: (PARCEL 2019-115)

AN IRREGULAR SHAPED PORTION OF VACATED EAST VINE STREET LYING EAST OF EAST 16th COURT AND WEST OF EAST 18th STREET AS THEY ARE PRESENTLY ESTABLISHED IN THE CITY OF DES MOINES, POLK COUNTY, IOWA DESCRIBED AS;

BEGINNING AT THE SOUTHEAST CORNER OF LOT 22 IN I. N. THOMAS SUBDIVISION, AN OFFICIAL PLAT, DES MOINES, POLK COUNTY, IOWA; THENCE \$67°22'40"W, A DISTANCE OF 208.66 FEET TO THE NORTHEAST CORNER OF PARCEL 2018-130 AS SHOWN IN BOOK 17105 AT PAGE 817 IN THE OFFICE OF THE POLK COUNTY RECORDER; THENCE \$89°55'20"W ALONG THE SOUTH RIGHT-OF-WAY LINE OF SAID VACATED EAST VINE STREET AND ALONG THE NORTH LINE OF SAID PARCEL 2018-130, A DISTANCE OF 511.30 FEET TO THE NORTHWEST CORNER OF SAID PARCEL 2018-130 AND TO THE EAST RIGHT-OF-WAY LINE OF SAID EAST 16th COURT; THENCE \$N00°22'30"W ALONG THE EAST RIGHT-OF-WAY LINE OF SAID EAST 16th COURT, A DISTANCE OF 80.00 FEET TO THE SOUTHWEST CORNER OF LOT 12 BLOCK 1 IN SAID I. N. THOMAS SUBDIVISION; THENCE \$N89°55'20"E ALONG THE NORTH RIGHT-OF-WAY LINE OF SAID VACATED EAST VINE STREET AND ALONG THE SOUTH LINE OF LOTS 12 THRU 22 IN SAID BLOCK 1, INCLUSIVE, A DISTANCE 704.43 FEET TO THE POINT OF BEGINNING. SAID TRACT OF LAND CONTAINS 48,620 SQUARE FEET (1.16 ACRES);

\bigstar	Roll Call Number
	22-1407

Agenda It	tem Numb	er
	27	

3. That the meeting of the City Council at which the adoption of said ordinance and the vacation and conveyance of such street right-of-way is to be considered shall be October 3, 2022, said meeting to be held at 5:00 p.m., in the City Council Chamber, City Hall, 400 Robert D. Ray Drive, Des Moines, Iowa.

In addition, the City Council shall receive written views, comments, objections and arguments from any resident or taxpayer of the City that are received by the City Clerk prior to 5:00 p.m. September 29, 2022 (City Clerk's Office, Des Moines City Hall, 400 Robert D. Ray Drive, 1st Floor, Des Moines, IA 50309; Email cityclerk@dmgov.org).

Please check the posted agenda in advance of the October 3, 2022 meeting for any update on the manner in which the public hearing will be conducted to comply with COVID-19 social distancing and safety guidelines.

- 4. That the City Clerk is hereby authorized and directed to publish notice of said proposal in the form hereto attached all in accordance with §362.3 of the Iowa Code.
- 5. Non-project related land sale proceeds are used to support general operating budget expenses: Org EG064090.

Moved by Latto to adopt. Second by BOLSO

APPROVED AS TO FORM:

/s/ Mackenzie L. Moreno

Mackenzie L. Moreno, Assistant City Attorney

COUNCIL ACTION	YEAS	NAYS	PASS	ABSENT
COWNIE	V			
BOESEN	V			
GATTO	V			
MANDELBAUM	V			
SHEUMAKER	V			
VOSS	V			
WESTERGAARD	V			,
TOTAL	7	1		
MOTION CARRIED			APPROVED	

7.11. Transper Course

CERTIFICATE

I, Laura Baumgartner, City Clerk of said City hereby certify that at a meeting of the City Council of said City of Des Moines, held on the above date, among other proceedings the above was adopted.

IN WITNESS WHEREOF, I have hereunto set my hand and affixed my seal the day and year first above written.

Laura Baumgartner, City Clerk