

### SET HEARING FOR APPROVAL OF DOCUMENTS FOR CONVEYANCE OF EXCESS CITY-OWNED PROPERTY LOCATED IN THE FOURMILE CREEK FLOODPLAIN TO POLK COUNTY, IOWA FOR THE USE AND BENEFIT OF THE POLK COUNTY CONSERVATION BOARD FOR THE LOWER FOURMILE CREEK GREENWAY PROJECT

**WHEREAS**, on July 15, 2019, by Roll Call No. 19-1121, the City Council of the City of Des Moines, Iowa ("City") approved the Lower Fourmile Creek Greenway Management and Maintenance Chapter 28E Agreement ("28E Agreement") between the City of Des Moines and the Polk County Conservation Board ("PCCB"); and

**WHEREAS**, the 28E Agreement provides for the transfer of certain lands from the City to Polk County to be managed by PCCB in accordance with the Lower Fourmile Creek Greenway Master Plan; and

**WHEREAS**, the City has identified a number of excess City-owned properties ("Property") that are ready to be transferred to Polk County under the terms of said 28E Agreement; and

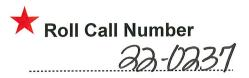
**WHEREAS**, in accordance with the 28E Agreement and Iowa Code 364.7, the City proposes to convey the Property to Polk County, Iowa, for the use and benefit of the Polk County Conservation Board at no cost for the public purpose of the Fourmile Creek Greenway Project, subject to the following conditions:

- a) Reservation of a permanent easement upon the Property for the continued use and maintenance of any public utilities now in place, including those for the benefit of the City of Des Moines and other public utilities, with the right of entry for servicing same.
- b) Compliance with the deed restrictions and open space requirements according to Title 44 of the Code of Federal Regulations (CFR) Part 80.19(a) for all properties acquired with funding from the U.S. Department of Homeland Security's Federal Emergency Management Agency (FEMA).
- c) Certification to the City every three (3) years that the federally funded properties are maintained consistent with the provisions of 44 CFR Part 80.
- d) The Property will revert back to the City in the event that PCCB ceases to exist or loses its eligibility status as a public entity or qualified conservation organization.
- e) Compliance with the Lower Fourmile Creek Greenway Master Plan.

**WHEREAS**, the City has received written approval from FEMA for the transfer of the Property to PCCB, subject to the conditions listed above.

NOW, THEREFORE, BE IT RESOLVED by the City Council of the City of Des Moines, Iowa, that:

1. The City Council of the City of Des Moines, Iowa proposes to convey the following Property, all located within NE Aurora Avenue on the north, E. 33<sup>rd</sup> Street and Colfax Avenue on the west, E. University Avenue on the south, and E. 42<sup>nd</sup> Street on the east, Des Moines, Iowa, as described below, to Polk County, Iowa,



for the use and benefit of the Polk County Conservation Board at no cost, subject to the conditions listed above:

LOTS 46, 47, 48, 49, 50, 51, 52, 53, 54, 55, 56, 57 AND 58, ELMWOOD PARK, AN OFFICIAL PLAT, NOW INCLUDED IN AND FORMING A PART OF THE CITY OF DES MOINES, POLK COUNTY, IOWA.

### AND

- **EXCEPT** THE WEST 10 FEET, LOTS 59, 60, 61 AND 62, ELMWOOD PARK, AN OFFICIAL PLAT, NOW INCLUDED IN AND FORMING A PART OF THE CITY OF DES MOINES, POLK COUNTY, IOWA.

### AND

THE SOUTH 60 FEET OF THE EAST 130 FEET OF LOT 4 IN BROADACRE, AN OFFICIAL PLAT, NOW INCLUDED IN AND FORMING A PART OF THE CITY OF DES MOINES, POLK COUNTY, IOWA.

# AND

LOTS 436, 437, 438, 439, 440, 441, 442, 443 AND 444 IN ELMWOOD PARK, AN OFFICIAL PLAT, NOW INCLUDED IN AND FORMING A PART OF THE CITY OF DES MOINES, POLK COUNTY, IOWA.

# AND

LOTS 259 AND 260 IN SUNRISE PARK, AN OFFICIAL PLAT, NOW INCLUDED IN AND FORMING A PART OF THE CITY OF DES MOINES, POLK COUNTY, IOWA.

#### AND

LOT 113 IN SUNRISE PARK, AN OFFICIAL PLAT, NOW INCLUDED IN AND FORMING A PART OF THE CITY OF DES MOINES, POLK COUNTY, IOWA.

#### AND

LOT 827 IN FOUR MILE, AN OFFICIAL PLAT, NOW INCLUDED IN AND FORMING A PART OF THE CITY OF DES MOINES, POLK COUNTY, IOWA.

# AND

LOTS 646, 647 AND 648 IN FOUR MILE, AN OFFICIAL PLAT, NOW INCLUDED IN AND FORMING A PART OF THE CITY OF DES MOINES, POLK COUNTY, IOWA.

$\star$	Roll	Call	Nur	nber	
		Ő	32-	D237	

AND

LOTS 679, 680 AND 681 IN FOUR MILE, AN OFFICIAL PLAT, NOW INCLUDED IN AND FORMING A PART OF THE CITY OF DES MOINES, POLK COUNTY, IOWA.

AND

LOTS 858, 859, 860, 892 AND 893 IN FOUR MILE, AN OFFICIAL PLAT, NOW INCLUDED IN AND FORMING A PART OF THE CITY OF DES MOINES, POLK COUNTY, IOWA.

AND

LOTS 638, 639 AND 640 IN FOUR MILE, AN OFFICIAL PLAT, NOW INCLUDED IN AND FORMING A PART OF THE CITY OF DES MOINES, POLK COUNTY, IOWA.

AND

- EXCEPT THE WEST 10 FEET, LOTS 63, 64, 65, 66, 67, 68, 69, 70 AND 71, ELMWOOD PARK, AN OFFICIAL PLAT, NOW INCLUDED IN AND FORMING A PART OF THE CITY OF DES MOINES, POLK COUNTY, IOWA.

AND

ALL OF LOT 980, FOUR MILE, AN OFFICIAL PLAT, LYING NORTHEASTERLY OF THE FOLLOWING DESCRIBED LINE:

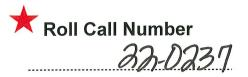
BEGINNING AT A POINT ON THE NORTHWESTERLY LINE OF SAID LOT 980, SAID POINT BEING 290 FEET NORTHEAST ALONG SAID NORTHWESTERLY LINE FROM THE NORTHWEST CORNER OF SAID LOT 980; THENCE SOUTHEASTERLY ALONG A STRAIGHT LINE TO A POINT ON THE NORTHWESTERLY LINE OF LOT 979 OF SAID FOUR MILE, SAID POINT BEING 220 FEET NORTHEAST ALONG SAID NORTHWESTERLY LINE FROM THE NORTHWEST CORNER OF SAID LOT 979,

ALL NOW INCLUDED IN AND FORMING A PART OF THE CITY OF DES MOINES, POLK COUNTY, IOWA, AND CONTAINING APPROXIMATELY 42,046 SQUARE FEET.

AND

ALL OF LOT 981, FOUR MILE, AN OFFICIAL PLAT, LYING NORTHEASTERLY OF THE FOLLOWING DESCRIBED LINE:

BEGINNING AT A POINT ON THE NORTHWESTERLY LINE OF SAID LOT 981, SAID POINT BEING 260 FEET NORTHEAST ALONG SAID NORTHWESTERLY LINE FROM THE NORTHWEST CORNER OF SAID LOT 981; THENCE SOUTHEASTERLY ALONG A



STRAIGHT LINE TO A POINT ON THE SOUTHEASTERLY LINE OF SAID LOT 981, SAID POINT BEING 290 FEET NORTHEAST ALONG SAID SOUTHEASTERLY LINE FROM THE SOUTHWEST CORNER OF SAID LOT 981,

ALL NOW INCLUDED IN AND FORMING A PART OF THE CITY OF DES MOINES, POLK COUNTY, IOWA, AND CONTAINING APPROXIMATELY 24,735 SQUARE FEET.

AND

ALL OF THE NORTH HALF (1/2) OF LOT 979, FOUR MILE, AN OFFICIAL PLAT, LYING NORTHEASTERLY OF THE FOLLOWING DESCRIBED LINE:

BEGINNING AT A POINT ON THE NORTHWESTERLY LINE OF SAID NORTH HALF (1/2) OF SAID LOT 979, SAID POINT BEING 220 FEET NORTHEAST ALONG SAID NORTHWESTERLY LINE FROM THE NORTHWEST CORNER OF SAID NORTH HALF (1/2) OF SAID LOT 979; THENCE SOUTHEASTERLY ALONG A STRAIGHT LINE TO A POINT ON THE SOUTHEASTERLY LINE OF SAID NORTH HALF (1/2) OF SAID LOT 979, SAID POINT BEING 220 FEET NORTHEAST ALONG SAID SOUTHEASTERLY LINE FROM THE SOUTHWEST CORNER OF SAID NORTH HALF (1/2) OF SAID LOT 979,

ALL NOW INCLUDED IN AND FORMING A PART OF THE CITY OF DES MOINES, POLK COUNTY, IOWA, AND CONTAINING APPROXIMATELY 10,282 SQUARE FEET.

AND

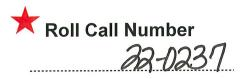
LOTS 354 AND 355, DOUGLAS ACRES, PLAT 3, AN OFFICIAL PLAT, NOW INCLUDED IN AND FORMING A PART OF THE CITY OF DES MOINES, POLK COUNTY, IOWA.

# AND

THE EAST 299 FEET OF THE NORTH 5 FEET OF LOT 1, BROADACRE, AN OFFICIAL PLAT; AND

THE EAST 299 FEET OF LOT A OF SAID BROADACRE; AND

- EXCEPT THE WEST 10 FEET, ALL THAT PART OF THE VACATED EAST WASHINGTON AVENUE RIGHT-OF-WAY LYING SOUTH OF AND ADJOINING LOTS 58 AND 59, ELMWOOD PARK, AN OFFICIAL PLAT; AND



ALL THAT PART OF THE VACATED EAST WASHINGTON AVENUE RIGHT-OF-WAY LYING BETWEEN THE SOUTHERLY EXTENSION OF THE EAST LINE OF SAID LOT 58 AND THE EAST LINE OF SAID ELMWOOD PARK; AND

ALL THAT PART OF THE VACATED EAST 42<sup>ND</sup> STREET RIGHT-OF-WAY LYING EAST OF AND ADJOINING LOTS 46 THROUGHT 58, ALL IN SAID ELMWOOD PARK; AND

ALL OF THE WEST 40 FEET OF THE NORTHEAST QUARTER (NE ¼) OF SECTION 33, TOWNSHIP 79 NORTH, RANGE 23 WEST OF THE 5<sup>TH</sup> P.M., LYING BETWEEN THE EASTERLY EXTENSION OF THE NORTH LINE OF SAID LOT 46 OF ELMWOOD PARK AND THE SOUTH LINE OF SAID NORTHEAST QUARTER (NE ¼);

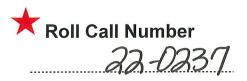
ALL NOW INCLUDED IN AND FORMING A PART OF THE CITY OF DES MOINES, POLK COUNTY, IOWA.

2. A public hearing shall be held on March 7, 2022, at 5:00 p.m. in the City Council Chamber, City Hall, 400 Robert D. Ray Drive, Des Moines, Iowa. At that time, the City Council will consider the above-described proposal and any other(s) submitted prior to or during the public hearing.

In addition, the City Council shall receive written views, comments, objections and arguments from any resident or taxpayer of the City that are received by the City Clerk prior to 5:00 p.m. March 4, 2022 (City Clerk's Office, Des Moines City Hall, 400 Robert D. Ray Drive, 1st Floor, Des Moines, IA 50309; Email cityclerk@dmgov.org).

3. The City Clerk is hereby authorized and directed to publish notice of said proposal and hearing in the form hereto attached, all in accordance with Section 362.3 of the Iowa Code.

4. There will be no proceeds associated with the conveyance of this property.



Agenda Item Number

Latts\_to adopt, Second by Boeser Moved by

APPROVED AS TO FORM:

/s/ *Lisa A. Wieland* Lisa A Wieland, Assistant City Attorney

*						
	COUNCIL ACTION	YEAS	NAYS	PASS	ABSENT	CERTIFICATE
	COWNIE					
	BOESEN	V				I, P. Kay Cmelik, City Clerk of said City hereby
	GATTO	V				certify that at a meeting of the City Council of said City of Des Moines, held on the above date, among
	MANDELBAUM	V				other proceedings the above was adopted.
	SHEUMAKER	V				
	VOSS	V				IN WITNESS WHEREOF, I have hereunto set my hand and affixed my seal the day and year first
	WESTERGAARD	~				above written.
	TOTAL	1				
l 1	MITTON ARRIED	hhi	lou	M	Mayor	May Cmilik City Clerk