

# SET HEARING FOR APPROVAL OF DOCUMENTS FOR VACATION OF PORTIONS OF 12<sup>TH</sup> STREET AND KEOSAUQUA WAY RIGHT-OF-WAY ADJOINING 1201 KEOSAUQUA WAY AND CONVEYANCE OF A PERMANENT EASEMENT FOR BUILDING ENCROACHMENT AND A PERMANENT EASEMENT FOR BUILDING ENCROACHMENT-DOOR SWING TO AUST REAL ESTATE, LLC FOR \$11,280

WHEREAS, on May 10, 2021, by Roll Call No. 21-0690, the City Council of the City of Des Moines, Iowa voted to receive and file a recommendation from the City Plan and Zoning Commission to approve a request from Aust Real Estate, LLC, owner of property at 1201 Keosauqua Way, to vacate portions of Crocker Street, 12<sup>th</sup> Street and Keosauqua Way right-of-way adjoining 1201 Keosauqua Way, Des Moines, Iowa, subject to the reservation of any easements for all existing utilities until such time that they are abandoned or relocated; and

WHEREAS, Aust Real Estate, LLC has offered to the City of Des Moines ("City") the purchase price of \$11,280.00, which price reflects \$5,520.00 for a Permanent Easement for Building Encroachment and \$5,760.00 for a Permanent Easement for Building Encroachment – Door Swing, for the purchase of such easement interests in the vacated Crocker Street, 12<sup>th</sup> Street and Keosauqua Way right-of-way adjoining 1201 Keosauqua Way, Des Moines, Iowa (hereinafter "Property"), to allow for door swing encroachments and existing building encroachments into the vacated right-of-way, which price reflects the fair market value of the Property as determined by the City's Real Estate Division; and

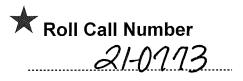
**WHEREAS**, the City has no known current or anticipated public need for the Property proposed to be vacated, and the City will not be inconvenienced by the vacation of said Property and conveyance of a Permanent Easement for Building Encroachment and a Permanent Easement for Building Encroachment – Door Swing therein.

**NOW, THEREFORE, BE IT RESOLVED** by the City Council of the City of Des Moines, Iowa, that:

1. That the City Council of the City of Des Moines, Iowa, shall consider adoption of an ordinance permanently vacating portions of Crocker Street, 12<sup>th</sup> Street and Keosauqua Way right-of-way adjoining 1201 Keosauqua Way, Des Moines, Iowa, legally described as follows:

A PART OF CROCKER STREET RIGHT-OF-WAY LYING NORTH AND ADJACENT TO THE NORTH LINE OF LOT 3, FERRINGTON PLACE, AN OFFICIAL PLAT NOW INCLUDED IN AND FORMING A PART OF THE CITY OF DES MOINES, POLK COUNTY, IOWA AND BEING MORE PARTICULARLY DESCRIBED AS FOLLOWS:

COMMENCING AT THE NORTHEAST CORNER OF THE WEST 80 FEET OF LOT 18, BLOCK 1, WHITES ADDITION, AN OFFICIAL PLAT; THENCE NORTH 89°22'09" WEST ALONG THE SOUTH RIGHT-OF-WAY LINE OF CROCKER STREET, 234.42 FEET AND TO THE POINT OF BEGINNING; THENCE CONTINUING NORTH 89°22'09" WEST ALONG SAID SOUTH RIGHT-OF-WAY LINE, 30.00 FEET; THENCE NORTH 00°37'51" EAST, 6.00 FEET; THENCE SOUTH 89°22'09" EAST, 30.00 FEET; THENCE SOUTH 00°37'51" WEST, 6.00 FEET TO THE POINT OF BEGINNING AND CONTAINING 180 S.F.



AND

A PART OF CROCKER STREET RIGHT-OF-WAY LYING NORTH AND ADJACENT TO THE NORTH LINE OF LOT 2, FERRINGTON PLACE, AN OFFICIAL PLAT NOW INCLUDED IN AND FORMING A PART OF THE CITY OF DES MOINES, POLK COUNTY, IOWA AND BEING MORE PARTICULARLY DESCRIBED AS FOLLOWS:

COMMENCING AT THE NORTHEAST CORNER OF THE WEST 80 FEET OF LOT 18, BLOCK 1, WHITES ADDITION, AN OFFICIAL PLAT; THENCE NORTH 89°22'09" WEST ALONG THE SOUTH RIGHT-OF-WAY LINE OF CROCKER STREET, 160.38 FEET AND TO THE POINT OF BEGINNING; THENCE CONTINUING NORTH 89°22'09" WEST ALONG SAID SOUTH RIGHT-OF-WAY LINE, 5.00 FEET; THENCE NORTH 00°37'51" EAST, 5.00 FEET; THENCE SOUTH 89°22'09" EAST, 5.00 FEET; THENCE SOUTH 00°37'51" WEST, 5.00 FEET TO THE POINT OF BEGINNING AND CONTAINING 25 S.F.

#### AND

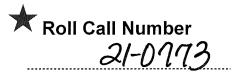
A PART OF 12TH STREET RIGHT-OF-WAY LYING EAST AND ADJACENT TO THE EAST LINE OF LOT 2, FERRINGTON PLACE, AN OFFICIAL PLAT NOW INCLUDED IN AND FORMING A PART OF THE CITY OF DES MOINES, POLK COUNTY, IOWA AND BEING MORE PARTICULARLY DESCRIBED AS FOLLOWS:

COMMENCING AT THE NORTHEAST CORNER OF THE WEST 80 FEET OF LOT 18, BLOCK 1, WHITES ADDITION, AN OFFICIAL PLAT; THENCE NORTH 89°22'09" WEST ALONG THE SOUTH RIGHT-OF-WAY LINE OF CROCKER STREET, 146.01 FEET TO THE NORTHEAST CORNER OF SAID LOT 2 AND ALSO THE WEST RIGHT-OF-WAY LINE OF 12TH STREET; THENCE SOUTH 00°20'33" EAST ALONG SAID WEST RIGHT-OF-WAY LINE, 86.72 FEET AND TO THE POINT OF BEGINNING; THENCE NORTH 89°39'27" EAST, 5.00 FEET; THENCE SOUTH 00°20'33" EAST, 5.00 FEET; THENCE SOUTH 89°39'27" WEST, 5.00 FEET; THENCE SOUTH 00°20'33" WEST ALONG SAID WEST RIGHT-OF-WAY LINE, 5.00 FEET; THENCE NORTH 00°20'33" WEST ALONG SAID WEST RIGHT-OF-WAY LINE, 5.00 FEET; THENCE NORTH 00°20'33" WEST ALONG SAID WEST RIGHT-OF-WAY LINE, 5.00 FEET TO THE POINT OF BEGINNING AND CONTAINING 25 S.F.

#### AND

A PART OF KEOSAUQUA WAY RIGHT-OF-WAY LYING SOUTH AND ADJACENT TO THE SOUTHWESTERLY LINE OF LOTS 1 AND 2, FERRINGTON PLACE, AN OFFICIAL PLAT NOW INCLUDED IN AND FORMING A PART OF THE CITY OF DES MOINES, POLK COUNTY, IOWA AND BEING MORE PARTICULARLY DESCRIBED AS FOLLOWS:

COMMENCING AT THE NORTHEAST CORNER OF THE WEST 80 FEET OF LOT 18, BLOCK 1, WHITES ADDITION, AN OFFICIAL PLAT; THENCE NORTH 89°22'09" WEST ALONG THE SOUTH RIGHT-OF-WAY LINE OF CROCKER STREET, 146.01 FEET TO THE NORTHEAST CORNER OF SAID LOT 2 AND ALSO THE WEST RIGHT-OF-WAY LINE OF 12TH STREET; THENCE SOUTH 00°20'33" EAST ALONG SAID WEST RIGHT-OF-WAY LINE, 172.27 FEET TO THE SOUTH CORNER OF SAID LOT 1, THENCE NORTH 42°34'53" WEST ALONG THE



SOUTHWEST LINE OF SAID LOT 1 AND ALSO THE NORTHEAST RIGHT-OF-WAY LINE OF KEOSAUQUA WAY, 34.20 FEET AND TO THE POINT OF BEGINNING; THENCE SOUTH 47°25'07" WEST, 5.00 FEET; THENCE NORTH 42°34'53" WEST, 69.13 FEET; THENCE NORTH 47°25'07" EAST, 5.00 FEET TO SAID NORTHEAST RIGHT-OF-WAY LINE; THENCE SOUTH 42°34'53" EAST ALONG SAID NORTHEAST RIGHT-OF-WAY LINE, 69.13 FEET TO THE POINT OF BEGINNING AND CONTAINING 346 S.F.

#### AND

A PART OF KEOSAUQUA WAY RIGHT-OF-WAY LYING SOUTH AND ADJACENT TO THE SOUTHWESTERLY LINE OF LOTS 1 AND 2, FERRINGTON PLACE, AN OFFICIAL PLAT NOW INCLUDED IN AND FORMING A PART OF THE CITY OF DES MOINES, POLK COUNTY, IOWA AND BEING MORE PARTICULARLY DESCRIBED AS FOLLOWS:

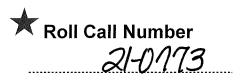
COMMENCING AT THE NORTHEAST CORNER OF THE WEST 80 FEET OF LOT 18, BLOCK 1, WHITES ADDITION, AN OFFICIAL PLAT; THENCE NORTH 89°22'09" WEST ALONG THE SOUTH RIGHT-OF-WAY LINE OF CROCKER STREET, 146.01 FEET TO THE NORTHEAST CORNER OF SAID LOT 2 AND ALSO THE WEST RIGHT-OF-WAY LINE OF 12TH STREET; THENCE SOUTH 00°20'33" EAST ALONG SAID WEST RIGHT-OF-WAY LINE, 172.27 FEET TO THE SOUTH CORNER OF SAID LOT 1 AND TO THE POINT OF BEGINNING; THENCE SOUTH 47°25'07" WEST, 3.00 FEET; THENCE NORTH 42°34'53" WEST, 126.54 FEET; THENCE NORTH 47°25'07" EAST, 3.00 FEET TO THE SOUTHWEST LINE OF SAID LOT 2 AND ALSO THE NORTHEAST RIGHT-OF-WAY LINE OF KEOSAUQUA WAY; THENCE SOUTH 42°34'53" EAST ALONG SAID NORTHEAST RIGHT-OF-WAY LINE, 126.54 FEET TO THE POINT OF BEGINNING AND CONTAINING 380 S.F.

#### AND

A PART OF 12TH STREET RIGHT-OF-WAY LYING EAST AND ADJACENT TO THE EAST LINE OF LOTS 1 AND 2, FERRINGTON PLACE, AN OFFICIAL PLAT NOW INCLUDED IN AND FORMING A PART OF THE CITY OF DES MOINES, POLK COUNTY, IOWA AND BEING MORE PARTICULARLY DESCRIBED AS FOLLOWS:

COMMENCING AT THE NORTHEAST CORNER OF THE WEST 80 FEET OF LOT 18, BLOCK 1, WHITES ADDITION, AN OFFICIAL PLAT; THENCE NORTH 89°22'09" WEST ALONG THE SOUTH RIGHT-OF-WAY LINE OF CROCKER STREET, 146.01 FEET TO THE NORTHEAST CORNER OF SAID LOT 2 AND TO THE POINT OF BEGINNING; THENCE SOUTH 89°22'09" EAST, 1.00 FOOT; THENCE SOUTH 00°20'33" EAST, 172.25 FEET; THENCE NORTH 89°39'27" EAST, 1.00 FOOT TO THE SOUTH CORNER OF SAID LOT 1 AND THE WEST RIGHT-OF-WAY LINE OF 12TH STREET; THENCE NORTH 00°20'33" WEST ALONG SAID WEST RIGHT-OF-WAY LINE, 172.27 FEET TO THE POINT OF BEGINNING AND CONTAINING 172 S.F.

PROPERTY SUBJECT TO ANY AND ALL EASEMENTS OF RECORD.



2. The City Council of the City of Des Moines, Iowa, further proposes to convey a Permanent Easement for Building Encroachment and a Permanent Easement for Building Encroachment – Door Swing, as legally described and to the grantees and for the consideration identified below:

Grantee: Aust Real Estate, LLC Consideration: \$11,280.00 Legal Description:

### **Building Encroachment**

EASEMENT DESCRIPTION (A)

A PART OF VACATED KEOSAUQUA WAY RIGHT-OF-WAY LYING SOUTH AND ADJACENT TO THE SOUTHWESTERLY LINE OF LOTS 1 AND 2, FERRINGTON PLACE, AN OFFICIAL PLAT NOW INCLUDED IN AND FORMING A PART OF THE CITY OF DES MOINES, POLK COUNTY, IOWA AND BEING MORE PARTICULARLY DESCRIBED AS FOLLOWS:

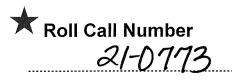
COMMENCING AT THE NORTHEAST CORNER OF THE WEST 80 FEET OF LOT 18, BLOCK 1, WHITES ADDITION, AN OFFICIAL PLAT; THENCE NORTH 89°22'09" WEST ALONG THE SOUTH RIGHT-OF-WAY LINE OF CROCKER STREET, 146.01 FEET TO THE NORTHEAST CORNER OF SAID LOT 2 AND ALSO THE WEST RIGHT-OF-WAY LINE OF 12TH STREET; THENCE SOUTH 00°20'33" EAST ALONG SAID WEST RIGHT-OF-WAY LINE, 172.27 FEET TO THE SOUTH CORNER OF SAID LOT 1 AND TO THE POINT OF BEGINNING; THENCE SOUTH 47°25'07" WEST, 3.00 FEET; THENCE NORTH 42°34'53" WEST, 126.54 FEET; THENCE NORTH 47°25'07" EAST, 3.00 FEET TO THE SOUTHWEST LINE OF SAID LOT 2 AND ALSO THE NORTHEAST RIGHT-OF-WAY LINE OF KEOSAUQUA WAY; THENCE SOUTH 42°34'53" EAST ALONG SAID NORTHEAST RIGHT-OF-WAY LINE, 126.54 FEET TO THE POINT OF BEGINNING AND CONTAINING 380 S.F.

AND

EASEMENT DESCRIPTION (B)

A PART OF VACATED 12TH STREET RIGHT-OF-WAY LYING EAST AND ADJACENT TO THE EAST LINE OF LOTS 1 AND 2, FERRINGTON PLACE, AN OFFICIAL PLAT NOW INCLUDED IN AND FORMING A PART OF THE CITY OF DES MOINES, POLK COUNTY, IOWA AND BEING MORE PARTICULARLY DESCRIBED AS FOLLOWS:

COMMENCING AT THE NORTHEAST CORNER OF THE WEST 80 FEET OF LOT 18, BLOCK 1, WHITES ADDITION, AN OFFICIAL PLAT; THENCE NORTH 89°22'09" WEST ALONG THE SOUTH RIGHT-OF-WAY LINE OF CROCKER STREET, 146.01 FEET TO THE NORTHEAST CORNER OF SAID LOT 2 AND TO THE POINT OF BEGINNING; THENCE SOUTH 89°22'09" EAST,



1.00 FOOT; THENCE SOUTH 00°20'33" EAST, 172.25 FEET; THENCE NORTH 89°39'27" EAST, 1.00 FOOT TO THE SOUTH CORNER OF SAID LOT 1 AND THE WEST RIGHT-OF-WAY LINE OF 12TH STREET; THENCE NORTH 00°20'33" WEST ALONG SAID WEST RIGHT-OF-WAY LINE, 172.27 FEET TO THE POINT OF BEGINNING AND CONTAINING 172 S.F.

PROPERTY SUBJECT TO ANY AND ALL EASEMENTS OF RECORD.

## **Building Encroachment – Door Swing**

EASEMENT DESCRIPTION (A)

A PART OF VACATED CROCKER STREET RIGHT-OF-WAY LYING NORTH AND ADJACENT TO THE NORTH LINE OF LOT 3, FERRINGTON PLACE, AN OFFICIAL PLAT NOW INCLUDED IN AND FORMING A PART OF THE CITY OF DES MOINES, POLK COUNTY, IOWA AND BEING MORE PARTICULARLY DESCRIBED AS FOLLOWS:

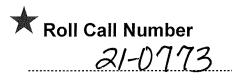
COMMENCING AT THE NORTHEAST CORNER OF THE WEST 80 FEET OF LOT 18, BLOCK 1, WHITES ADDITION, AN OFFICIAL PLAT; THENCE NORTH 89°22'09" WEST ALONG THE SOUTH RIGHT-OF-WAY LINE OF CROCKER STREET, 234.42 FEET AND TO THE POINT OF BEGINNING; THENCE CONTINUING NORTH 89°22'09" WEST ALONG SAID SOUTH RIGHT-OF-WAY LINE, 30.00 FEET; THENCE NORTH 00°37'51" EAST, 6.00 FEET; THENCE SOUTH 89°22'09" EAST, 30.00 FEET; THENCE SOUTH 00°37'51" WEST, 6.00 FEET TO THE POINT OF BEGINNING AND CONTAINING 180 S.F.

AND

EASEMENT DESCRIPTION (B)

A PART OF VACATED CROCKER STREET RIGHT-OF-WAY LYING NORTH AND ADJACENT TO THE NORTH LINE OF LOT 2, FERRINGTON PLACE, AN OFFICIAL PLAT NOW INCLUDED IN AND FORMING A PART OF THE CITY OF DES MOINES, POLK COUNTY, IOWA AND BEING MORE PARTICULARLY DESCRIBED AS FOLLOWS:

COMMENCING AT THE NORTHEAST CORNER OF THE WEST 80 FEET OF LOT 18, BLOCK 1, WHITES ADDITION, AN OFFICIAL PLAT; THENCE NORTH 89°22'09" WEST ALONG THE SOUTH RIGHT-OF-WAY LINE OF CROCKER STREET, 160.38 FEET AND TO THE POINT OF BEGINNING; THENCE CONTINUING NORTH 89°22'09" WEST ALONG SAID SOUTH RIGHT-OF-WAY LINE, 5.00 FEET; THENCE NORTH 00°37'51" EAST, 5.00 FEET; THENCE SOUTH 89°22'09" EAST, 5.00 FEET; THENCE SOUTH 00°37'51" WEST, 5.00 FEET TO THE POINT OF BEGINNING AND CONTAINING 25 S.F.



EASEMENT DESCRIPTION (C)

A PART OF VACATED 12TH STREET RIGHT-OF-WAY LYING EAST AND ADJACENT TO THE EAST LINE OF LOT 2, FERRINGTON PLACE, AN OFFICIAL PLAT NOW INCLUDED IN AND FORMING A PART OF THE CITY OF DES MOINES, POLK COUNTY, IOWA AND BEING MORE PARTICULARLY DESCRIBED AS FOLLOWS:

COMMENCING AT THE NORTHEAST CORNER OF THE WEST 80 FEET OF LOT 18, BLOCK 1, WHITES ADDITION, AN OFFICIAL PLAT; THENCE NORTH 89°22'09" WEST ALONG THE SOUTH RIGHT-OF-WAY LINE OF CROCKER STREET, 146.01 FEET TO THE NORTHEAST CORNER OF SAID LOT 2 AND ALSO THE WEST RIGHT-OF-WAY LINE OF 12TH STREET; THENCE SOUTH 00°20'33" EAST ALONG SAID WEST RIGHT-OF-WAY LINE, 86.72 FEET AND TO THE POINT OF BEGINNING; THENCE NORTH 89°39'27" EAST, 5.00 FEET; THENCE SOUTH 00°20'33" EAST, 5.00 FEET; THENCE SOUTH 89°39'27" WEST, 5.00 FEET; THENCE SOUTH 00°20'33" WEST ALONG SAID WEST RIGHT-OF-WAY LINE, 5.00 FEET TO THE POINT OF BEGINNING AND CONTAINING 25 S.F.

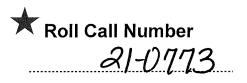
AND

EASEMENT DESCRIPTION (D)

A PART OF VACATED KEOSAUQUA WAY RIGHT-OF-WAY LYING SOUTH AND ADJACENT TO THE SOUTHWESTERLY LINE OF LOTS 1 AND 2, FERRINGTON PLACE, AN OFFICIAL PLAT NOW INCLUDED IN AND FORMING A PART OF THE CITY OF DES MOINES, POLK COUNTY, IOWA AND BEING MORE PARTICULARLY DESCRIBED AS FOLLOWS:

COMMENCING AT THE NORTHEAST CORNER OF THE WEST 80 FEET OF LOT 18, BLOCK 1, WHITES ADDITION, AN OFFICIAL PLAT; THENCE NORTH 89°22'09" WEST ALONG THE SOUTH RIGHT-OF-WAY LINE OF CROCKER STREET, 146.01 FEET TO THE NORTHEAST CORNER OF SAID LOT 2 AND ALSO THE WEST RIGHT-OF-WAY LINE OF 12TH STREET; THENCE SOUTH 00°20'33" EAST ALONG SAID WEST RIGHT-OF-WAY LINE, 172.27 FEET TO THE SOUTH CORNER OF SAID LOT 1, THENCE NORTH 42°34'53" WEST ALONG THE SOUTHWEST LINE OF SAID LOT 1 AND ALSO THE NORTHEAST RIGHT-OF-WAY LINE OF KEOSAUQUA WAY, 34.20 FEET AND TO THE POINT OF BEGINNING; THENCE SOUTH 47°25'07" WEST, 5.00 FEET; THENCE NORTH 42°34'53" WEST, 69.13 FEET; THENCE NORTH 42°34'53" EAST ALONG SAID NORTHEAST RIGHT-OF-WAY LINE; THENCE SOUTH 42°34'53" EAST ALONG SAID NORTHEAST RIGHT-OF-WAY LINE; THENCE SOUTH 42°34'53" EAST ALONG SAID NORTHEAST RIGHT-OF-WAY LINE; THENCE SOUTH 42°34'53" EAST ALONG SAID NORTHEAST RIGHT-OF-WAY LINE, 69.13 FEET TO THE POINT OF BEGINNING AND CONTAINING 346 S.F.

PROPERTY SUBJECT TO ANY AND ALL EASEMENTS OF RECORD.



Agenda Item Number

**Date** May 24, 2021

3. That the meeting of the City Council at which the adoption of said ordinance and the sale and conveyance of such easements is to be considered shall be on June 14, 2021, at 5:00 p.m. in the City Council Chamber, City Hall, 400 Robert D. Ray Drive, Des Moines, Iowa. At that time the City Council will consider the above-described proposal and any other(s) submitted prior to or during the public hearing.

Please check the posted agenda in advance of the June 14, 2021 meeting for any update on the manner in which the public hearing will be conducted to comply with COVID-19 social distancing and safety guidelines.

- 4. That the City Clerk is hereby authorized and directed to publish notice of said proposal in the form hereto attached all in accordance with §362.3 of the Iowa Code.
- 5. Non-project related land sale proceeds are used to support general operating budget expenses: Org EG064090.

Moved by \_\_\_\_\_ to adopt.

APPROVED AS TO FORM:

/s/ Lisa A. Wieland

Lisa A. Wieland, Assistant City Attorney

PN

/				
COUNCIL ACTION	YEAS	NAYS	PASS	ABSENT
COWNIE	~			
BOESEN	$\boldsymbol{\nu}$			
GATTO	~			
GRAY	V			
MANDELBAUM	レ			
VOSS	~			
WESTERGAARD	V			
TOTAL	1			
Marion Carrier	1. Mar	fow.	· AI	Mayor
1-101. 900Ms	2/Ber	<u>t ow</u>	M	May

#### CERTIFICATE

I, P. Kay Cmelik, City Clerk of said City hereby certify that at a meeting of the City Council of said City of Des Moines, held on the above date, among other proceedings the above was adopted.

IN WITNESS WHEREOF, I have hereunto set my hand and affixed my seal the day and year first above written.

milik City Clerk