

Agenda	Item Numbe	r

Date December 4, 2023

RESOLUTION SETTING HEARING ON REQUEST FROM THIRTEEN FIFTY, LLC (OWNER), REPRESENTED BY JAKE SPARKS (OFFICER), TO AMEND PLANDSM TO REVISE THE FUTURE LAND USE DESIGNATION AND TO REZONE THE PROPERTY LOCATED AT 1350 EAST WASHINGTON AVENUE

WHEREAS, the City Plan and Zoning Commission has advised that at a public hearing held on November 16, 2023, its members voted 10-0 in support of a motion finding the requested rezoning for Property located at 1350 East Washington Avenue is not in conformance with the existing PlanDSM future land use designation of Low-Medium Density Residential; and

WHEREAS, the City Plan and Zoning Commission has advised that at a public hearing held on November 16, 2023, its members voted 10-0 in support of a motion to recommend APPROVAL of a request from Thirteen Fifty, LLC (owner), represented by Jake Sparks (officer), to amend the PlanDSM: Creating Our Tomorrow future land use designation for Property located at 1350 East Washington Avenue from Low-Medium Density Residential to Neighborhood Mixed Use; and to rezone the Property from "NX2" Neighborhood Mix District to "MX1" Mixed Use District to allow renovation and reuse of the existing building for a mix of uses, such as office space, a studio, a café, and an urban garden, and determined the requested rezoning is in conformance with the PlanDSM Creating Our Tomorrow Comprehensive Plan:

WHEREAS, the Property is legally described as follows:

LOT 232 (EXCEPT THE EAST 7 FEET AND SOUTH 13 FEET) IN UNION ADDITION, AN OFFICIAL PLAT, NOW INCLUDED IN AND FORMING A PART OF THE CITY OF DES MOINES, POLK COUNTY, IOWA.

NOW, THEREFORE, BE IT RESOLVED, by the City Council of the City of Des Moines, Iowa, as follows:

- 1. That the attached communication from the Plan and Zoning Commission is hereby received and filed.
- 2. That the meeting of the City Council at which the proposed amendment to the comprehensive plan future land use designation is to be considered, and at which time the City Council will hear both those who oppose and those who favor the proposal, shall be held at 5:00 p.m. on December 18, 2023 in the Council Chambers, City Hall, 400 Robert D. Ray, Drive, Des Moines.
- 3. That the City Clerk is hereby authorized and directed to cause notice of said proposal in the accompanying form to be given by publication once, not less than seven (7) days and not more than twenty (20) days before the date of hearing, all as specified in Section 362.3 and Section

Roll Call Number		Agenda Item Number
Date December 4, 2023 414.4 of the Iowa Code.		
MOVED BY	_ TO ADOPT. SECOND BY	
FORM APPROVED: /s/ Chas M. Cahill		

COUNCIL ACTION	YEAS	NAYS	PASS	ABSENT
COWNIE				
BOESEN				
COLEMAN				
GATTO				
MANDELBAUM				
VOSS				
WESTERGAARD				
TOTAL				
OTION CARRIED			API	ROVED

Chas M. Cahill

Assistant City Attorney


CERTIFICATE

(ZONG-2023-000064)(COMP-2023-000039)

I, LAURA BAUMGARTNER, City Clerk of said City hereby certify that at a meeting of the City Council of said City of Des Moines, held on the above date, among other proceedings the above was adopted.

IN WITNESS WHEREOF, I have hereunto set my hand and affixed my seal the day and year first above written.

City	Clerk
	City



November 28, 2023

Communication from the City Plan and Zoning Commission advising that at their November 16, 2023 meeting, the following action was taken regarding a request from Thirteen Fifty, LLC (owner), represented by Jake Sparks (officer) to rezone the property located at 1350 East Washington Avenue from "NX2" Neighborhood Mix District to "MX1" Mixed Use District, to allow renovation and reuse of the existing building for a mix of uses, such as office space, a studio, a café, and an urban garden/farm.

COMMISSION RECOMMENDATION:

After public hearing, the members voted 10-0 as follows.

Commission Action:	Yes	Nays	Pass	Abstain	Absent
Francis Boggus	Χ				
Leah Rudolphi					X
Abby Chungath	Χ				
Kayla Berkson	Χ				
Chris Draper	Χ				
Todd Garner	Χ				
Johnny Alcivar	X				
Justyn Lewis					X
Carolyn Jenison					X
William Page	X				
Andrew Lorentzen	X				
Emily Webb					X
Katie Gillette	X				
Rick Trower	Χ				

APPROVAL of Part A) The requested rezoning to "MX1" District be found not in conformance with the PlanDSM Creating Our Tomorrow Comprehensive Plan, which designates this property as Low-Medium Density Residential.

Part B) Approval of the request to amend the PlanDSM Creating Our Tomorrow Comprehensive Plan to revise the future land use classification for the property from Low-Medium Density Residential to Neighborhood Mixed Use.

Part C) Approval of the request to rezone the property from "NX2" Neighborhood Mix District to "MX1" Mixed Use District.

STAFF RECOMMENDATION TO THE P&Z COMMISSION

Part A) Staff recommends that the requested rezoning to "MX1" District be found not in conformance with the PlanDSM Creating Our Tomorrow Comprehensive Plan, which designates this property as Low-Medium Density Residential.

Part B) Staff recommends approval of the request to amend the PlanDSM Creating Our Tomorrow Comprehensive Plan to revise the future land use classification for the property from Low-Medium Density Residential to Neighborhood Mixed Use.

Part C) Staff recommends approval of the request to rezone the property from "NX2" Neighborhood Mix District to "MX1" Mixed Use District.

STAFF REPORT TO THE PLANNING COMMISSION

I. GENERAL INFORMATION

1. Purpose of Request: The rezoning to "MX1" Mixed Use District would allow the applicant to repurpose the property for a mix of uses. A preliminary site sketch submitted with the rezoning application indicates reuse of the former Whittier Elementary School building for two office spaces, a workshop and studio spaces. Additionally, a café and retail space with an outdoor gathering space, and an urban farm/garden with a community kitchen is proposed.

Any future construction or redevelopment of the subject properties must comply with all applicable site plan and design regulations contained in the Planning and Design Ordinance (Chapter 135 of City Code).

- 2. Size of Site: 29,686 square feet (0.68 acre).
- 3. Existing Zoning (site): "NX2" Neighborhood Mix District.
- **4. Existing Land Use (site):** The subject parcel is the site of a former school building that is in disrepair. The 2-story building is approximately 6,708 square feet in area. There is undeveloped land to the north of the building.

5. Adjacent Land Use and Zoning:

North – "NX1": Uses are one-household residential.

South - "RX1"; Uses are multiple-household residential.

East – "NX1": Uses are one-household residential.

West – "N5"; Uses are one-household residential.

6. General Neighborhood/Area Land Uses: The subject property is located to the west of the East 14th Street corridor at the intersection of East Washington Avenue. There is a mix of smaller scale commercial and residential uses of varying densities along East 14th Street to the south of the subject parcel. The remaining areas in the vicinity are primarily residential in character.

7. Applicable Recognized Neighborhood(s): The subject property is located in the Union Park Neighborhood Association and within 250 feet of the Capitol Park and Martin Luther King Jr. Park Neighborhood Associations. All neighborhood associations were notified of the public hearing by emailing of the Preliminary Agenda on October 27, 2023, and of the Final Agenda on November 9, 2023. Additionally, separate notifications of the hearing for this specific item were mailed on October 27, 2023 (20 days prior to the public hearing) and November 6, 2023 (10 days prior to the public hearing) to the Neighborhood Association and to the primary titleholder on file with the Polk County Assessor for each property within 250 feet of the site. All notices are mailed to the primary contact(s) designated by the recognized neighborhood association to the City of Des Moines Neighborhood Development Division on the date of the mailing. The Union Park Neighborhood mailings were sent to Jack Daugherty, P.O. Box 16113, Des Moines, Iowa 50316. The Capitol Park Neighborhood mailings were sent to Dena Bennet, 1371 E. 9th Street, Des Moines, Iowa 50316. The Martin Luther King Jr. Park Neighborhood mailings were sent to Charice Williams, 1434 East 18th Street, Des Moines, Iowa 50316.

The applicant can provide a summary of the neighborhood meeting at the public hearing.

- **8. Relevant Zoning History:** On May 7, 2019, the City Council adopted Ordinance 14,662 to rezone the property from the "R1-60" One-Family Low-Density Residential District to Limited "R-3" Multiple-Family Residential District classification, subject to following zoning conditions:
 - (1) The total number of residential units developed on the Property shall not exceed 8 units;
 - (2) Any conversion of the existing building for multiple-family use is subject to review and approval of a Site Plan by the Plan and Zoning Commission under design guidelines for multiple-family dwellings;
 - (3) Any conversion of the building to residential use shall comply with all applicable Building Codes, with all necessary permits, and with Certificate of Occupancy issued by the Permit and Development Center.

On December 16, 2019, the property was rezoned to "NX2" Neighborhood Mix District as part of the citywide rezoning.

- 9. PlanDSM: Creating Our Tomorrow Plan Land Use Plan Designation: Low-Medium Density Residential.
- 10. Applicable Regulations: Taking into consideration the criteria set forth in Chapter 18B of the Iowa Code, the Commission reviews all proposals to amend zoning boundaries or regulations within the City of Des Moines. Such amendments must be in conformance with the comprehensive plan for the City and designed to meet the criteria in 414.3 of the Iowa Code. The Commission may make recommendations to the City Council on conditions to be made in addition to the existing regulations so long as the subject property owner agrees to them in writing. The recommendation of the Commission will be forwarded to the City Council.

II. ADDITIONAL APPLICABLE INFORMATION

1. PlanDSM: Creating Our Tomorrow: The applicant is requesting that the future land use designation of the property be amended from "Low-Medium Density Residential" to "Neighborhood Mixed Use". Plan DSM describes these designations as follows:

<u>Low-Medium Density Residential:</u> Areas developed with a mix of single family, duplex and small multi-family units up to 12 units per net acre.

<u>Neighborhood Mixed Use:</u> Small-scale mixed-use development typically located at the intersections of collector and/or arterial streets and along transportation corridors. Non-residential development is designed to serve the immediate neighborhood and include small retail, offices, restaurants, and service-oriented development. Low-medium density residential may be included in mixed use development.

The subject property is currently zoned "NX2" Neighborhood Mix District. The Zoning Ordinance describes the "NX2" district as, "intended for a mix of single-household houses with appropriately scaled and detailed multiple-household building types in the same neighborhood."

The applicant is proposing to rezone the property to the "MX1" Mixed Use District. The Zoning Ordinance describes this district as, "intended for the mixed-use, neighborhood-scale nodes and corridors within the city, where daily uses are accessible by walking from surrounding neighborhoods."

The subject property is located along a busy mixed-use corridor and within a larger walkable neighborhood that is approximately 0.3 miles from a Neighborhood Node centered at the intersection of East 14th Street and East University Avenue. The site is also located along a DART transit route and bus stop. The street network and proximity to transit provides easy access to the proposed uses from the immediate neighborhood, as well as from surrounding areas. The proposed rezoning is compatible with the character of the East 14th Street corridor and adjoining mix of residential and other lower intensity uses. Staff believes that the rezoning is supported by Goal #1 Land Use, Objective 3, within PlanDSM Creating Our Tomorrow Plan. which states, "Ensure new zoning and land use regulations promote development and redevelopment that is compatible with the neighborhood character and reduces negative impacts between incompatible uses", It is also supported by Goal #2 Land Use, Objective 8, which states, "Encourage continued redevelopment and enhancement of regional nodes emphasizing a mix of uses, ease of access by transit, enhanced walkability, and high density residential", and Goal #4 Land Use, Objective #23 which states, "Create opportunities for a mixture of land uses within neighborhoods including mixed use centers, diverse housing products, recreational opportunities, public spaces, and schools."

2. Building Code: Building and site work must comply with accessibility requirements of the ANSI A117.1 standard for accessibility, International Building Code and International Existing Building Code. These codes require accessible parking where parking is

provided, an accessible route from accessible parking to an accessible entrance, accessible means of egress, and accessible routes throughout the building.

- 3. Planning and Design Ordinance: Any development must comply with all applicable site plan and design regulations of the Planning and Design Ordinance. Should the rezoning be approved, the applicant would be required to prepare a Site Plan and building elevations for review and approval before the property can be occupied by the proposed use. This Site Plan will ensure that all requirements, including those pertaining to off-street parking, landscaping, screening, and stormwater management, are satisfied.
- **4. Additional Information:** Any raised planters within the urban garden with hard surface below (compacted gravel, paving, etc.), would be treated as impervious surfaces and would be subject to the stormwater management requirements within the Code.

SUMMARY OF DISCUSSION

Abby Chungath asked if any member of the public or commission desired to speak on the item. No one requested to speak.

COMMISSION ACTION:

Kayla Berkson made a motion for:

Part A) The requested rezoning to "MX1" District be found not in conformance with the PlanDSM Creating Our Tomorrow Comprehensive Plan, which designates this property as Low-Medium Density Residential.

Part B) Approval of the request to amend the PlanDSM Creating Our Tomorrow Comprehensive Plan to revise the future land use classification for the property from Low-Medium Density Residential to Neighborhood Mixed Use.

Part C) Approval of the request to rezone the property from "NX2" Neighborhood Mix District to "MX1" Mixed Use District.

THE VOTE: 10-0

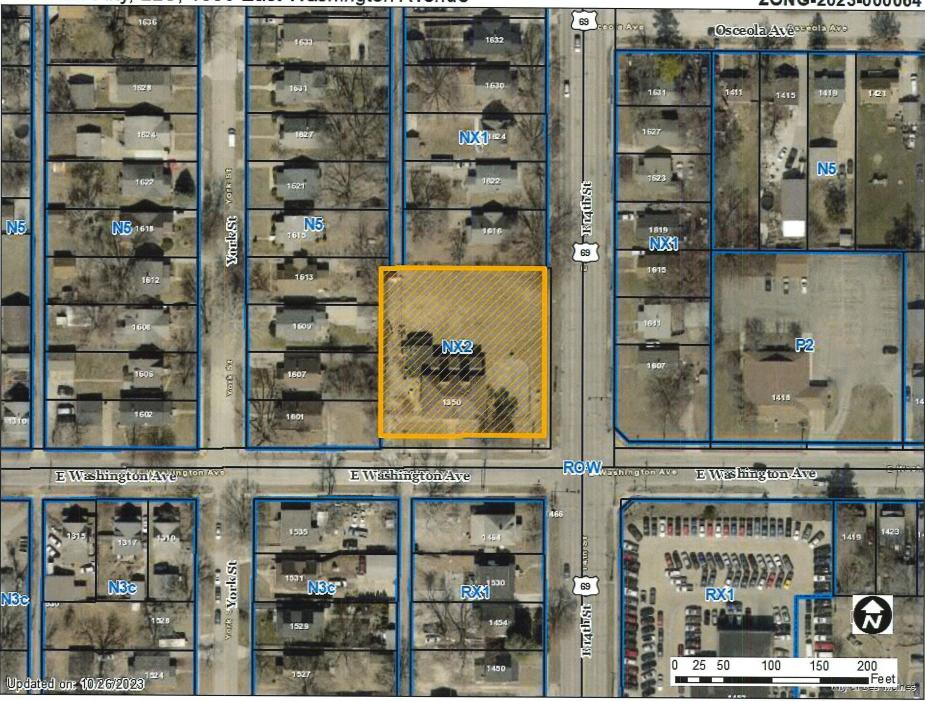
Respectfully submitted,


Jula Com


Jason Van Essen, AICP


Planning & Urban Design Administrator


JMV:tjh









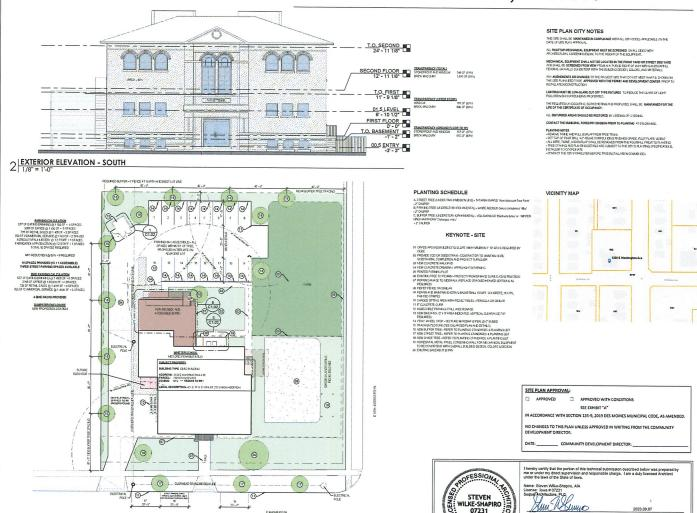


WHITTIER

1350 E WASHINGTON AVE DES MOINES, IA 50316

AWO!

SITE PLAN SUBMITTAL C1.00, C1.01, C1.02



1 SITE PLAN

PROPERTY USE/TYPE

ZONING APPLICABILITY

CUPRENT HULDING VALUE PROPOSED WORK VALUE	\$4,000 \$700,000	PASTESSOR POPEATER THAN 50%
AREA CALCULATION		
CUFRENT BUILDING AREA	8,570 SF	OF FOR Younger

19 SPACES • 1 ACCESSELE

COMPLIANCE EVALUATION		
CRITERIA	CONDITION	COMPLIANCERECUEST
ZONING DISTRICT	NQ	REQUEST TO REZONE AS MAI
SITE PLAN REQUIRED	YES	#THIS DOCUMENT
BULDING TYPE	CMC BUILDING	FALLOWED BLIAM
BLE K RECLESEMENTS		
1, MALTIPLE PRINCIPAL BUILDINGS PERMITTED	NA	FORFORIS DISTRIC
2. MEMUM PRIMARY FROM TAGE (NOT REQ.)	NA	POCHEORUS, D. ISTRIO
J. PRIMARY FROMTAGE SETBACK CO FT)	25.6	POCINFORUS, DISTRICT
A NONEPRIMARY FROM FIGE SETBLOS (1) FT)	NA	IND NENEPRIMARY FRONTACE
5, MININTERIOR SIDE SETBACK (15 FT)	40 - 60	FOONFORKS, EVETING
C. MANAGER SETBACK 20FT (SPT (C) ALLEY)	D8 - 0*	ACCINECAND, EVETING
T. MAY IMPERIADUS AREA TON + 15% SEMI	(37%	FCONFORMS, SEE CALCIVELOW
B. PATA BIOLOCATION (FEAR, LTD. BIT. SIDE YARD)	REAR	ACCAPORAGE BYETTED
D. DRIMEWAY ACCESS (ALLEY, I CHAPPILLARY ST)	PRIMARY FACADE	J'TYPE 1 APPROVAL REQUESTES
10. MULTUERALL HEIGHT - 1 STORY	2 STORIES	FOR FORMS, EXISTING
11, MAX OVERVILL HEIGHT - 3 STORES	2 STORIES	FOOLEGIBLE, DISTRIC
12. ORGULID FLOOR HEIGHT (NY MIN, 24 MAX)	11'-9"	FOOLEGING, EXCENS
D. LEPER STORY HEIGHT & MELL IN MOO	12'-0"	PCONFORMS DISTRICT
14, LISE ALL STORIES (PUBLIC, CMC, ASSEMBLY)		//CCNFORMS
15. RECLIPED COCLPIED SPACE (FIRST 30)	COMMERCIAL	#CCNECRAS
10. PARI INCLICADONO WITHON BUILDING	NA	JUNCT APPLICABLE
17, TRANSPARENCY PER STORY (12% MBA)	17-19%	ACCINECATE DIETNO
18. ENTRAICE LOCATION AND NUMBER	CIE(II)	(CCAFORLE DITTELL)
19. PERMITTED ROOF TYPE	PITCHED	ACCOMPARAGE, EMETING
IMPERMOUS CALCULATION		
LOT AREA	259195	
E-GSTNO-BUILDING AREA	4.510 SF (15Yu	
E-DETING PAVING (ILPERVIOLE)	5,235.0E (1810)	
TOTAL EMETING IMPERVIOUS	9.745 SE PONI	
	transfer family	

19,026 SF (77%) 7.300 SF (25%) 17,045 SF (56%) PROFOSED PERVIOUS AREA 12,525 SF (421)

TYPE 1 ADMINISTRATIVE APPROVAL REQUESTS BEZONNO, - DUE TO CHANGE BLOCOLPANCY USE, AN APPROVAL TO REZOLE FROMING TO MICH WIGOCLPANCY TIPES, WITHOUT HE RESIDENT THE

CINET TREES - DUE TO THE LACK OF STREET TREES ALD IN DONASTATE HAY OF OT JUDICIDITIONS, ATTPE T DESIGN ALTERNATIVE OF REQUESTED TO JUST PLANT STREET TREES ON THE DISTENSIBLE OF THE LOT ACHORAGE.

SEQUEL ARCHITECTURE 3134 Cottage Grove, Des Moines, IA 50311 in el@evequaterthillecture.com 515,710,3484



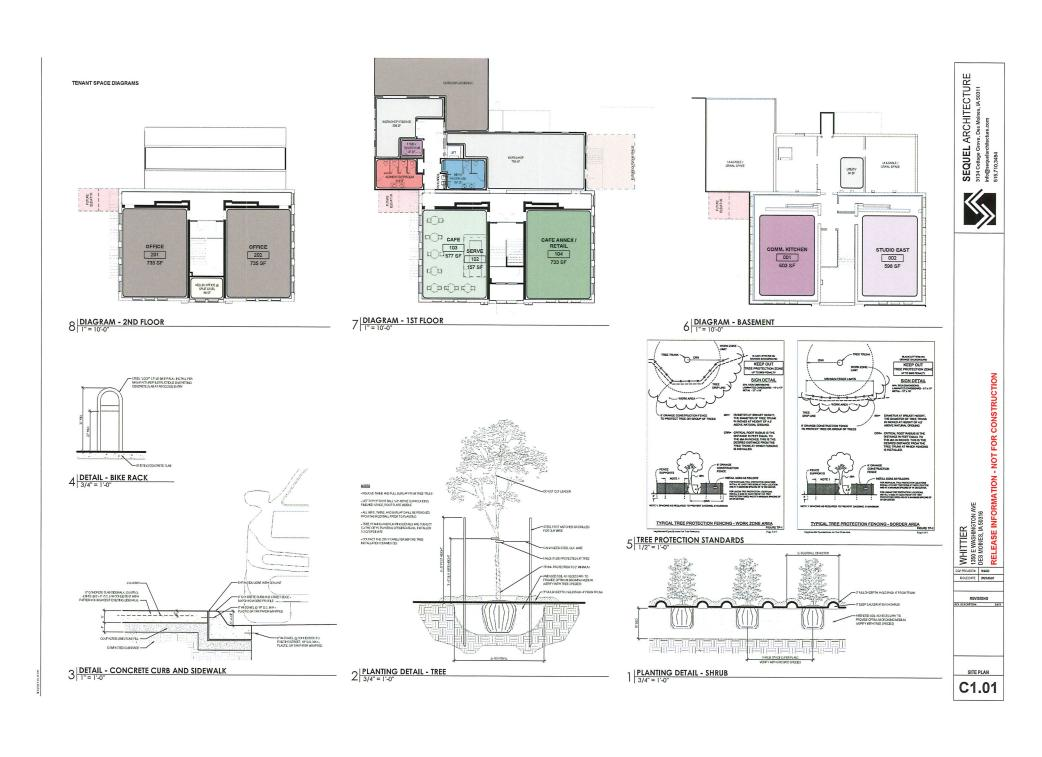
RELEASE INFORMATION - NOT FOR CONSTRUCTION WHITTIER 1350 E WASHINGTON AVE DES MOINES, IA 50316

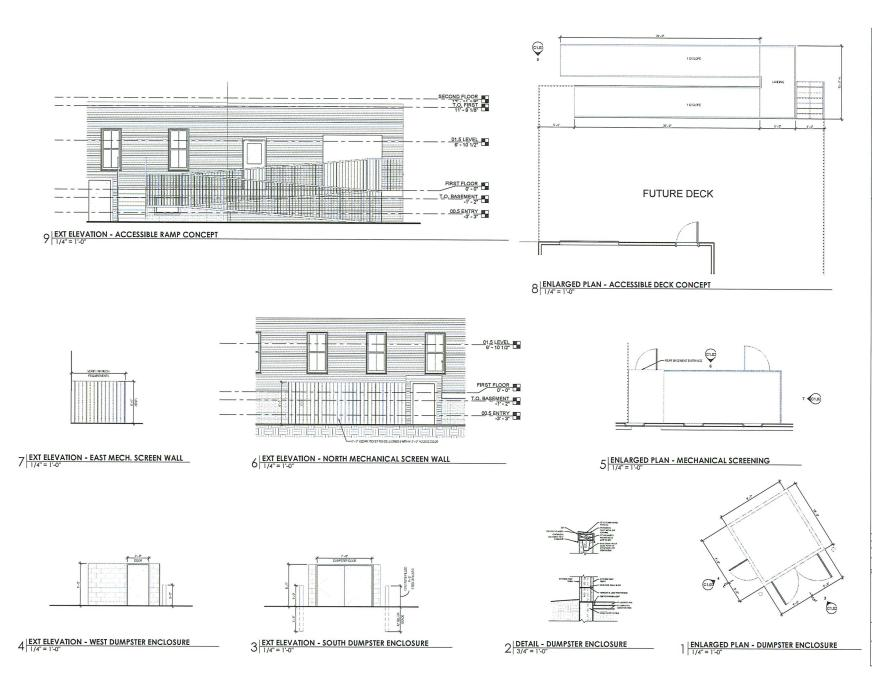
REVISIONS

SQA PROJECT# WSGD

SITE PLAN

C1.00





SEQUEL ARCHITECTURE
3134 Cottage Grow, Des Moines, IA 50311
info@sequelarchitecture.com
515.710.3464

MATION - NOT FOR CONSTRUCTION

WHITTIER
1350 EWASHINGTON AVE
DES MOINES, IA 50316
MET FAST INFORMATION - NOT

SOA PROJECTS WEDD

EDUE DATE 2022.09.87

REVISIONS

REV BECCEPTION

SITE PLAN

From:

Kelli Lydon

To: Cc: <u>Chakraborty, Sreyoshi</u> <u>Steve Wilke-Shapiro</u>

Subject: Date:

Re: 1350 E WASHINGTON AVE Rezoning Thursday, November 16, 2023 11:04:43 AM

Attachments:

image001.png

CAUTION: This email originated from outside of the organization. Do not click links or open attachments unless you recognize the sender and know the content is safe.

Oops, sorry about that! Here are my notes:

Greenleaf Board members in attendance:

Kelli Lydon Chelsea Hoye Chelsea Lepley

Neighborhood residents in attendance: Karen Bittner, 1600 block of E. 14th Nancy Gomez, 1600 block of York John and Shannon Owen, 1600 block of York

Future tenant Chad Nelson was also on hand

All comments were very positive. The neighbors are excited about having a gathering place and a space to have yoga, dance, art, and other types of classes. One question from Karen Bittner: have you considered opening access to the alley? Answer: Considered it, but didn't find it necessary and want to keep it simple with one drive in and out. Plus, the garbage enclosure will be located in that corner. Karen was pleased with that answer as the alley runs behind her property.

On Thu, Nov 16, 2023 at 8:53 AM Chakraborty, Sreyoshi < SChakraborty@dmgov.org > wrote:

Kelli,

I don't think I have received a summary of your neighborhood meeting. Can you send that to me to include for our presentation tonight. Thanks,

SREYOSHI CHAKRABORTY, AICP (She/Her) | CITY OF DES MOINES

Senior City Planner | Development Services

Office: 515-283-4749 Cell: 515-975-6820

dsm.city | 602 Robert D. Ray Drive | Des Moines, Iowa 50309

ZONG-2023-000064 Date:	11/10/23
Please mark one of the following:	Staff Use Only
support the request	RECEIVED
I am undecided	COMMUNITY DEVELOPMENT
☐ I oppose the request	NOV 1 3 2023
Titleholder Signature: Dlna Bennett	
Name/Business: Capitol Park Neighborho	od Association
Impacted Address:	·
Comments: we're excited about this pro-	
ZONG-2023-000064 Date:	11/13/23
Please mark one of the following:	Staff Use Only
support the request	RECEIVED COMMUNITY DEVELOPMENT
I am undecided	
I oppose the request	NOV 1 5 2023
Titleholder Signature:	
Name/Business:	
	N
Impacted Address: 1550 12 Maghun 19	
Comments:	

.

Item: 2 ZONG-2023-000064 Date:	11/12/23
Please mark one of the following: support the request am undecided	Staff Use Only RECEIVED COMMUNITY DEVELOPMENT NOV 16 2023
Titleholder Signature:	1107 2 0 2020
Impacted Address: 601 York St, De	5 Moines, IA 503/6
Comments:	e
ZONG-2023-000064 Date: _	.:.'
Item: ZONG-2023-00064 Please mark one of the following: Support the request	Staff Use Only RECEIVED COMMUNITY DEVELOPMENT
Please mark one of the following:	Staff Use Only RECEIVED
Please mark one of the following: Support the request I am undecided	Staff Use Only RECEIVED COMMUNITY DEVELOPMENT
Please mark one of the following: Support the request I am undecided I oppose the request	Staff Use Only RECEIVED COMMUNITY DEVELOPMENT
Please mark one of the following: Support the request I am undecided I oppose the request Titleholder Signature:	Staff Use Only RECEIVED COMMUNITY DEVELOPMENT NOV 16 2023
Please mark one of the following: Support the request I am undecided I oppose the request Titleholder Signature: Name/Business:	Staff Use Only RECEIVED COMMUNITY DEVELOPMENT NOV 16 2023

Thirteen Fifty, LLC, 1350 East Washington Avenue ZONG-2023-000064 1636 69 Osceola Avesses Ave HAWTHORNE J & M INVESTMENTS WETTELAND HESTON 1411 1415 1419 CLINE RANDOLPH BITTNER HETHERSHAW KAY ANDERSON 2 Ength St LYDON LUONG YorkSt MC WILLIAMS DEEGE BREKKE KAY CJT HOMES LLC FLORES KALAR REED INMAN Youth St YOUNG WLTY KAY OWENS BAIRD E Washington Ave E Washington Avenue Ave E Washington Ave WEB III INVESTMENTS LLC DOE BEAR BLEDSOE 69 E14th St Against: 0% For: 6.36% NGUYEN Unsure: 0% No Response: 93.64% MITCHELL DHUGGA 0 25 50 200 100 150 Updated on: 11/16/2023 1224 1527

