| Agenda | Item | Number |
|--------|------|--------|
| | 44 | |

Date November 6, 2023

RESOLUTION HOLDING PUBLIC HEARING REGARDING REQUEST FROM 621-625 OVID, LLC (OWNER), REPRESENTED BY CLARISSA CORTEZ (OFFICER), FOR THE FOLLOWING REGARDING TWO (2) PARCELS LOCATED IN THE VICINTY OF 621 OVID AVENUE, TO AMEND PLANDSM CREATING OUR TOMORROW PLAN TO REVISE THE FUTURE LAND USE CLASSIFICATION FROM LOW DENSITY RESIDENTIAL TO HIGH DENSITY RESIDENTIAL, AND TO REZONE THE PROPERTY FROM "N5" RESIDENTIAL DISTRICT TO LIMITED "NX2" MIXED USE DISTRICT, TO ALLOW A 3RD DWELLING UNIT WITHIN EACH OF TWO (2) EXISTING DUPLEX STRUCTURE

WHEREAS, the City Plan and Zoning Commission has advised that at a public hearing held on October 5, 2023, its members voted 11-0 in support of a motion to recommend APPROVAL of a request from 621-625 Ovid, LLC (owner), represented by Clarissa Cortez (officer), for two (2) parcels located in in the vicinity of 621 Ovid Avenue, for the proposed rezoning from "N5" Neighborhood District to Limited "NX2" Neighborhood Mix District be found not in conformance with the PlanDSM: Creating Our Tomorrow Plan Land Use Plan designation of Low Density Residential; and

WHEREAS, the City Plan and Zoning Commission has advised that at a public hearing held on October 5, 2023, its members voted 11-0 in support of a motion to recommend APPROVAL of a request from 621-625 Ovid, LLC (owner), represented by Clarissa Cortez (officer), to amend the PlanDSM: Creating Our Tomorrow Plan Land Use Plan designation for the subject property from Low Density Residential to High Density Residential; and

WHEREAS, the City Plan and Zoning Commission has further advised that at a public hearing held on October 5, 2023, its members voted 11-0 in support of a motion to recommend APPROVAL of a request from 621-625 Ovid, LLC (owner), represented by Clarissa Cortez (officer), to rezone the Property from "N5" Neighborhood District to Limited "NX2" Neighborhood Mix District, to allow a 3rd dwelling unit within each of two (2) existing duplex structures, subject to the condition that no building shall contain more than three (3) dwelling units; and

WHEREAS, the Property is legally described as follows:

THE EAST 37.5 FEET OF LOT 21, BLOCK 4, OAK PARK, NOW INCLUDED IN AND FORMING A PART OF THE CITY OF DES MOINES, POLK COUNTY, IOWA, AND ALL DRIVEWAY EASEMENT RIGHTS OVER ADJOINING PROPERTY AS SET FORTH IN EASEMENT RECORDED IN BOOK 4433 PAGE 257 OF THE POLK COUNTY, IOWA RECORDS;

AND

| | Roll Ca | all Nu | mber | • | Agenda Item Number |
|---|---|---|----------------------------|-------------------------------------|--|
| Date | Nov | vember | 6, 202 | 3 | |
| OAK P | ARK, A | N OFF | ICIAI | L PLA | THE WEST 121/2 FEET OF LOT 21 IN BLOCK 4 IN FORMING A PART OF LK COUNTY, IOWA. |
| that the rec | uest for | approv | al of | the pro | oll Call No. 23-1429, it was duly resolved by the City Council posed amendment and rezoning be set down for hearing on ty Council Chambers; and |
| | | | | | was published in the Des Moines Register, as provided by law, g on said proposals; and |
| WHEREAS be continued | | - | _ | | hat the public hearing on the request of rezoning and amendment |
| the public h Ovid Avenu amend the I | earing to the from 'PlanDSM of the City | o consid 'N5" Ne I: Creati y Counc | er the ighboring Outil mee | proposorhood E Tromo Sting on | PED , by the City Council of the City of Des Moines, Iowa, ed rezoning two (2) parcels located in the vicinity of 621 District to Limited "NX2" Neighborhood Mix District and to brow Plan Land Use Plan designation is hereby opened and November 20, 2023 at 5:00 p.m. in the Council Chambers, |
| | | | - | | Momes, Iowa. |
| MOVE | DBY_ | | | | _ TO ADOPT. SECOND BY |
| FORM A /s/ Chas Chas M. Assistan | APPROV <u>M. Cah</u> Cahill | VED: | | | |
| FORM A /s/ Chas Chas M. | APPROV <u>M. Cah</u> Cahill | VED: | PASS | ABSENT | _ TO ADOPT. SECOND BY |
| FORM A /s/ Chas Chas M. Assistan | APPROV M. Cah Cahill t City A | VED: ill ttorney | | | TO ADOPT. SECOND BY (COMP-2023-000034) (ZONG-2023-000055) CERTIFICATE |
| FORM A /s/ Chas Chas M. Assistan COUNCIL ACTION COWNIE BOESEN | APPROV M. Cah Cahill t City A | VED: ill ttorney | | | TO ADOPT. SECOND BY (COMP-2023-000034) (ZONG-2023-000055) CERTIFICATE I, LAURA BAUMGARTNER, City Clerk of said |
| FORM A /s/ Chas Chas M. Assistan COUNCIL ACTION COWNIE BOESEN GATTO | APPROV M. Cah Cahill t City A | VED: ill ttorney | | | CERTIFICATE I, LAURA BAUMGARTNER, City Clerk of said City hereby certify that at a meeting of the City Council of said City of Des Moines, held on the |
| FORM A /s/ Chas Chas M. Assistan COUNCIL ACTION COWNIE BOESEN GATTO MANDELBAUM | APPROV M. Cah Cahill t City A | VED: ill ttorney | | | CERTIFICATE I, LAURA BAUMGARTNER, City Clerk of said City hereby certify that at a meeting of the City Council of said City of Des Moines, held on the above date, among other proceedings the above |
| FORM A /s/ Chas Chas M. Assistan COUNCIL ACTION COWNIE BOESEN GATTO MANDELBAUM VOSS | APPROV M. Cah Cahill t City A | VED: ill ttorney | | | CERTIFICATE I, LAURA BAUMGARTNER, City Clerk of said City hereby certify that at a meeting of the City Council of said City of Des Moines, held on the |
| FORM A /s/ Chas Chas M. Assistan COUNCIL ACTION COWNIE BOESEN GATTO MANDELBAUM | APPROV M. Cah Cahill t City A | VED: ill ttorney | | | CERTIFICATE I, LAURA BAUMGARTNER, City Clerk of said City hereby certify that at a meeting of the City Council of said City of Des Moines, held on the above date, among other proceedings the above |

City Clerk

Mayor



October 16, 2023

Communication from the City Plan and Zoning Commission advising that at their October 5, 2023 meeting, the following action was taken regarding a request from 621-625 Ovid, LLC (owner), represented by Clarissa Cortez (officer), to rezone two (2) parcels located in the vicinity of 621 Ovid Avenue from "N5" Residential District to "NX2" Mixed Use District, to allow a 3rd dwelling unit within each of two (2) existing duplex structure.

COMMISSION RECOMMENDATION:

After public hearing, the members voted 11-0 as follows.

| Commission Action: | Yes | Nays | Pass | Abstain | Absent |
|--------------------|-----|------|------|---------|--------|
| Francis Boggus | X | - | | | |
| Leah Rudolphi | X | | | | |
| Carol Maher | | 8 | | | X |
| Abby Chungath | X | | | | |
| Kayla Berkson | X | | | | |
| Chris Draper | X | | | | |
| Todd Garner | X | | | | |
| Johnny Alcivar | X | | | | |
| Justyn Lewis | | | | | X |
| Carolyn Jenison | X | | | | |
| William Page | | | | | X |
| Andrew Lorentzen | X | | • | | |
| Emily Webb | X | | | | |
| Katie Gillette | X | | | | |
| Rick Trower | | | | | X |

APPROVAL of Part A) The requested "NX2" District be found not in conformance with the existing PlanDSM future land use designation of Low Density Residential.

Part B) Approval of the request to amend PlanDSM: Creating Our Tomorrow Comprehensive Plan to revise the future land use designation from Density Residential to High Density Residential.

Part C) Approval of the request to rezone the property from "N5" Neighborhood District to "NX2" Neighborhood Mix District, subject to no building containing more than three (3) dwelling units.

STAFF RECOMMENDATION TO THE P&Z COMMISSION

Part A) Staff recommends that the requested "NX2" District be found not in conformance with the existing PlanDSM future land use designation of Low Density Residential.

Part B) Staff recommends approval of the request to amend PlanDSM: Creating Our Tomorrow Comprehensive Plan to revise the future land use designation from Density Residential to High Density Residential.

Part C) Staff recommends approval of the request to rezone the property from "N5" Neighborhood District to "NX2" Neighborhood Mix District, subject to no building containing more than three (3) dwelling units.

STAFF REPORT TO THE PLANNING COMMISSION

1. Purpose of Request: The subject property contains two parcels with an existing 2-story duplex in each. The applicant is proposing to add a third unit to each building. The applicant is proposing to rezone the property to the "NX2" District, which would allow the use of the basement to create an additional dwelling unit in each building. The "NX2" Neighborhood Mix District could allow for the property to be used for nine or more units.

Any future construction or redevelopment of the subject properties must comply with all applicable site plan and design regulations contained in the Planning and Design Ordinance (Chapter 135 of City Code).

- **2.** Size of Site: 9,912 square feet (0.23 acres).
- 3. Existing Zoning (site): "N5" Neighborhood District.
- **4. Existing Land Use (site):** The subject property contains two (2) 2-story buildings with a shared semi-paved driveway between the two parcels and parking area in the back adjoining the east/west alleyway to the north of the subject property.
- 5. Adjacent Land Use and Zoning:

North – "N5"; Uses are one-household residential.

South - "N5": Uses are one-household residential.

East – "N5"; Uses are one-household residential and multiple household residential.

West - "N5"; Uses are multiple-household residential.

6. General Neighborhood/Area Land Uses: The subject property is located along Ovid Avenue within a block west of 6th Avenue. It is immediately adjacent to the 6th Avenue/Euclid Avenue Neighborhood Node. The surrounding area includes a mix of small scale commercial and multiple-household residential along 6th Avenue and a mix of different scaled residential uses in the neighborhood.

7. Applicable Recognized Neighborhood(s): The subject property is located in the Oak Park Neighborhood Association and within 250 feet of the Highland Park Neighborhood Association. All neighborhood associations were notified of the public hearing by emailing of the Preliminary Agenda on September 15, 2023 and of the Final Agenda on September 29, 2023. Additionally, separate notifications of the hearing for this specific item were mailed on September 15, 2023 (20 days prior to the public hearing) and September 25, 2023 (10 days prior to the public hearing) to the Neighborhood Association and to the primary titleholder on file with the Polk County Assessor for each property within 250 feet of the site.

All notices are mailed to the primary contact(s) designated by the recognized neighborhood association to the City of Des Moines Neighborhood Development Division on the date of the mailing. The Oak Park Neighborhood mailings were sent to Sherri Rosener, 1206 Oak Park Avenue, Des Moines, Iowa 50313. The Highland Park Neighborhood mailings were sent to Sherri Rosener, 1206 Oak Park Avenue, Des Moines, Iowa 50313.

The applicant will provide a summary of the neighborhood meeting at the public hearing.

- 8. Relevant Zoning History: None.
- 9. PlanDSM: Creating Our Tomorrow Plan Land Use Plan Designation: Low Density Residential. This designation allows a maximum net density of 6 dwelling units per acre. The proposed six (6) dwelling units on the 0.23-acre parcels represent a net density of 26.08 dwelling units per acre.
- 10. Applicable Regulations: Taking into consideration the criteria set forth in Chapter 18B of the lowa Code, the Commission reviews all proposals to amend zoning boundaries or regulations within the City of Des Moines. Such amendments must be in conformance with the comprehensive plan for the City and designed to meet the criteria in 414.3 of the lowa Code. The Commission may make recommendations to the City Council on conditions to be made in addition to the existing regulations so long as the subject property owner agrees to them in writing. The recommendation of the Commission will be forwarded to the City Council.

II. ADDITIONAL APPLICABLE INFORMATION

1. PlanDSM: Creating Our Tomorrow: The applicant is requesting that the future land use designation of the property be amended from "Low Density Residential" to "High Density Residential". Plan DSM describes these designations as follows:

<u>Low Density Residential:</u> Areas developed with primarily single family and two family residential units with up to 6 dwelling units per net acre.

<u>High Density Residential:</u> Areas developed with primarily higher intensity multifamily housing with a minimum density over 17 dwelling units per net acre. The subject parcel is currently zoned "N5" District. The Zoning Ordinance describes this district as, "intended to preserve the scale and character of neighborhoods

developed with a mix of bungalow and two-story houses, predominantly in the Victorian, Revival, and Arts and Crafts styles pursuant to House D building type in section 135-2.16 of this code."

The applicant is proposing to rezone the parcel to the "NX2" District. The Zoning Ordinance describes this district as, "intended for a mix of single-household houses with appropriately scaled and detailed multiple-household building types in the same neighborhood."

The subject property is located in a relatively dense and walkable neighborhood and within close proximity to the 6th Avenue and Euclid Avenue mixed use corridor. It is located within 250 feet from a DART transit route and bus stop. A Neighborhood Node is centered on the intersection of 6th Avenue and Euclid Avenue. Staff believes the use of the property as two 3-plex buildings specifically supports Land Use Goal #2 which states, "Direct new growth and redevelopment to areas with existing infrastructure and nodes and corridors based on proximity to transit, shopping, services, and public amenities." and Land Use Objective #23 which states, "Create opportunities for a mixture of land uses within neighborhoods including mixed use centers, diverse housing products, recreational opportunities, public spaces, and schools."

However, given the size and layout of the site, level of density, and vehicular traffic in the neighborhood, staff believes that any approval of the request should limit the use of the property to three (3) units in any building.

- 2. Building Code: Building and site work must comply with accessibility requirements of the ANSI A117.1 standard for accessibility, International Building Code and International Existing Building Code. These codes require accessible parking where parking is provided, an accessible route from accessible parking to an accessible entrance, accessible means of egress, and accessible routes throughout the building. This building requires protection by an automatic sprinkler system though out the entire building in accordance with chapter 9 of the International Building Code and Des Moines Municipal Code Chapters 26 and 46.
- 3. Planning and Design Ordinance: Any development must comply with all applicable site plan and design regulations of the Planning and Design Ordinance. Should the rezoning be approved, the applicant would be required to prepare a Site Plan and building elevations for review and approval before the property can be occupied by the proposed use. This Site Plan will ensure that all requirements, including those pertaining to off-street parking, landscaping, screening, and stormwater management, are satisfied.

Additionally, this zoning district would require a lot tie and limited design alternatives may also be required for a combined site plan.

SUMMARY OF DISCUSSION

Sreyoshi Chakraborty presented the staff report and recommendation.

Johnny Alcivar asked why the recommendation is for "NX2" and not for "N5-4".

<u>Sreyoshi Chakraborty</u> stated the applicant chose to go with "NX2" due to the greater flexibility on design guidelines the "NX2" District provides.

<u>Jason Van Essen</u> noted "NX2" would allow a Flat building type rather than a House Type D.

Abby Chungath asked what their available parking looks like.

<u>Sreyoshi Chakraborty</u> stated the existing garage would remain as a storage area so no parking would be available there. They do have enough space in the back to provide the 6 off-street parking spaces but will need to be cognizant of the impervious surface area provision.

Abby Chungath asked if they could be back for a Type 2 design alternative.

<u>Sreyoshi Chakraborty</u> stated that is a possibility, but they do have plenty of space to provide the 6 off-street parking spaces. It would all depend on the design and staying within the requirements of impervious area.

Abby Chungath asked if they could utilize on-street parking.

<u>Jason Van Essen</u> stated parking is eligible for administrative waiver and that any available on-street parking would be considered during such review.

<u>Johnny Alcivar</u> asked if parking arrangements can be made since the house to the east has more space in the back.

<u>Jason Van Essen</u> stated that will be reviewed during the site plan stage. If they were to remain separate, there would need to be cross access easements and a recorded parking agreement.

<u>Dominique Lenox</u>, 2131 NW 138th Street, Clive, IA, stated the basements of these houses mirror the footprint of the main floor, so they thought it would be a good opportunity to add additional living space. During their neighborhood meeting, there were concerns around trash collection and parking, which were past issues due to previous management of the property. They were able to soften those concerns during their conversation at the neighborhood meeting and let the neighbors know there will be more active management. They do have plenty of space to provide the required off-streety parking spaces. The final design will be determined to suit both the property and ease of access for each tenant. Each unit would have all new plumbing, electrical, and HVAC systems. Foundation repair and new foundation flooring is currently being done.

Abby Chungath asked what the basements are currently used for.

<u>Dominique Lenox</u> stated previously it was used for laundry. Part of their redesign was providing laundry in each unit, so the only thing left in the basement are the utility panels. That access would be secured for management only.

Abby Chungath asked if they've considered radon mitigation for the basement.

Dominique Lenox stated if radon becomes an issue, they will provide mitigation.

CHAIRPERSON OPENED THE PUBLIC HEARING

No one was present or requested to speak.

CHAIRPERSON CLOSED THE PUBLIC HEARING

COMMISSION ACTION:

Francis Boggus made a motion for:

Part A) The requested "NX2" District be found not in conformance with the existing PlanDSM future land use designation of Low Density Residential.

Part B) Approval of the request to amend PlanDSM: Creating Our Tomorrow Comprehensive Plan to revise the future land use designation from Density Residential to High Density Residential.

Part C) Approval of the request to rezone the property from "N5" Neighborhood District to "NX2" Neighborhood Mix District, subject to no building containing more than three (3) dwelling units.

THE VOTE: 11-0

Respectfully submitted,

Jason Van Essen, AICP


Julia Com


Planning & Urban Design Administrator

JMV:tjh

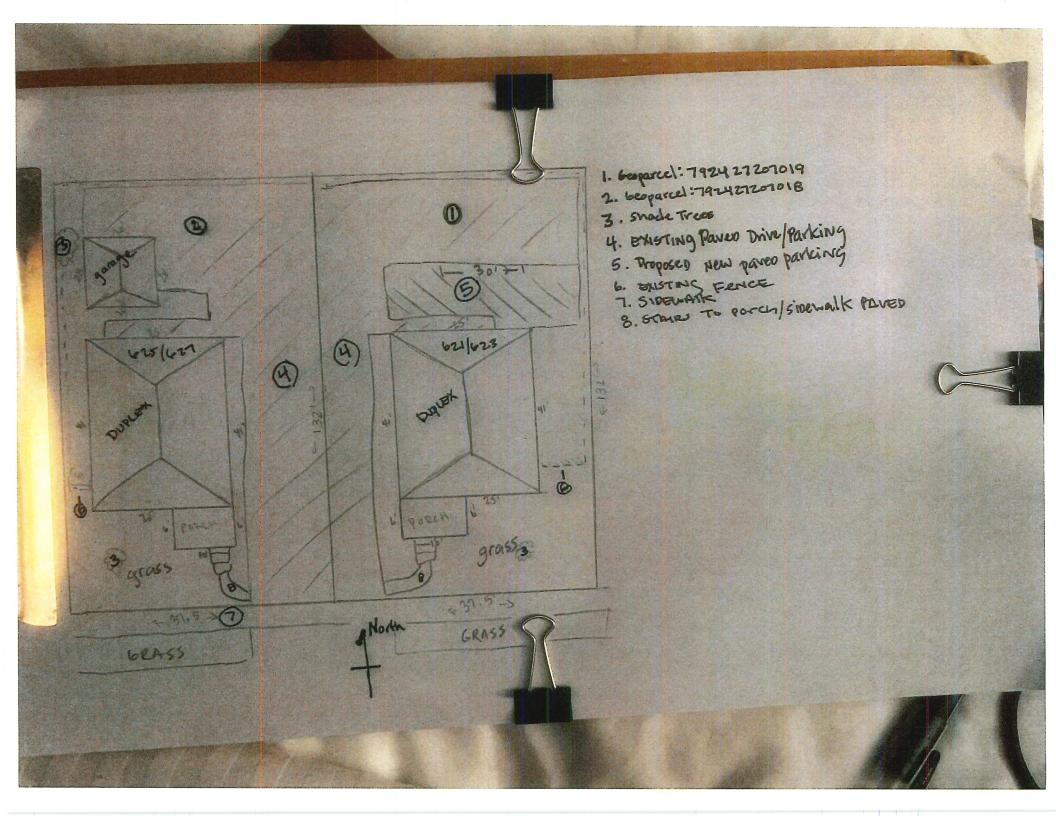
621-625 Ovid, LLC, Vicinity of 621 Ovid Avenue ZONG-2023-000055 NE 6th, Ave om Rich St NS Oak CON POR Ave Oak Park Ave Oak Fork Ave Park Ave Oth Anc 3417 NEXT 3415 6th,Ave 8thSt NDX1 3.401 701 NS MX1 CHANGENO 705 717 713 707 Ovid A Ovid Ave 6th Ave 90 90 90 90 90 90 Ovid Ave Ovid Avo Ovid/Avec ROW 720 6th,Aye~ NXI' 3308 St 7th St 8th N5 NE NESSO 3302 33 01 3300 0 20 40 160 80 120 Feet Updated on: 9/13/2023











From:

Maggie Lenox

To:

Clarissa Cortez; Neighborhood Meeting

Subject:

621 623 625 627 Ovid Rezone Request Neighborhood Meeting

Date:

Sunday, September 24, 2023 1:20:39 PM

Attachments:

Community Meeting .pptx

CAUTION: This email originated from outside of the organization. Do not click links or open attachments unless you recognize the sender and know the content is safe.

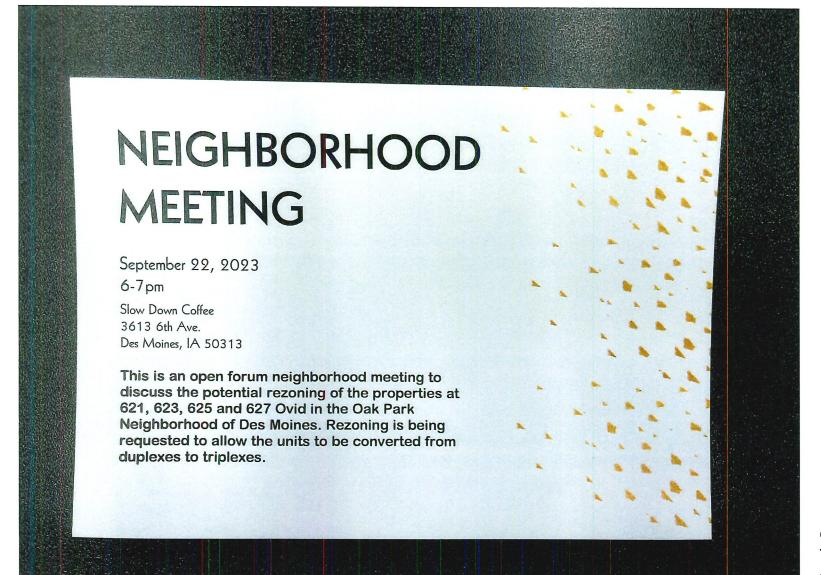
Hi there. I've attached the meeting notice we sent to the list of neighbors you provided. The notices were mailed 9/14/23. The meeting was held at Slow Down on 6th in Highland Park from 6-7pm this past Friday 9/22. 12 neighbors attended and were consistently engaged in the discussion. I've attached a photo of the meeting and a copy of the PowerPoint we provided for viewing.

The project plan and the work already completed were well received. The group in attendance seemed grateful to observe the positive changes after a long history of conflict associated with the properties.

Folks wanted reassurance that the properties would be well managed and maintained, which we were able to confidently provide, as we intend to remain involved. Their other main concerns centered around parking and trash receptacles. We could like to discuss the possibility of a serviced dumpster within the fenced in area behind the house to eliminate the need for 12 individual trash containers. We would also like to review options for parking, hoping to minimize the impact on the neighbors.

Please let us know if you need further information. Thanks so much!





Maggie Lenox Owner, Pivot Homes

| ZONG-2023-000055 | Sept 27, 2023 |
|--|---|
| Please mark one of the following: | Staff Use Only |
| support the request | RECE! |
| I am undecided | COMMUNITY DEVELOR WELL! |
| I oppose the request | SEP 2 9 2023 |
| C C A | |
| Titleholder Signature: | A |
| Name/Business: A. High anse To | and Fix |
| Impacted Address: 3420 6th de | l _e |
| Comments: | |
| | |
| | |
| | |
| ZONG-2023-000055 Item: Date: Please mark one of the following: support the request am undecided l oppose the request Titleholder Signature: A.M. A.M. | 9-27-2023 Staff Use Only RECEIVED COMMUNITY DEVELOPMENT - OCT 02 2023 |
| Name / Description of the same | |
| Name/Business: WILLIAM WWITTER | |
| Impacted Address: 622 OAK PAK AVE | |

| | ZONG-2023-000055 | |
|-----|---|---|
| | | ate: |
| | Please mark one of the following: | STATE OF PAINE OF COMMUNITY DEVELOPMENT |
| . 4 | I am undecided | SEP 2 8 2023 |
| • | oppose the request | |
| | Titleholder Signature: Do On On | Mae |
| | Name/Business: Belinda L | arlee |
| | Impacted Address: 608 Ovid Ave | - |
| | comments: Ihr Duildings are too so trosh. Odds of aething six good tend a history of bad tenants for need more apartments. | ints care (aw). Proporty has |
| | | |
| | ZONG-2023-000055 Item: | te: 9/27/2 ₀ 23 |
| | Please mark one of the following: | Staff Use Only |
| | I support the request | RECEIVED COMMUNITY DEVELOPMENT |
| | I am undecided | OCT 02 2023 |
| | I oppose the request | / /. |
| R. | Titleholder Signature: | |
| | Name/Business: 1) US+7n R | Withers |
| | Impacted Address: 200 00% | AVL |
| | Comments: T DO NOT SUPPOR | + As there |
| | IS Not Enough Room And Common Space for tennely a Do Not | the tomasi |
| | tennety. Do Net | Approve Pras |

.

| Item | ZONG-2023-000055 | Date: <u>Ĵ</u> | -27-23 |
|--------|--------------------------------------|----------------|--------------------------------|
| Plea | se mark one of the following: | | Staff Use Only |
| | I support the request I am undecided | | RECEIVED COMMUNITY DEVELOPMENT |
| | I oppose the request | | OCT 02 2023 |
| Titlel | nolder Signature: Euclyn Zan | west ! | |
| Nam | e/Business: | | |
| . Impa | cted Address: 3303 7 | | |
| Com | ments: | | |
| | | | |
| 10 | | | |
| | · somethings | ,, | <u> </u> |
| | | | |

.

621-625 Ovid, LLC, Vicinity of 621 Ovid Avenue ZONG-2023-000055 Of Sth St 6th Ave ARMSTRONG GREENWOOD MORRIS SANDOVAL Oak Park 1 Oak Park Ave Och Perk Ave Oak Park Ave Ave 3419 6th Ave OMNI INVESTMENTS
LLC SERIES 710 HIGHLAND PARK FUNERAL HOME 3417 720 ARNBURG BARRETT 3415 6th Ave GOMEZ 8th St CALDERON GUIDNER 3401 GCD AND HAY Ovid A Ovid Ave 6th Ave Ovid Ave 6 6vic Ave Ovid Ave 900 EKYOCI GUIDNER PROPERTIES LLC PETERSON OPTIMAE FESERVICES INC EKYOCI BRUXVOORT 720 6th Awews Tth Stro 8th St 33-09 PRIMROSE Against: 8.43% CORTEZ DIAZ MC CLISH 3302 9.35% For: Unsure: 0% BTB INVESTMENTS 2 LLC No Response: 82.22% MC CLISH 0 20 40 80 120 160 Updated on: 10/5/2023

621-625 Ovid, LLC, Vicinity of 621 Ovid Avenue ZONG-2023-000055 3 distant NS N56th Ave MX 0ak Park CER Park Ave Oak Park Ave Oak Park Ave Ave 000 Acc 3417 720 MXI 6th Ave 3415 8thSt NIX1 3 401 701 NS HMX1 Oth Avo 705 707 owid A Ovid Ave 6th Ave So Covid Ave Ovid Ave Orld Avo GAIG! Ovid Ave ROW 720 716 6th,Ave^~~ NEST" 8th St 3308 7th St NB NESO N5 3218 3302 3301 3300 0 20 40 80 120 160 Feet Undated on: 9/13/2028 THE THE PROPERTY OF THE PARTY O