×	Roll	Call	Number	

Agenda Item Number
59 E

Date	October 2, 2023	

ABATEMENT OF PUBLIC NUISANCE AT 2900 1st STREET

WHEREAS, the property located at 2900 1st Street, Des Moines, Iowa, was inspected by representatives of the City of Des Moines who determined that the main structure in its present condition constitutes not only a menace to health and safety but is also a public nuisance; and

WHEREAS, the Titleholder, Carey A. Robbins, was notified more than thirty days ago to repair or demolish the main structure and as of this date has failed to abate the nuisance.

NOW THEREFORE, BE IT RESOLVED BY THE CITY COUNCIL OF THE CITY OF DES MOINES, IOWA:

The main structure on the real estate legally described as Lot 14 in Block "A" in G.B. HAMMER'S PLAT OF THE TOWN OF ENGLEWOOD, an Official Plat, now included in and forming a part of the City of Des Moines, Polk County, Iowa, and locally known as 2900 1 st Street, has previously been declared a public nuisance;

The City Legal Department is hereby authorized to file an action in district court to obtain a decree ordering the abatement of the public nuisance, and should the owner(s) fail to abate the nuisance, as ordered, that the matter may be referred to the Department of Engineering which will take all necessary action to demolish and remove said structure.

Moved by	to adopt
Second by	


COUNCIL ACTION	YEAS	NAYS	PASS	ABSENT
COWNIE				
BOESEN				
GATTO				
MANDELBAUM			-	
voss				
WESTERGAARD				
TOTAL				
MOTION CARRIED	•		A DI	PPOVED


1	_	ю.	 ICA	
$\mathbf{\circ}$	_			

I, Laura Baumgartner, City Clerk of said City hereby certify that at a meeting of the City Council of said City of Des Moines, held on the above date, among other proceedings the above was adopted.

IN WITNESS WHEREOF, I have hereunto set my hand and affixed my seal the day and year first above written.

	City Clerk
Mayor	_ Oldy Cloth



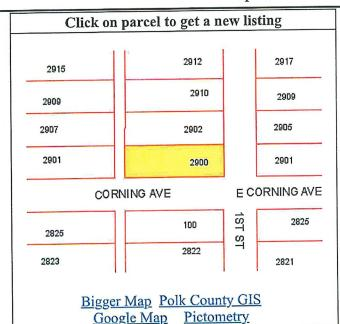


Polk County Assessor

111 Court Avenue #195 Des Moines, IA 50309-0904 (515) 286-3014 Fax (515) 286-3386 polkweb@assess.co.polk.ia.us

Location							
Address	2900 1ST ST						
City	DES MOINES	Zip	50313	Jurisdiction	Des Moines		
District/Parcel	070/01574-514-000	Geoparcel	7924-26-301-014	Status	Active		
School	Des Moines	Nbhd/Pocket	DM81/Z	Tax Authority Group	DEM-C-DEM- 77131		
Submarket	Northeast Des Moines	Appraiser	Brett Tierney 515-286- 3019				

Map and Current Photos - 1 Record





Historical Photos

		Ownership - 1 Record		
Ownership	Num	Name	Recorded	Book/Page
Title Holder	1	ROBBINS, CAREY A	2004-09-09	10725/923
Title Holder				

Legal Description and Mailing Address

LOT 14 BLK A G B HAMMERS PLAT OF THE TOWN OF ENGLEWOOD

CAREY A ROBBINS 2900 1ST ST DES MOINES, IA 50313-4414

Current Values

Type	Class	Kind	Land	Bldg	Total
2023 Value	Residential	Full	\$18,200	\$28,200	\$46,400

Assessment Roll Notice Market Adjusted Cost Report

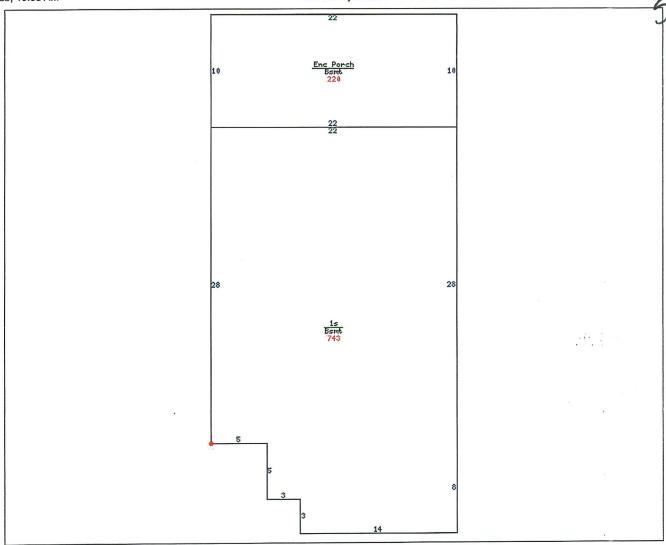
Auditor Adjustments to Value

Category	Name	Information
2023 Homestead Credit	ROBBINS, CAREY A	Application #183453



		Zoning - 1 R	ecord		
Zoning		Description	SF	Assesso	r Zoning
N5	N5 Neighborhood District			Resi	dential
		esign 515 283-4182	(2012-03-20)		
City of Dec 11201		Land	and the second s		
Square Fee	t 7,500	Acres	0.172	Frontage	50.0
Depth	150.0	Topography	Normal	Shape	Rectangle
Vacancy		Unbuildable	No		
		Residences -	1 Record		
		Residence	e #1		
Occupancy	Single Family	Residence Type	1 Story	Building Style	Bungalow
Year Built	1917	Number Families	1	Grade	5+00
Condition	Poor	Total Square Foot Living Area	143	Main Living Area	743
Basement Area	963	Enclosed Porch Area	1 2.20	Foundation	Brick
Exterior Wall Type	Metal Siding	Roof Type	Gable	Roof Material	Asphalt Shingle
Heating	Gas Forced Air	Air Conditioning	, 0	Number Bathrooms	1
Bedrooms	2	Rooms	4		





Sales - 1 Record

Seller	Buyer	Sale Date	Sale Price	Instrument	Book/Page
KLEIN, DAVID M	ROBBINS, CAREY A.	2004-09-06	\$26,000	Deed	10725/923

Historical Values

Yr	Туре	Class	Kind	Land	Bldg	Total
2023	Assessment Roll	Residential	Full	\$18,200	\$28,200	\$46,400
2021	Assessment Roll	Residential	Full	\$15,900	\$23,800	\$39,700
2019	Assessment Roll	Residential	Full	\$13,900	\$20,700	\$34,600
2017	Assessment Roll	Residential	Full	\$12,000	\$32,700	\$44,700
2015	Assessment Roll	Residential	Full	\$11,800	\$32,100	\$43,900
2013	Assessment Roll	Residential	Full	\$12,800	\$35,300	\$48,100
2011	Assessment Roll	Residential	Full	\$12,800	\$35,100	\$47,900
2009	Assessment Roll	Residential	Full	\$12,600	\$34,400	\$47,000
2007	Assessment Roll	Residential	Full	\$12,500	\$34,000	\$46,500
2005	Assessment Roll	Residential	Full	\$9,500	\$17,400	\$26,900
2003	Assessment Roll	Residential	Full	\$8,720	\$29,280	\$38,000
2001	Assessment Roll	Residential	Full	\$8,010	\$19,860	\$27,870

9/26/23, 10:05 AM

Polk County Assessor 070/01574-514-000

Yr	Туре	Class	Kind	Land	Bldg	Total
1999	Assessment Roll	Residential	Full	\$5,530	\$21,600	\$27,130
1997	Assessment Roll	Residential	Full	\$5,010	\$20,040	\$25,050
1990	Board Action	Residential	Full	\$4,500	\$18,000	\$22,500
1990	Assessment Roll	Residential	Full	\$4,500	\$24,400	\$28,900

This template was last modified on Thu Jun 3 19:39:49 2021 .



City of Des Moines 400 Robert D. Ray Drive Des Moines, IA 50309 Case Number: NUIS-2023-000028

Notice of Violation

Case Type: Public Nuisance
Case Opened: 02/09/2023

Date of Notice: 06/26/2023 Date of Inspection: 06/13/2023

CAREY A ROBBINS 2900 1ST ST DES MOINES IA 50313

Address of Property:

2900 1ST ST, DES MOINES IA 50313

Parcel Number:

792426301014

Legal Description:

LOT 14 BLK A G B HAMMERS PLAT OF THE TOWN OF ENGLEWOOD

Upon inspection of the property located at and locally knows as the Address of Property shown above, located in Des Moines, lowa, ("Property"), there was/were found to be violation(s) of the Municipal Code of the City of Des Moines, lowa. It has been determined from that inspection that the dwelling currently constitutes a danger to health and safety to the public and is a public nuisance.

We are notifying you that you have the time set out in this notice (below under "Compliance Due Date") to abate the following violation(s) and complete the required remedial action.

VIOLATION(S)

Violation Corrective Action Compliance
Due Date

60-191 - Vacation and Abatement

Any structure, dwelling, mobile home, equipment, or premise declared to be a public nuisance and unfit for human habitation or use, and so designated by the administrator, shall immediately be vacated and the nuisance shall be abated by repair, rehabilitation, demolition, or any other City-approved corrective action. The owner(s) shall be responsible for the vacation and abatement of the nuisance at such owner's expense. If not complied by such owner(s), then the nuisance may be abated by the city at the owner's expense. As indicated by section 60-19, the owner of land upon which a mobile home sits is a responsible owner in the event that mobile home is declared to be a public nuisance. Both the owner of the mobile home and the owner of the land upon which the mobile home sits shall be responsible for vacation and abatement of the public nuisance.

60-192(13) - Unsafe and Dangerous Structure or Premise

Structural members that have evidence of deterioration or that are not capable of safely supporting all nominal loads and load affects.

60-192(17) - Unsafe and Dangerous Structure or Premise

Roof or roofing components that have defects that admit rain, roof surfaces with inadequate drainage, or any portion of the roof framing that is fatigued or without proper anchorage and incapable of supporting all nominal loads and resisting all load effects.

Vacate the structure.

08/08/2023

Repair or replace all structural members, floors, walls, partitions, projections, and appurtenances to be properly anchored, plumb, and of sound construction. All work must be done in a workmanlike manner with all required permits.

Repair or replace all deficient roof components to provide a sound, weathertight condition that provides positive drainage. All work must be done in a workmanlike manner with all required permits.

08/08/2023

08/08/2023

59F	0
Compliance	
Due Date	

	DATE OF THE WORLD BY SECURE AND	
60-192(2) - Unsafe and Dangerous Structure or Premise The building or structure, or part of a structure, because of dilapidation, deterioration, decay, faulty construction, the removal of movement of some portion of the ground necessary for the support, or for any other reason, is likely to partially or completely collapse, or some portion of the foundation or underpinning of the building or structure is likely to fail or give way.	Repair or replace all building components deteriorated to the point to effectively create a nuisance or a violation. All work must be done in a workmanlike manner with all required permits.	08/08/2023
60-192(23) - Unsafe and Dangerous Structure or Premise Flooring and flooring components with defects that affect serviceability or flooring components that show signs of deterioration or fatigue, are not properly anchored or incapable of supports all nominal loads and resisting all load effects.	Repair or replace to eliminate conditions that create a nuisance or a violation in a workmanlike manner with permits as required.	08/08/2023
60-192(3) - Unsafe and Dangerous Structure or Premise The building or structure, or any portion thereof, is clearly unsafe for its use and occupancy.	Repair or replace to eliminate conditions that create a nuisance or a violation in a workmanlike manner with permits as required.	08/08/2023
Structure or Premise The building or structure is neglected, damaged, dilapidated, unsecured or abandoned so as to become an attractive nuisance to children who might play in the building or structure to their danger, becomes a harbor for vagrants, criminals or immoral persons, or enables persons to resort to the building or structure for committing a nuisance or an unlawful act.	Properly secure structure and keep the structure secured against entry.	08/08/2023

Corrective Action

Violation

Violation	Corrective Action	Due Date
Structure or Premise Any structure that the administrator determines is unfit for human occupancy meaning that such structure is unsafe, unlawful or, because of the degree to which the structure is in disrepair or lacks maintenance, is unsanitary, vermin or rat infested, contains filth and contamination, or lacks ventilation, illumination, sanitary or heating facilities or other essential equipment required by this code, or because the location of the structure constitutes a hazard to the occupants of the structure or to the public.	Repair structure to a safe, sanitary condition. Provide all required elements of light, ventilation and essential equipment. All work must be done in a workmanlike manner with all required permits.	08/08/2023
60-192(8) - Unsafe and Dangerous Structure or Premise A building, structure or any portion thereof, because of inadequate maintenance, dilapidation, decay, damage, mold, faulty construction or arrangement, inadequate light, ventilation, or otherwise is determined by the administrator to be unsanitary, unfit for human habitation or in such a condition that is likely to cause sickness or disease.	Repair or replace to eliminate conditions that create a nuisance or a violation in a workmanlike manner with permits as required.	08/08/2023
60-194 - Defacing and Removing Placard No person shall deface or remove the placard, except as authorized by the administrator.	Replace or restore defaced or removed placard.	08/08/2023

If not occupied, the structure is to remain vacant and unoccupied until occupancy is authorized by this office.

If the structure is occupied, it must be **vacated immediately**. If procedures to vacate the premises are not undertaken immediately upon receipt of this notice, and in no case later than seven (7) days, the City may seek a court order directing you to vacate the structure, pursuant to Section 60-191 and 60-192 of the Municipal Code of the City of Des Moines, lowa.

ALL ELECTRICAL, MECHANICAL, PLUMBING, AND STRUCTURAL COMPONENTS IN NEED OF REPLACEMENT OR REPAIR, ARE TO BE BROUGHT TO MINIMUM CODE REQUIREMENTS WITH NECESSARY PERMITS AS REQUIRED TO MEET CITY CODES. Should you have any questions regarding permits, contact the Permit and Development Center at (515) 283-4200. All work performed by a contractor or you must be completed in a workmanlike manner.

If you plan to renovate the structure and it has been vacant for over a year, there may be zoning issues, which may affect the renovation plans. Please contact the Development Zoning Division at (515) 283-4207 to determine if there is anything you should be aware of.

Compliance

59F

If you decide to demolish the building or take the structure down, you will need a demolition permit.

If you cannot renovate or demolish the structure, contact me to discuss allowing the City to remove the structure. There will be costs billed out to you and possibly a judgment. It may be cheaper for you to remove the structure yourself.

If you no longer own this property, please let us know.

Unpaid costs may be collected by personal judgment, collection, or assessment to be collected as a property tax.

Should you have any questions, feel free to call. I can usually be reached between 8:00 a.m. and 9:00 a.m., Monday through Friday.

Thank you for your help,

Respectfully,

Kevin Pyles

Neighborhood Inspector Neighborhood Services

602 Robert D. Ray Drive, Des Moines, IA 50309

(515) 283-4122

KEPyles@dmgov.org