	Mulli	DCI			Agenda Rem Number  24	
Date <u>Ma</u>	arch 27	, 2023				
		Y PLA	Γ"GR	AY'S ST	ROM THE PLAN AND ZONING COMMISSION CATION PLAT 5" ON PROPERTY LOCATED IN THE DO TUTTLE STREET	
request from Hubbel Plat "Gray's Station development of 65 o residential units, a cl administrative review WHEREAS, on Ma	Il Realty Plat 5" one-hous lubhouse w comm	Comparon prope ehold re amenity ents; and	ny (own orty loca sidentia y buildi d Roll Ca	ner), repr ated in that lots, or ng, and to	I Zoning Commission voted 8-1-1 to <b>APPROVE</b> a resented by Caleb Smith (officer), for Preliminary e vicinity of 1300 Tuttle Street, to allow for the ne lot containing 2 condo buildings for a total of 84 two outlots, subject to compliance with all  -0294, the City Council opened and further continued appoint request by the applicants' representative for	
	said receive and file to 5:00 p.m. on March 27, 2023, upon request by the applicants' representative for additional review time.					
<b>NOW, THEREFORE, BE IT RESOLVED,</b> by the City Council of the City of Des Moines, Iowa, that the attached communication from the City Plan and Zoning Commission is hereby received and filed.						
MOVED BY			Т	O ADOF	PT. SECOND BY	
APPROVED AS T	O FOR	M:				
/s/ Chas M. Cahill Chas M. Cahill Assistant City Atto					(PLAT-2022-000064)	
COUNCIL ACTION	YEAS	NAYS	PASS	ABSENT	CERTIFICATE	
COWNIE						
BOESEN					I, Laura Baumgartner, City Clerk of said City hereby certify that at a meeting of the City Council	
GATTO					of said City of Des Moines, held on the above date,	
SHEUMAKER					among other proceedings the above was adopted.	
MANDELBAUM					IN WITNESS WHEREOF, I have hereunto set my	
VOSS			-		hand and affixed my seal the day and year first	
WESTERGAARD	1	1	I	1	ahove written	

APPROVED

Mayor

City Clerk

TOTAL MOTION CARRIED



## February 14, 2023

Communication from the City Plan and Zoning Commission advising that at their February 2, 2023 meeting, the following action was taken regarding a request from Hubbell Realty Company (owner), represented by Caleb Smith (officer), for review and approval of a Preliminary Plat "Gray's Station Plat 5," which would allow for the development of 65 one-household residential lots, one lot containing 2 condo buildings for a total of 84 residential units, a clubhouse amenity building, and two outlots.

## **COMMISSION RECOMMENDATION:**

After public hearing, the members voted 8-1-1 as follows.

Commission Action:	Yes	Nays	Pass	Absent
Francis Boggus				X
Dan Drendel	X			
Leah Rudolphi	X			
Carol Maher		Χ		
Abby Chungath				X
Kayla Berkson	X			
Chris Draper			X	
Todd Garner				X
Johnny Alcivar	X			
Justyn Lewis	X			
Carolyn Jenison				Х
William Page	X			
Andrew Lorentzen				X
Emily Webb	X			
Katie Gillette	X			

**APPROVAL** of the proposed Preliminary Plat "Gray's Station Plat 5," subject to compliance with all administrative review comments.

## STAFF RECOMMENDATION TO THE P&Z COMMISSION

Staff recommends approval of the proposed Preliminary Plat "Gray's Station Plat 5," subject to compliance with all administrative review comments.

## STAFF REPORT TO THE PLANNING COMMISSION

## I. GENERAL INFORMATION

- 1. Purpose of Request: The applicant is requesting an amendment to the Gray's Station PUD Conceptual Plan, which would alter the alignment of Southwest 13<sup>th</sup> Street between Tuttle Street and Grays Parkway. Further, the applicant is proposing to amend the PUD's 'Notes' to remove the requirement that "All Final Development Plans are subject to review and approval by the Plan & Zoning Commission and the City Council," which would instead allow administrative review in lieu. Additionally, the developer is seeking to subdivide the 'Gray's Station Plat 5' area within the PUD to allow the development and construction of 65 one-household residential lots containing row homes, a clubhouse amenity building, a lot containing two condo buildings with 84 residential units, and two outlots.
- 2. Size of Site: Gray's Station PUD 84.4 acres; Plat 5 Area 11.1 acres.
- 3. Existing Zoning (site): Gray's Station PUD, Planned Unit Development District.
- 4. Existing Land Use (site): The area is currently undeveloped land.
- 5. Adjacent Land Use and Zoning:
  - North "DX2"; Uses are Tuttle Street, open space, and vacant industrial buildings.
  - **South** "Gray's Station PUD" & "F"; Uses are open space, a city stormwater management facility, the Raccoon River, and Gray's Lake Park.
  - **East** "Gray's Station PUD"; Uses are townhomes and multiple-household dwelling units.
  - West "Gray's Station PUD" & "DX2"; Uses are industrial warehousing and undeveloped land.
- 6. General Neighborhood/Area Land Uses: The subject property is located generally to the south of West Martin Luther King, Jr. Parkway and to the west of Southwest 11<sup>th</sup> Street in the southern fringes of Downtown. The site's vicinity consists of mixed-use and medium-density residential development, parkland, and undeveloped parcels. The Raccoon River flanks the southern boundary of the site. Gray's Lake Park lies further south of the river.
- 7. Applicable Recognized Neighborhood(s): The subject property is located within the Downtown Des Moines Neighborhood Association. All neighborhood associations were notified of the public hearing by emailing of the Preliminary Agenda on January 13, 2023, and by emailing of the Final Agenda on January 27, 2023. Additionally, separate notifications of the hearing for this specific item were mailed on January 13, 2023 (20 days prior to the public hearing) and January 23, 2023 (10 days prior to the public hearing) to the Downtown Des Moines Neighborhood Association and to the primary titleholder on file with the Polk County Assessor for each property within 250 feet of the site.

All agendas and notices are mailed to the primary contact(s) designated by the recognized neighborhood association to the City of Des Moines Neighborhood Services Department on the date of the mailing. The Sheridan Gardens Neighborhood does not have a mailing address on file. The Brook Run Neighborhood Association mailings were sent to Brandon Brown, 120 Southwest 5<sup>th</sup> Street, Unit 101, Des Moines, IA 50309.

The applicant can provide a summary of the neighborhood outreach at the public hearing.

- **8. Relevant Zoning History:** The subject property was rezoned to "PUD" on August 14, 2017, at which time a general "PUD" Conceptual Plan was adopted.
- 9. PlanDSM: Creating Our Tomorrow Plan Land Use Plan Designation: Downtown Mixed Use and Neighborhood Mixed Use.
- 10.Applicable Regulations: Taking into consideration the criteria set forth in Chapter 18B of the lowa Code, the Commission reviews all proposals to amend zoning boundaries or regulations within the City of Des Moines. Such amendments must be in conformance with the comprehensive plan for the City and designed to meet the criteria in 414.3 of the lowa Code. The Commission may make recommendations to the City Council on conditions to be made in addition to the existing regulations so long as the subject property owner agrees to them in writing. The recommendation of the Commission will be forwarded to the City Council.

The application, accompanying evidence and "PUD" Conceptual Plan shall be considered by the Plan and Zoning commission at a public hearing. The Commission shall review the conformity of the proposed development with the standards of the City Code and with recognized principles of civic design, land use planning, and landscape architecture. After the hearing, the Commission may vote to recommend either approval or disapproval of the amended "PUD" Conceptual Plan as submitted, or to recommend that the developer amend the plan or request to preserve the intent and purpose of this chapter to promote public health, safety, morals and general welfare. The recommendations of the Commission shall be referred to the City Council.

Taking into consideration the criteria set forth in Chapter 18B of the lowa Code, the Commission shall determine if such Preliminary Plat conforms to the standards and requirements outlined in Chapter 354 of the lowa Code, and the City Subdivision Ordinance and shall approve, conditionally approve or reject such Plat within 45 days after the date of submission to the City Permit and Development Center. Unless the applicant agrees in writing to an extension of time, the Preliminary Plat shall be deemed approved if the Commission does not act within such 45-day period. The Commission's action for approval or conditional approval shall be null and void unless the Final Plat is submitted to the City Permit and Development Center within 270 days after the date of such action; provided, however, that the Permit and Development Administrator may grant, upon written request of the applicant, up to a 90-day extension for submittal of the Final Plat to the City Permit and Development Center.

Taking into consideration the criteria set forth in Chapter 18B of the Iowa Code, the Commission shall determine if such Preliminary Plat conforms to the standards and

requirements outlined in Chapter 354 of the lowa Code, and the City Subdivision Ordinance and shall approve, conditionally approve or reject such Plat within 45 days after the date of submission to the City Permit and Development Center. Unless the applicant agrees in writing to an extension of time, the Preliminary Plat shall be deemed approved if the Commission does not act within such 45-day period. The Commission's action for approval or conditional approval shall be null and void unless the Final Plat is submitted to the City Permit and Development Center within 270 days after the date of such action; provided, however, that the Permit and Development Administrator may grant, upon written request of the applicant, up to a 90-day extension for submittal of the Final Plat to the City Permit and Development Center. Pursuant to Section 135-9.1.1.B of the Planning and Design Ordinance, the site plan review requirements of Chapter 135 are designed to ensure the orderly and harmonious development of property in a manner that shall:

- Promote the most beneficial relation between present and proposed future uses of land and the present and proposed future circulation of traffic throughout the city;
- Permit present development of property commensurate with fair and orderly planning for future development of other properties in the various areas of the city with respect to the availability and capacity, present and foreseeable, of public facilities and services. The factors to be considered in arriving at a conclusion concerning proposed present development of property shall include the following:
  - The maximum population density for the proposed development, the proposed density of use, and consideration of the effect the proposal will have on the capacity of existing water and sanitary sewer lines to the end that existing systems will not become overloaded or capacity so substantially decreased that site use will inhibit or preclude planned future development;
  - > Zoning restrictions at the time of the proposal;
- The city's comprehensive plan;
- The city's plans for future construction and provision for public facilities and services; and
- The facilities and services already available to the area which will be affected by the proposed site use;
- Encourage adequate provision for surface and subsurface drainage, in order to ensure that future development and other properties in various areas of the city will not be adversely affected;
- Provide suitable screening of parking, truck loading, refuse and recycling disposal, and outdoor storage areas from adjacent residential districts;

- Encourage the preservation of canopied areas and mature trees and require mitigation for the removal of trees; and
- Consider the smart planning principles set forth in Iowa Code Chapter 18B.

## II. ADDITIONAL APPLICABLE INFORMATION

- 1. Gray's Station PUD Conceptual Plan: If the proposed amendment to the Gray's Station "PUD" is approved by the City Council, the applicant must submit to the Planning and Urban Design Administrator a revised version of the "PUD" Conceptual Plan that reflects any conditions of approval.
- 2. Realignment of Southwest 13<sup>th</sup> Street: The proposed amendment to the PUD incorporates a slight realignment of Southwest 13<sup>th</sup> Street. The initial alignment proposed for Southwest 13<sup>th</sup> Street was straight north-south between Tuttle Street and Grays Parkway. With the proposed realignment, the southern portion of the street curves slightly east to join Grays Parkway. The slight realignment would not change or impact the design of the PUD in any significant manner.
- 3. Review and Approval: Per the existing PUD Conceptual Plan, all final development plans within the PUD are currently subject to review and approval by the Plan and Zoning Commission and the City Council. The proposed amendment would eliminate the need for a Commission and Council review for future development plans and would allow administrative-only review. While an administrative review is appropriate for minor changes within the existing development plans and for row homes, a more-comprehensive review, including approval by the Plan and Zoning Commission, is necessary for larger mixed-use and multi-family residential developments. The PUD is well-established to allow developments such as row homes. However, there is some ambiguity relating to larger mixed-use and multi-family buildings which might be potentially sited in the southern portion of the PUD. Staff feels a public process is reasonably necessary to allow comprehensive review of those future development plans and other larger, mixed-use, and multiple-household residential buildings.
- 4. Preliminary Plat: The proposed preliminary plat would involve the creation and extension of public and private streets to serve the development. As an infill, Downtown site, the street layouts (both public and private) are proposed to complement the City street grid (in terms of both layout and construction) that already exists in this area. Murphy Street and Grays Parkway are proposed to extend to the west, with additional westward extensions of already-existing east-west private streets. A new segment of Southwest 13<sup>th</sup> Street is proposed to be constructed from Tuttle Street to Grays Parkway. Additional east-west private streets are proposed in the southern portion of the development.

65 one-household lots would be created for clustered, rowhome-style development. Additionally, larger lots would be created for a neighborhood "clubhouse" building and open space, as well as a lot that would contain (2) 3-story residential buildings for a total of 84 dwelling units.

All new streets would be constructed with urban cross-sections generally consistent with the construction of streets within the Gray's Station area and overall Downtown.

Public utilities (sanitary sewer, water service) are proposed to be extended both within public rights-of-way and within private streets. Public storm sewer is also proposed within the development, and the area's overall stormwater management has been contemplated and accounted for with the existing Gray's Station city stormwater facility that sits to the south of this development area.

On-street and off-street pedestrian connections are proposed that would provide linkages both within this development, as well as with the Gray's Station Trail to the south and the recently-platted area to the east. The Tuttle Street Cycle Track project is proposed to be extended through the northern border of this development area. A pedestrian "Paseo" is proposed to be extended from the east and bisect the northern half of the development.

5. Development Plan – "Gray's Station Telus Condos": The Telus condos development plan consists of (2) 3-story residential buildings that would contain 84 dwelling units, as well three standalone garage buildings for motor vehicle parking.

The northern building ("Building 1") is proposed to frame the corner of Tuttle and Southwest 13<sup>th</sup> Streets, with the southern building ("Building 2") proposed to frame the corner of Murphy and Southwest 13<sup>th</sup> Streets. The aforementioned Paseo is proposed between the two buildings before intersecting with Southwest 13<sup>th</sup> Street. A motor vehicle parking area would sit behind the proposed residential buildings. A total of 137 motor vehicle parking spaces (53 uncovered, 84 in garages) are proposed. 20 bicycle parking spaces are proposed adjacent to the Paseo in between the residential buildings.

Building and site design is required to conform to the design criteria set forth in the Gray's Station PUD, specifically the criteria for "High Density Residential" buildings. The buildings are proposed to be clad in a mix of brick, concrete masonry units, fiber cement board, and architectural metal paneling in a manner consistent with the material palette stipulated within the PUD Conceptual Plan. Buildings are proposed to sit abutting street-facing lot lines, with street-facing entrances. Proposed floor plans demonstrate a stacking action amongst the units, with ground floor units opening to the street, and upper-floor units with street- or internal-facing balconies.

6. Development Plan – "Gray's Station Plat 5 Row Homes and Clubhouse": The development plan for the row homes and clubhouse demonstrates 17 individual clusters of 3-5 row homes, as well as a larger area within the southern portion of the development area for the clubhouse and outdoor recreation areas. Each rowhome would sit on its own lot.

Row homes are proposed to be oriented toward either a public street or a designated pedestrian way. Rear-loading garages for motor vehicle parking are proposed for each rowhome. These garages would have space for up to 2 vehicles and are proposed to be accessed from the development's private drives that would function as alleys. Additional motor vehicle parking facilities are proposed to be either on street in a parallel fashion or off of a private drive directly abutting the clubhouse/outdoor recreation area. 20 bicycle parking spaces are demonstrated in a clumped fashion oriented around the outdoor recreation area.

The outdoor recreation area is proposed to consist of a swimming pool, dog park, pickleball courts, landscaping arrangements, and other unprogrammed open space. The clubhouse is designed as a flexible, general-use entertainment space that would open up to the pool area.

Building and individual site design is required to conform to the design criteria set forth in the Gray's Station PUD, specifically the criteria for "Low-Medium Residential" buildings. With the exception of the clubhouse, all buildings that are a part of this development plan are proposed to be at least 2 stories. Variations of 5 different rowhome "product types" are proposed to be placed in clusters throughout the area of this development plan. These product types differ in their building heights, exterior façade materials mixes, color palettes, entryway configurations, and proposed floor plans. Similar to the condo buildings, a mix of fiber cement board paneling, fiber cement board lap siding, architectural metal paneling, brick, stone, and finished concrete surfaces are proposed for the exterior of the row homes. Material placement and percentages differ by specific product type. Individual townhouse clusters are positioned between approximately 5 to 12 feet from the edges of streets or other pedestrian ways. Row homes would contain stoops/porches that would orient toward their respective streets/pedestrian ways.

## SUMMARY OF DISCUSSION

Nick Tarpey presented staff report and recommendation.

<u>Chris Draper</u> asked how large a project would need to be before it would come before the commission if the staff recommendation is adopted.

<u>Nick Tarpey</u> stated multi-family or mixed-use projects. Any one household residential project would be administratively reviewed.

<u>Chris Draper</u> asked if there are any future concerns with connectivity to broadband.

<u>Jason Van Essen</u> stated the question of broadband is outside the scope of this PUD. Amendments before the commission would not have an impact.

<u>Will Page</u> asked if the provision "to allow administrative review of future development site plans in lieu of public review by the Plan and Zoning Commission and City Council" is applicable to this project only.

<u>Jason Van Essen</u> stated there is an understood development pattern for the rowhomes and that staff supports reviewing those administratively. Other new project types should have a public hearing, but staff believes that could be limited to just the Commission, eliminating the need to go before the City Council. These amendments would take effect for future projects.

<u>Johnny Alcivar</u> asked if there was a threshold for rowhome development being administratively reviewed.

<u>Jason Van Essen</u> stated if the staff recommendation is adopted, rowhome development would only be reviewed administratively.

<u>Chris Draper</u> asked if there were thoughts of how different a rowhome development would need to be before its reviewed publicly.

<u>Jason Van Essen</u> stated within the PUD, the developer has created several different designs. City staff feels comfortable reviewing proposed changes given the existing standards within the PUD and past negotiations on previous iterations.

<u>Carol Maher</u> asked if that would give city staff the ability to approve type 2 deign alternatives.

<u>Jason Van Essen</u> stated no, the development will need to match the standards within the PUD. If city staff and the developer disagreed on those standards, it would come before the commission.

<u>Dan Drendel</u> asked if it would be developed under the same PUD if another developer bought out future phases.

<u>Jason Van Essen</u> stated it is possible for another builder to follow the standards within the current PUD. If they wanted to go a different direction, amendments to the PUD would be needed to accommodate new designs.

Chris Draper asked if the existing powerlines would be undergrounded.

<u>Jason Van Essen</u> stated there are a few major lines that will remain.

<u>Caleb Smith</u>, Hubbell Realty Company, 6900 Westown Parkway, WDM stated after a simple restriping plan for the LINC, they thought it would make sense to suggest removing the clause that requires review by the Plan and Zoning Commission and City Council. City staff has come forward with a reasonable approach given the size, style and scope of the townhomes have been well established. It does make sense for the commission to review multi-family projects due to the variety they will have. The overhead utility line is a massive transmission line that would be a multi-million dollar project and something Mid-American Energy isn't supportive of. These plans do include utility easement corridors that will provide all units with telecom communication.

<u>Will Page</u> asked if they could explain their thoughts of darker colors being more appropriate for urban settings.

<u>Caleb Smith</u> stated they learned a lot during the first phase of this development and noticed those darker colors sold better. They also have a network of builders across the country that allows them to see these types of trends.

<u>Carol Maher</u> asked if these are all rental units.

Calen Smith stated there are no rental properties in this phase of the project.

<u>Carol Maher</u> asked about parking around the multi-family development.

Ryan Hardisty, Civil Design Advantage, 4121 NW Urbandale Drive, Urbandale, IA stated the TELUS project has 84 total units with 137 parking spaces. There are 84 total garages with a few being detached.

<u>Carol Maher</u> asked why the parking ratio is more than 1 to 1.

Ryan Hardisty stated given the success of the LINC project, parking issues started to occur once the building was fully rented. Based on those issues, they revamped parking for TELUS.

Carol Maher asked if a parking space is included with purchase of a unit.

<u>Michael Bialas</u>, Hubbell Realty Company, 6900 Westown Parkway, WDM stated the parking spaces and garages will be sold separately. If they are not sold, those spaces would be turned over to the association.

Carol Maher asked if they would offer indoor bike storage.

<u>Michael Bialas</u> stated that is something they are exploring. If all the garages are not sold, they would likely convert one to bike storage.

<u>Carol Maher</u> stated they are only focused on how to fit more cars, instead of encouraging other means of transportation. They should be more forward thinking and include adequate bike parking and EV charging stations.

<u>Emily Webb</u> stated she understands the need for more parking. She lives in an urban rowhouse setting and just having a garage makes it challenging for others to visit you.

<u>Justyn Lewis</u> stated there are parking issues around this area, but he would like to see this development promote bicycling and walkability.

Ryan Hardisty stated they are providing 20 bike parking spaces at the main entrance.

Justyn Lewis asked if that's inside the building.

Ryan Hardisty stated they're exterior, located off SW 13th Street.

Will Page asked if they agree with staff recommendations.

Caleb Smith stated yes.

## **CHAIRPERSON OPENED THE PUBLIC HEARING**

<u>Troy Hall</u>, 2530 University Avenue stated he is generally supportive of this development and would like to continue seeing densification of downtown. He would encourage the developer to embrace architectural diversity and encourage different means of transportation.

## CHAIRPERSON CLOSED THE PUBLIC HEARING

<u>Chris Draper</u> stated he hopes we aren't straying away from the underlying strategies within tax abatement that would reduce parking ratios.

## **COMMISSION ACTION:**

<u>Will Page</u> made a motion for approval of the proposed Preliminary Plat "Gray's Station Plat 5," subject to compliance with all administrative review comments.

Motion passed: 8-1-1

Respectfully submitted,

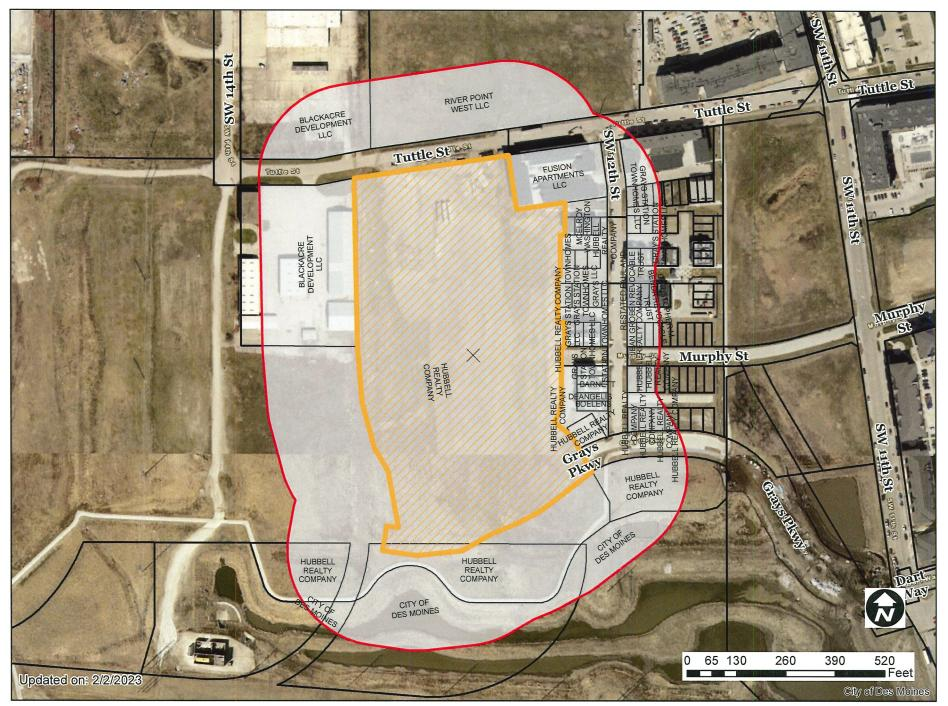
Jason Van Essen, AICP

Jula Com

Planning & Urban Design Administrator

JMV:tjh





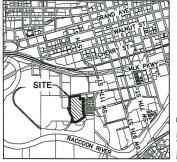
(3)

## PRELIMINARY PLAT / DEVELOPMENT PLAN FOR:

# **GRAY'S STATION PLAT 5**

## DES MOINES, IOWA

VICINITY MAP



DES MOINES, IOWA

**OWNER** 

HRC NFS I LLC 6900 WESTOWN PKWY WEST DES MOINES, IA 50266

#### APPLICANT

HUBBELL REALTY COMPANY 6900 WESTOWN PKWY WEST DES MOINES, IA 50266 CONTACT: CALEB SMITH PH. (515) 243-3228

#### **ENGINEER**

CIVIL DESIGN ADVANTAGE
4121 NW URBANDALE DRIVE
URBANDALE, IA 50322
CONTACT: RYAN HARDISTY
EMAIL RYANHOCDA—ENG.COM PH. (515) 369-4400

#### SURVEYOR

CIVIL DESIGN ADVANTAGE, LLC 4121 NW URBANDALE DRIVE URBANDALE, IA 50322 CONTACT: CHARLIE MCGLOTHLEN EMAIL: CHARLIEM CODA - ENG. COM

#### DATE OF SURVEY

08/05/2022

#### **BENCHMARKS**

- CITY BENCHMARK #725: BRASS CAP IN THE NORTHEAST TRAFFIC SIGNAL BASE AT THE SOUTHWEST CORNER OF MARTIN LUTHER KING DRIVE AND SOUTHWEST 11TH STREET. ELEVATION=28.81
- CITY BENCHMARK #5581: BRASS TABLET IN THE CONCRETE WALL 43.6 FEET WEST OF THE EAST FACE NEAR THE SANITARY SEWER PUMP STATION. ELEVATION-25.48

#### SUBMITTAL DATES

#### LEGAL DESCRIPTION

A PART OF LOTS 6, 7, AND 9 CENTRAL DES MOINES INDUSTRIAL PARK AND A PART OF PARCEL '2019—146' OF SAID LOTS 6, 7, AND 9, AS SHOWN ON THE PLAT OF SURVEY RECORDED IN BOOK 17973. PAGE 735, BOTH OFFICIAL PLATS IN THE CITY OF DES MOINES, POLK COUNTY, IONA AND MORE PARTICULARLY DESCRIBED AS FOLLOWS:

PLAT 2, AN OFFICIAL PLAT; THENCE SOUTH 08'20'42" EAST ALONG THE WEST LINE OF SAID LOT 12, A DISTANCE OF 145.50 FEET TO THE THE WEST LINE OF SAID LOT 12, A DISTANCE OF 148.50 FEET TO THE SOUTHMEST CONNER OF SAID LOT 12, THENCE NORTH BIT3916 FEAT ALONG THE SOUTHMEST CONNER OF SAID LOT 12, A DISTANCE OF 128.11 FEET TO THE NORTHHEST CONNER OF OUTLOT Y, SAID CRAYS ALONG THE NORTHHEST CONNER OF OUTLOT Y, SAID CRAYS STATION PLAT 3, A DISTANCE OF SAID OUTLOT Y AND THE MESTERLY LINE OF SAID CHAPTER OUTLOTH SAID SAID MESTERLY LINE OF SAID CRAYS STATION PLAT 3, A DISTANCE OF LITTY THE THENCE SOUTH BOTTOM SAID MESTERLY LINE. SOUTH OOTH 40° EAST CONTHURN ALONG SAID MESTERLY LINE. THENCE SOUTH SOUTH OOTH 40° EAST CONTHURN ALONG SAID MESTERLY LINE. SOUTH OOTH 40° EAST CONTHURN ALONG SAID MESTERLY LINE. SOUTH OOTH 40° EAST CONTHURN ALONG SAID MESTERLY LINE. SOUTH OOTH 40° EAST CONTHURN ALONG SAID MESTERLY LINE. SOUTH OOTH 40° EAST CONTHURN ALONG SAID MESTERLY LINE. SOUTH OOTH 40° EAST CONTHURN ALONG SAID MESTERLY LINE. SOUTH OOTH 40° EAST CONTHURN ALONG SAID MESTERLY LINE. SOUTH OOTH 40° EAST CONTHURN ALONG SAID MESTERLY LINE. OF SAID MESTERLY LINE. GRAY'S STATION PLAT 4, AN OFFICIAL PLAT, 122.09 FEET; THENCE NORTH 89'58'20" EAST CONTINUING ALONG SAID WESTERLY LINE OF SAID GRAY'S STATION PLAT 4. A DISTANCE OF 17.61 FEET: THENCE SOUTH 00'01'40" EAST CONTINUING ALONG SAID WESTERLY LINE, 63.00 FEET: THENCE SOUTH 89'58'20" WEST CONTINUING ALONG SAID 8.3.00 FEET, THENCE SOUTH 8978/20" WEST CONTINUING ALONG SAID WESTERLY LIBE, 611 FEET, THENCE SOUTH 0007140" EASTER WESTERLY LIBE, 611 FEET, THENCE SOUTH 0007140" EASTER SOUTHERLY CONTINUING ALONG SAID WESTERLY LINE: AND A CURVE CONCAVE WESTERLY WHOSE RADIUS IS 80.00 FEET, WHOSE AND IS 18 80.00 FEET, WHOSE CHOTO BEARS SOUTH 2009/19" WEST, 55.20 FEET, THENCE SOUTH 4939/4" FAST CONTINUING WEST, 55.20 FEET; THENCE SOUTH 40°30'41" EAST CONTINUING ALONG SAUD WESTERLY LINE, GLOOP FEET; THENCE SOUTH 29°22'20'50' CONTINUING WESTERLY CONNER OF STREET LOT 'A', SAUD GRAY'S STATION FLAT 4; THENCE SOUTHWESTERLY ALONG A CUINCE CONCEASE OF SET, WHOSE AND CHARLES STATION SOUTHWESTERLY ALONG A CUINCE CONCEASE OF SET, WHOSE AND LINCH SUPPLY ALONG A CUINCE CONCEASE OF SET, WHOSE AND LINCH SUPPLY ALONG A CURVE CONCAVE NORTHERLY WHOSE RADIUS IS SET, OF SET AND WHOSE AND LENGTH IS 30°22,1" FEET AND WHOSE SET AND WHOSE AND LENGTH IS 30°22,1" FEET AND WHOSE 368.00 FEET, WHOSE ARC LENGTH IS 302.72 FEET AND WHOSE CHOOLING BEARS SOLIT! 7757-74" WEST, 294.20 FEET, THENCE CHOOLING THE CONTROL OF THE CONTROL WESTERLY WHOSE RADIUS 224.00 FEET, WHOSE ARC LENGTH IS 137.4 FEET AND WHOSE CHORD BEARS NORTH 16750" OF LONGAY REASTS AFTER THE NAME OF CASALUP FER, WHOSE ARE NOT WEST, 123-6 FEET, THENCE NORTH JASSA'S PEST, ASJA'S FEET THENCE NORTH JASSA'S PEST, ASJA'S FEET THENCE NORTHERLY ALONG A CURVE CONCAVE EASTERLY WHOSE AROURS IS 27-60.0 FEET, WHOSE ARE LEIGHT IS 161-0.3 FEET AND WHOSE CHORD BEARS NORTH 16'SG'O' WEST, 159-52 FEET, THENCE NORTH 00'40'42' EAST, 52.00 FEET TO THE SOUTH LIE OF LOT 8, SAID CENTRAL DES MONERS MOUSTRIAL PARK, SOUTH LIE OF LOT 8, SAID CENTRAL DES MONERS MOUSTRIAL PARK, TO THE SOUTHEAST CONNER OF SAID LOT 8, THENCE NORTH COOTON'S TO SAID LOT 8. THENCE NORTH CONTROL OF SAID LOT 8, A DISTANCE OF SAID LOT 9, A SAID BENCE A POINT ON THE SOUTHERY CONNER OF SAID LOT 9, A SAID BENCE A POINT ON THE SOUTHERY CONNER OF SAID LOT 9, A SAID BENCE A POINT ON THE SOUTHERY CONNER OF SAID LOT 9 WAY, THENCE NORTH BITO'49'

THE POINT OF BEGINNING AND CONTAINING 11.47 ACRES (499.715 THE PROPERTY IS SUBJECT TO ANY AND ALL EASEMENTS OF RECORD.

GRAY'S STATION PUD - ZON2017-00087

#### EXISTING/ PROPOSED USE

EXISTING USE: UNDEVELOPED PROPOSED USE: RESIDENTIAL

## TAX ABATEMENT - SUSTAINABILITY

- BIKE RACKS FOR PUBLIC USE THAT PROVIDE A MINIMUM OF 10% OF THE AUTOMOBILE PARKING PROVIDED.
   50% INCREASE IN REQUIRED LANDSCAPING.
   RIMMARY ENTRY WITHIN IA MILE OF A DART TRANSIT STOP.
   REDEVELOPMENT OF A PREVIOUSLY DEVELOPED SITE.

#### INDEX OF SHEETS

NO. DESCRIPTION COVER SHEET CO 1

TOPOGRAPHIC SURVEY / DEMOLITION PLAN

DIMENSION PLAN C2.0-2.4

C3.0-3.5 GRADING PLAN C4.0-4.4 UTILITY PLAN

C5.1-5.2 DETAILS

1 04 01-1 04 05

1 02 01-1 02 05 RDG LANDSCAPE PLAN (SITE LAYOUT PLAN)

RDG LANDSCAPE PLAN (SITE PLANTING PLAN) RDG LANDSCAPE PLAN (DETAILS)

#### DEVELOPMENT SUMMARY

TOTAL SITE AREA: 11.47 ACRES (499.715 SF)

EXISTING IMPERVIOUS AREA: 0.00 ACRES (0 SF)

OPEN SPACE CALCULATION: TOTAL SITE: BUILDINGS STREETS DRIVEWAYS = 499,715 SF (11.47 AC.) - 84,115 SF - 95,864 SF - 12,745 SF

282.622 SF (56.6%) OPEN SPACE PROVIDED

## NOTES

- ALL PUBLIC IMPROVERDITS, INCLUDING SPOT ELEVATIONS, ARE SHOWN FOR REFERENCE ONLY, REZER TO THE SEPARATE PRIVATE CONSTRUCTION CONTRACT DOCUMENTS FOR PUBLIC IMPROVEMENT FLANS. IF THERE ARE ANY DISCREPANCES BETWEEN THE DEVELOPMENT THAN AND THE PUBLIC IMPROVEMENT FLANS THE CHALLED PUBLIC IMPROVEMENT PLANS SHALL GOVERN.
- xxxxTHIS PROJECT IS ELIGIBLE FOR TAX ABATEMENT IN ACCORDANCE WITH THE URBAN RENEWAL DEVELOPMENT AGREEMENT SECTION 5.02 (BK16629 PG251—288),xxxx

#### UTILITY WARNING

ANY UTLINES SHOM HAVE BEEN LOCATED FROM FIELD SURVEY AND RECORDS OBTANDED BY THIS SURVEYOR HAVE SURVEYOR MADE SOURCED REPORTED HAVE THE SHOWN COMPRISE ALL THE UTLINES IN THE AREA, ETHER IN SERVICE OR ABANDONED. THE SURVEYOR FURTHER DOES NOT WARRANT THAT THE UTLINES SHOWN ARE IN THE EXACT LOCATION SHOWN.

### GENERAL LEGEND

PROPOSED PROPERTY BOUNDAR' CENTER LINE RIGHT OF WAY BUILDING SETBACK PERMANENT EASEMENT TEMPORARY EASEMENT TYPE SW-501 STORM INTAKE TYPE SW-502 STORM INTAKE TYPE SW-503 STORM INTAKE TYPE SW-505 STORM INTAKE TYPE SW-506 STORM INTAKE TYPE SW-512 STORM INTAKE

FLARED END SECTION TYPE SW-301 SANITARY MANHOLE STORM /SANITARY CLEANOUT

WATER VALVE FIRE HYDRANT ASSEMBLY DETECTABLE WARNING PANEL

WATER CURB STOP SANITARY SEWER SANITARY SERVICE STORM SEWER STORM SERVICE

SAWCUT (FULL DEPTH) SILT FENCE

-----R/W-----Suit

Pendel ST

ST TYPE SW-513 STORM INTAKE 6 ST

WATERMAIN WITH SIZE WATER SERVICE

MINIMUM PROTECTION ELEVATION

#### FYISTING SANITARY MANHOLE WATER VALVE BOX

FIRE HYDRANT WATER CURB STOP WELL 0 STORM SEWER MANHOLE 1 STORM SEWER SINGLE INTAKE STORM SEWER DOUBLE INTAKE BOXO FLARED FND SECTION DECIDUOUS TREE CONIFEROUS TREE CONIFEROUS SHRUB ELECTRIC POWER POLE :0: GUY ANCHOR POWER POLE W/ TRANSFORMER 4 UTILITY POLE W/ LIGHT ELECTRIC BOX ELECTRIC MANHOLE OR VAULT Ē TRAFFIC SIGN TELEPHONE JUNCTION BOX TELEPHONE MANHOLE/VAULT 1 TELEPHONE POLE GAS VALVE BOX CABLE TV JUNCTION BOX [14] <u>⊙</u> CABLE TV MANHOLE/VAULT MAIL BOX RENCHMARK SOIL BORING UNDERGROUND TV CABLE GAS MAIN ------FIBER OPTIC \_\_\_\_\_\_\_\_

UNDERGROUND TELEPHONE

UNDERGROUND ELECTRIC FIFI D TILF SANITARY SEWER W/ SIZE STORM SEWER W/ SIZE

--r---r------w--

-----

SIOWA ONE CALL 1-800-292-8989



## CIVIL DESIGN ADVANTAGE

4121 NW URBANDALE DRIVE, URBANDALE, IA 50322 PH: (515) 369-4400 PROJECT NO. 2202.113

THE PROJECT REQUIRES AN IOWA MIPRES PERMIT IZ AND OTTO OF DESIGNED ADMANTACE WILL PROVIDE THE PERMITS AND THE INITIAL STORM WATER POLLUTION PREVENTION PLAN (GWMPP) FOR THE CONTRACTORS USE DURING CONSTRUCTION. THE CONTRACTOR SHALL BE RESPONSIBLE FOR UPDATING THE SWIPP PROGRAMOTIC CONSTRUCTION. AND MEETING LOCAL, STATE AND FEDERAL PROGRAMOTIC CONSTRUCTION AND MEETING LOCAL, STATE AND FEDERAL CONTROL OF THE PROGRAMOTIC CONSTRUCTION AND MEETING LOCAL, STATE AND FEDERAL CONTROL OF THE PROGRAMOTIC CONSTRUCTION AND MEETING LOCAL, STATE AND FEDERAL CONTROL OF THE PROGRAMOTIC CONSTRUCTION AND MEETING LOCAL, STATE AND FEDERAL CONTROL OF THE PROGRAMMENT OF THE P

PUBLIC RIGHTS-OF-WAY ACCESSIBILITY GUIDELINES (PROWAG) AND ALL CITY SUPPLEMENTALS, IF APPLICABLE, SHALL APPLY TO ALL WORK ON

#### PRELIMINARY PLAT APPROVAL:

APPROVED □ APPROVED WITH CONDITIONS – SEE EXHIBIT "A"

IN ACCORDANCE WITH CHAPTER 106, DES MOINES MUNICIPAL CODE, AS AMENDE

DEVELOPMENT SERVICES DIRECTOR

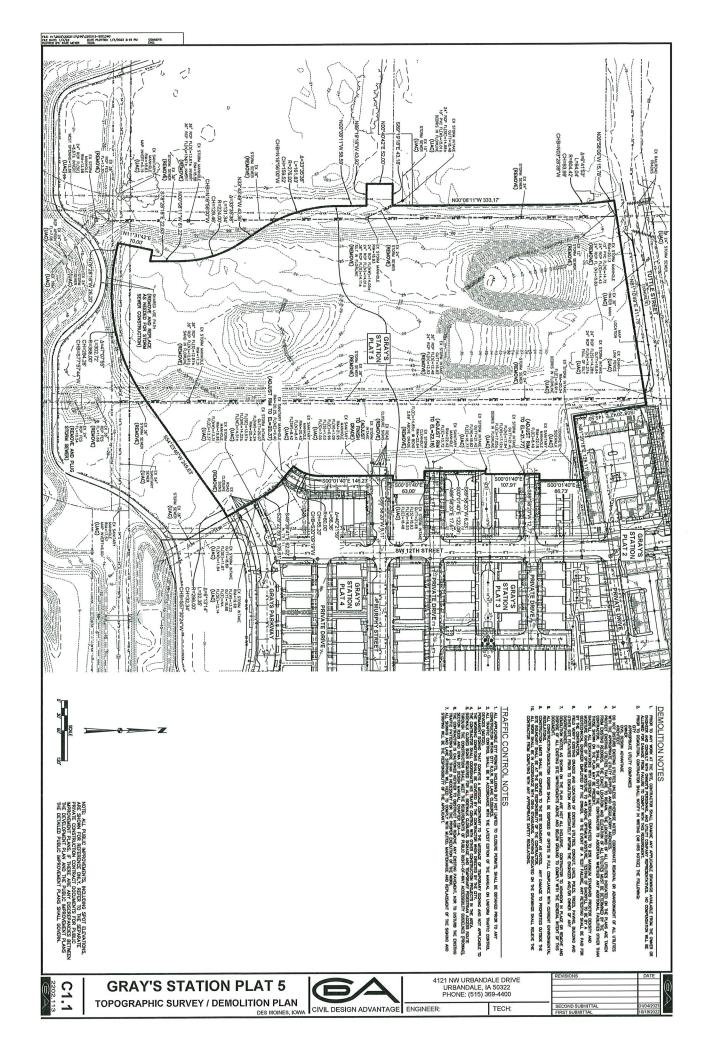


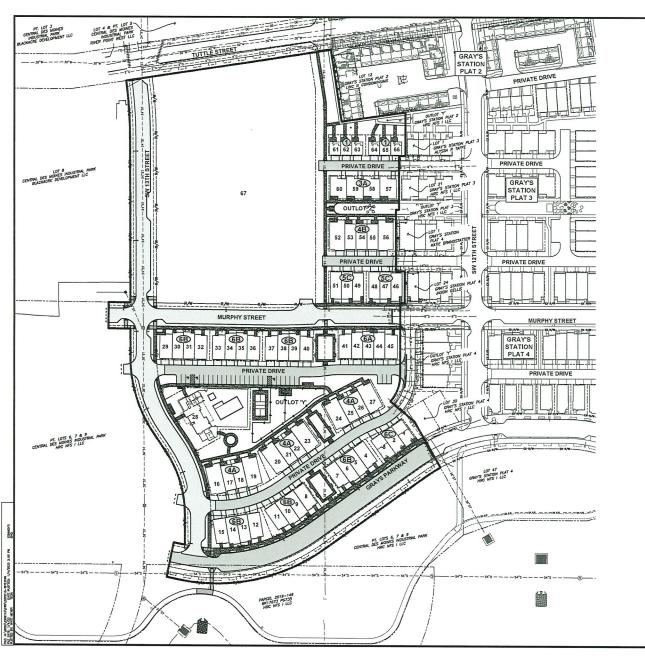
C SERIES SHEETS

SITE PLAN APPROVAL

☐ APPROVED WITH CONDITIONS - SEE EXHIBIT "A"

CHANGES TO THIS PLAN UNLESS APPROVED IN WRITING FROM THE DEVELOPMENT SERVICES DIRECTOR





GRAY'S STATION TOWNHOME PRODUCT LIST					
PLAT PRODUCT NUMBER		PRODUCT DESCRIPTION			
5	1 (LOTS 61-66)	PRODUCT 1 - 3 UNITS			
5	3A (LOTS 57-60)	PRODUCT 3A - 4 UNITS			
5	4A (LOTS 16-27)	PRODUCT 4A - 4 UNITS			
5	4B (LOTS 52-56)	PRODUCT 4B - 5 UNITS			
5	5C (LOTS 46-51)	PRODUCT 5C - 3 UNITS			
5	6A (LOTS 41-45)	PRODUCT 6A - 5 UNITS			
5	6B (LOTS 4-15, 29-40)	PRODUCT 6B - 4 UNITS			
5	6C (LOTS 1-3)	PRODUCT 6C - 3 UNITS			

= PRODUCT NUMBER

GRAY'S STATION TOWNHOME PRODUCT COLOR PACKAGE						
PLAT	PRODUCT NUMBER	LOT NUMBERS	COLOR PACKAGE NUMBER			
5	1	61-63	1			
5	1	64-66	1			
5	3A	57-60	1			
5	4A	16-19	2			
5	4A	20-23	1			
5	4A	24-27	2			
5	48	52-56	2			
5	5C	46-48	1			
5	5C	49-51	1			
5	6A	41-45	1			
5	6B	4-7	3			
5	6B	8-11	1			
5	6B	12-15	3			
5	6B	29-32	3			
5	6B	33-36	2			
5	6B	37-40	3			
5	6C	1-3	2			

X = PRODUCT NUMBER

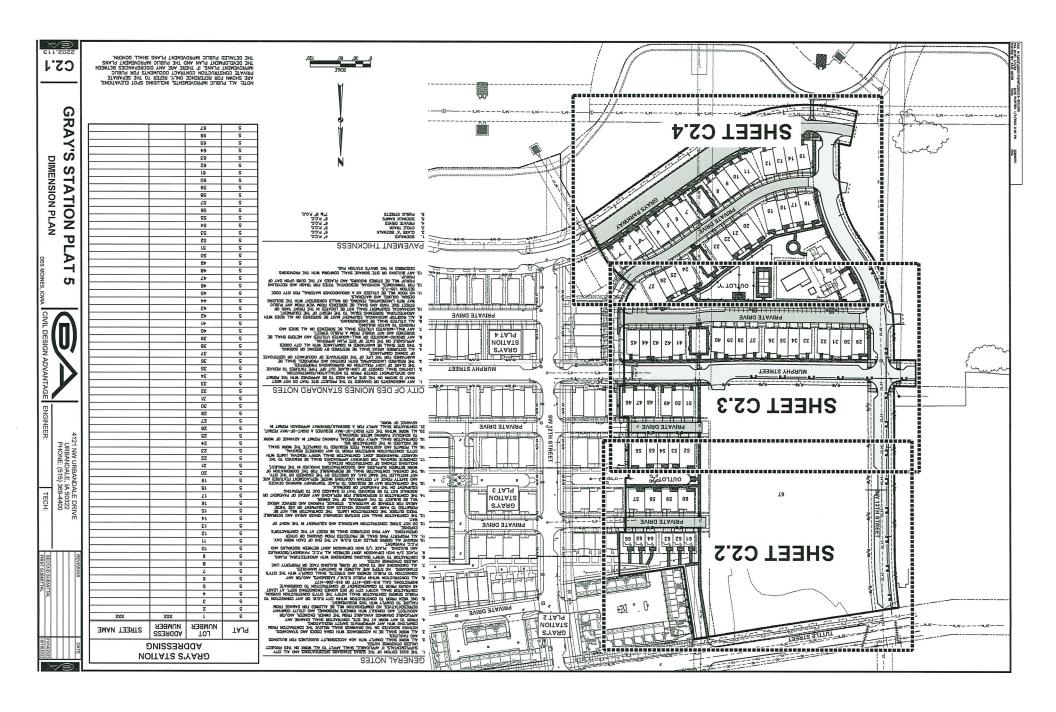


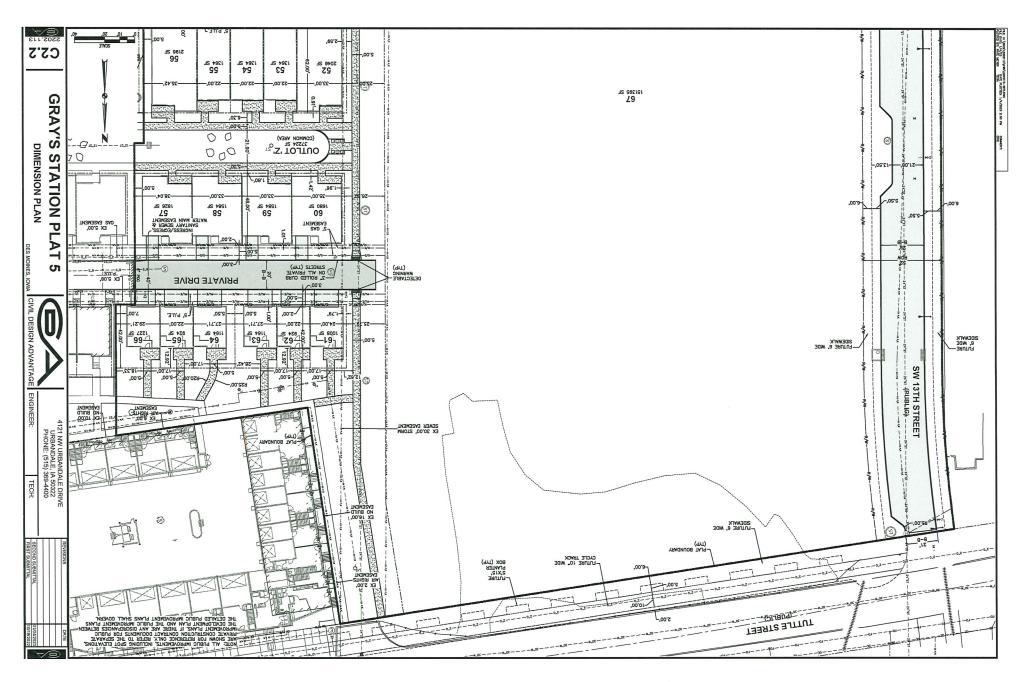
NOTE: ALL PUBLIC LIMPROVEMENTS, INCLUDING SPOT BE LEVATIONS, ARE SHOWN FOR REFERENCE ONLY, REPER TO THE SEPARATE PRIVATE CONSTRUCTION CONTRACT DOCUMENTS FOR FURTHER CONSTRUCTION CONTRACT DOCUMENTS FOR FURTHER CONSTRUCTION CONTRACT DOCUMENTS FOR FURTHER CONTRACT OF THE CONTRACT DATE OF THE CONTRACT PLANS. IF THERE ARE ANY DISCREPANCES BETWEEN THE DEVELOPMENT PLANS THE DETAILED PUBLIC IMPROVEMENT PLANS SHALL GOVERN.

4121 NW URBANDALE DRIVE URBANDALE, IA 50322 PHONE: (515) 369-4400

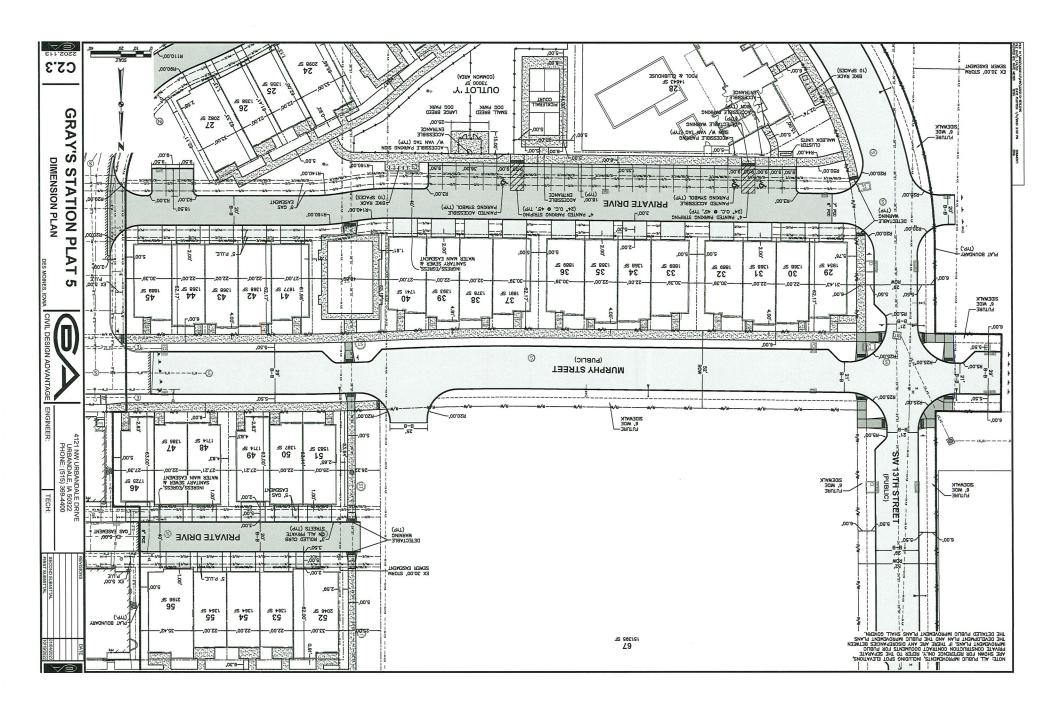
**GRAY'S STATION PLAT 5** OVERALL DIMENSION PLAN

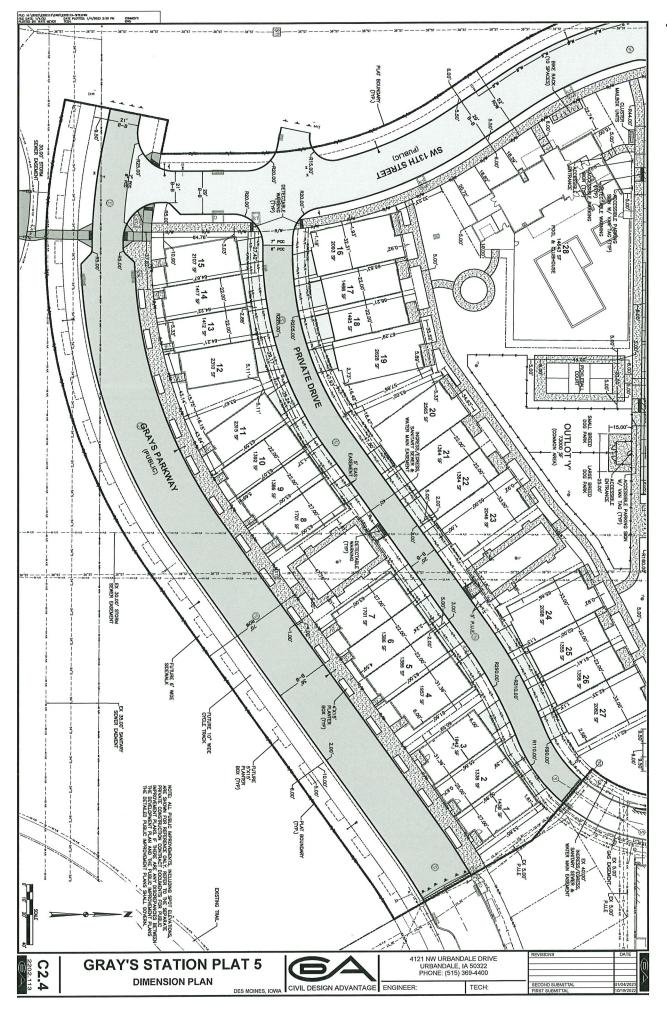
C2.0 2202.113

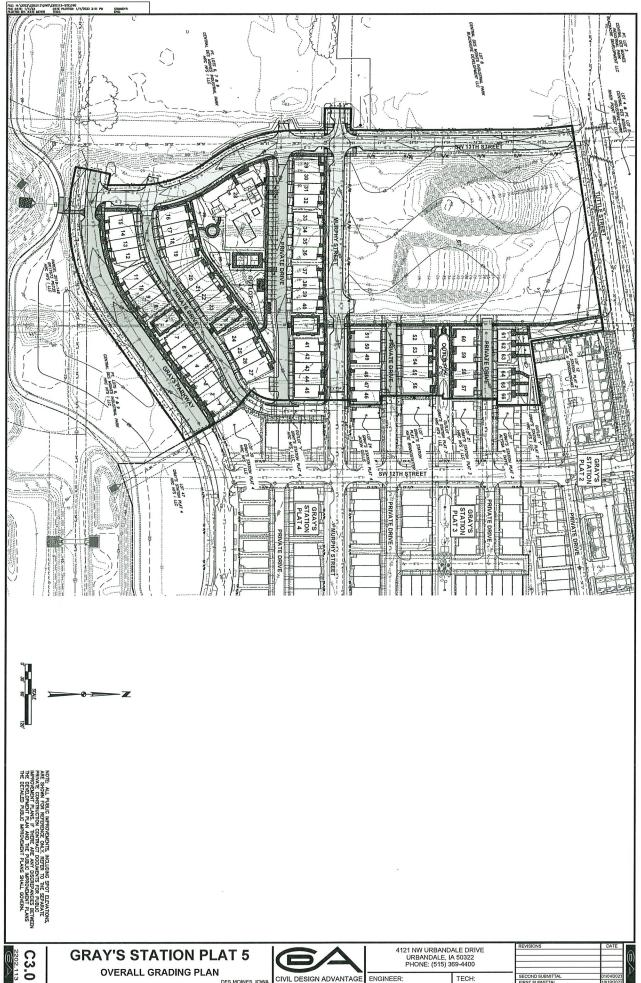




产至

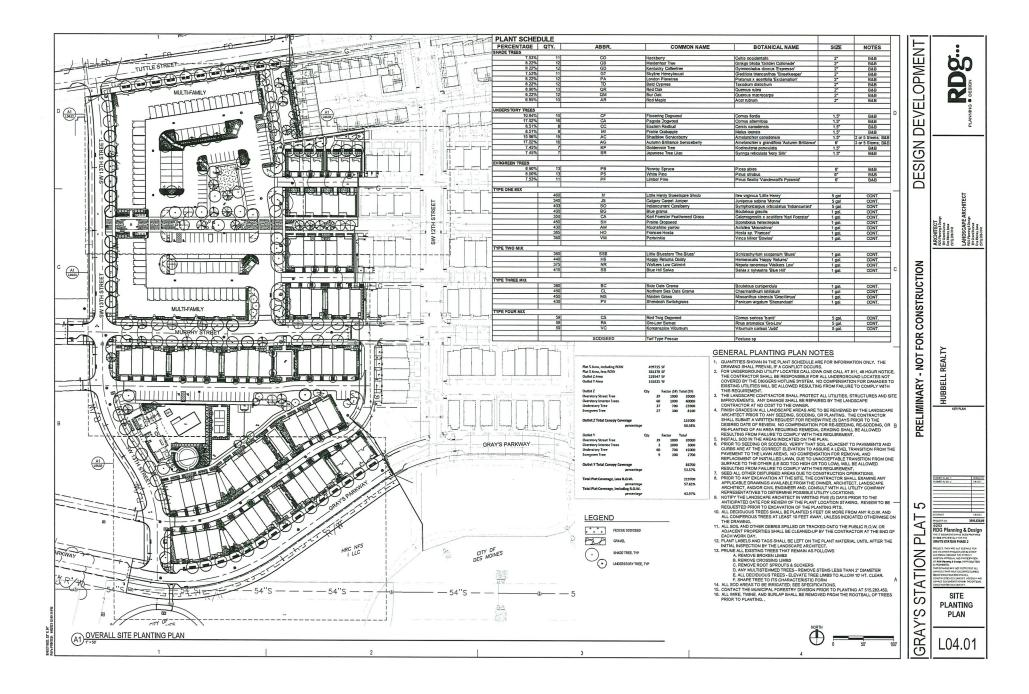


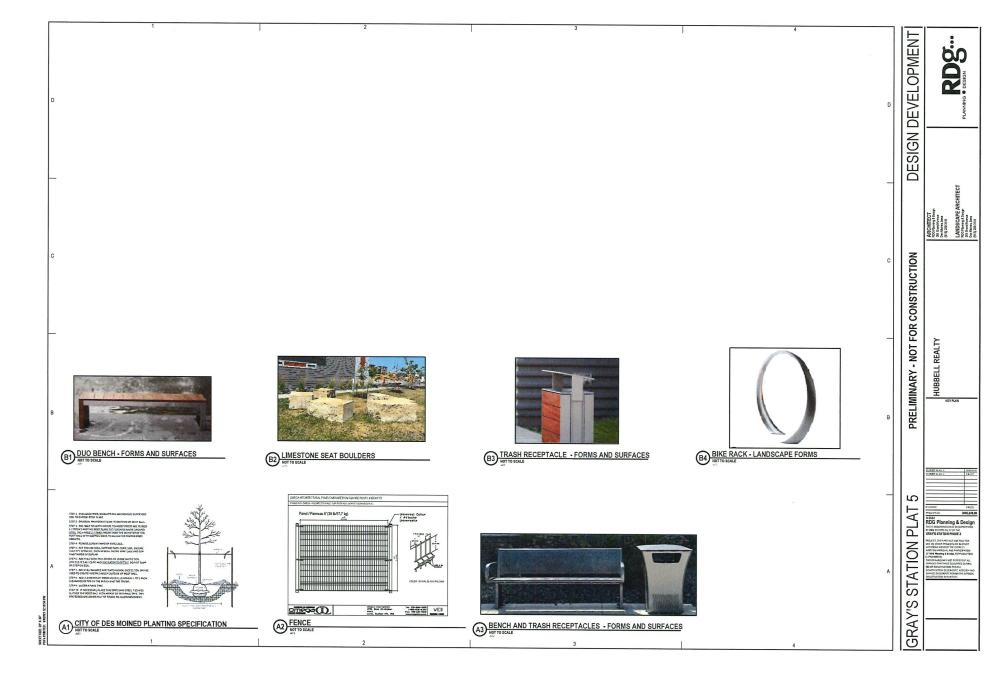




2202.113 HE TELVITED BRIEF INFLOORERSH, SAVIT GOLGEN.
HE EEECONGEL BY MAD LE FORTER INFLOORERSH LEVILED BRIEF GOLGENSTOLE LEVILED BRIEF GOLGENSTOLE FOR SAVIT GOLGENSTOLE BY AND ADDRESS VALVE STATE ORDERSH SOLE OF SAVIT GOLGENSTOLE BOR GORDING SOLE OF BRIEF SAVIE BELIEF OF SAVIE SAVIE GOLGENSTOLE BOR GOLGENSTOLE BY AND ADDRESS OF SAVIE GOLGENSTOLE BRIEF GOLGENSTOLE BRIEF GOLGENSTOLE BELIEF OF SAVIE GOLGENSTOLE BY AND ADDRESS OF SAVIE GOLGENSTOLE BRIEF GOLGENSTOLE BRIE C4.0 **GRAY'S STATION PLAT** OVERALL UTILITY PLAN CEATRAL DES MOUSTRALE LUCE | PARK PARK | PAR 5 ENING STAVING NOITATS 4 TAJ9 SYARD ADVANTAGE / WURPHY STREET ENGINEER: TA BNING E DRIVE 12 A BV AG STAVIAG 4121 NW URBANDALE DRIVE URBANDALE, IA 50322 PHONE: (515) 369-4400 S'YARD NOITATS E TAJ9 TECH: PRIVATE DRIVE STAJ9 NOITATS SYARD

はだ





产产