Roll Ca	II Nun	nber	- .		Agenda Item Number 46 A
Date Augu	st 8, 20	22			
		ABA?	ГЕМЕ	NT OF	PUBLIC NUISANCE AT 3305 6th AVENUE
representa	tives of	the Cit	y of D	es Moi	d at 3305 6 th Avenue, Des Moines, Iowa, was inspected by nes who determined that the main structure in its present to health and safety but is also a public nuisance; and
					mothy M. Taylor, was notified more than thirty days ago and as of this date has failed to abate the nuisance.
NOW THE MOINES,			IT RI	ESOLV	ED BY THE CITY COUNCIL OF THE CITY OF DES
of the East	t 50 feet he City	thereof	f, in TI Moines	REMON s, Polk	estate legally described as Lot 16 except the South 15 feet NT PLACE, an Official Plat, now included in and forming County, Iowa, and locally known as 3305 6 th Avenue, has noce;
a decree o nuisance, a	rdering as order	the aba	tement the ma	of the	ereby authorized to file an action in district court to obtain public nuisance, and should the owner(s) fail to abate the y be referred to the Department of Engineering which will ad remove said structure.
					Moved byto adopt. Second by
FORM AF Judy K. Pa			istant (_ City Att	torney
COUNCIL ACTION	YEAS	NAYS	PASS	ABSENT	CERTIFICATE
COWNIE BOESEN GATTO SHEUMAKER MANDELBAUM					I, Laura Baumgartner, City Clerk of said City hereby certify that at a meeting of the City Council of said City of Des Moines, held on the above date, among other proceedings the above was adopted.
VOSS					IN WITNESS WHEREOF, I have hereunto set my

above written.

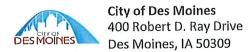
_ City Clerk

APPROVED

Mayor

TOTAL

MOTION CARRIED



Case Number: NUIS-2022-000090

Notice of Violation Case Type: Public Nuisance
Case Opened: 04/12/2022
Date of Notice: 06/08/2022
Date of Inspection: 03/01/2022

TIMOTHY M TAYLOR 2925 NE 53RD CT DES MOINES IA 50317

Address of Property:

3305 6TH AVE, DES MOINES IA 50313

Parcel Number:

792427276004

Legal Description:

-EX S 15F E 50F- LOT 16 TREMONT PLACE

Upon inspection of the property located at and locally knows as the Address of Property shown above, located in Des Moines, Iowa, ("Property"), there was/were found to be violation(s) of the Municipal Code of the City of Des Moines, Iowa. It has been determined from that inspection that the dwelling currently constitutes a danger to health and safety to the public and is a public nuisance.

We are notifying you that you have the time set out in this notice (below under "Compliance Due Date") to abate the following violation(s) and complete the required remedial action.

VIOLATION(S)

Violation	Corrective Action	Compliance Due Date
60-191 - Vacation and Abatement	MAIN STRUCTURE THROUGHOUT	07/22/2022
	Vacate the structure until nuisance has been abated and is no longer declared a public nuisance.	
60-192(12) - Dangerous Structure or	MAIN STRUCTURE THROUGHOUT	07/22/2022
Premise - Abandoned	Demolish the abandoned structure or premises, OR, repair, replace, or renovate the	
	abandoned building or structure to a state such that it is no longer a nuisance or hazard to the public.	
60-192(15) - Unsafe or dangerous structure	MAIN STRUCTURE THROUGHOUT	07/22/2022
	Repair or replace the unsafe or unlawful structure OR demolish the structure.	

Repair or replace walking surface of any aisle, passageway, stairway, exit, or other means of egress that is unsafe and does not provide safe and adequate means of egress.

Repair or replace any portion of a building, structure or appurtenance that has been damaged by fire, earthquake, wind, flood, deterioration, neglect, abandonment, vandalism or by any other cause to such an extent that it is likely to partially or completely collapse, or to become detached or dislodged.

*ALL ELECTRICAL, MECHANICAL, PLUMBING AND STUCTURAL COMPONENTS THROUGHOUT THE STRUCTURE ARE TO BE BROUGHT TO MINIMUM CODE REQUIREMENTS WITH NECESSARY PERMITS AS REQUIRED TO MEET THE CITY CODES.

*HAVE Α LICENSED **MECHANICAL** CONTRACTOR INSPECT THE **ENTIRE** MECHANICAL SYSTEM AND PROVIDE A COPY OF THE FINDING. REPAIR AND/OR REPLACE ALL DEFICIENT ELEMENTS OF THE MECHANICAL SYSTEM THROUGHOUT THE ENTIRE STRUCTURE. WORK MUST BE DONE BY Α LICENSED MECHANICAL CONTRACTOR.

*HAVE A LICENSED PLUMBING CONTRACTOR INSPECT THE ENTIRE PLUMBING SYSTEM AND PROVIDE A COPY OF THE FINDINGS. REPAIR AND/OR REPLACE ALL DEFICIENT ELEMENTS OF THE PLUMBING SYSTEM THROUGHOUT THE ENTIRE STRUCTURE. WORK MUST BE DONE BY A LICENSED PLUMBING CONTRACTOR.

*HAVE A LICENSED ELECTRICAL CONTRACTOR INSPECT THE ENTIRE ELECTRICAL SYSTEM AND PROVIDE A COPY OF THE FINDINGS. REPAIR AND/OR REPLACE ALL DEFICIENT ELEMENTS OF THE ELECTRICAL SYSTEM THROUGHOUT THE ENTIRE STRUCTURE. WORK MUST BE DONE BY A LICENSED ELECTRICAL CONTRACTOR.

*REPAIR AND REPLACE ANY AND ALL DAMAGED EXTERIOR DOORS AND WINDOWS.

*REPAIR AND REPLACE ANY AND ALL DAMAGED FLOORING THROUGHOUT THE STRUCTURE.

*OBTAIN FINAL ON PERMIT AND REPAIR OR REPLACE DAMAGE DECKING, RAILING, JOIST, BEAMS, HANDRAIL, AND STAIRS. PERMIT REQUIRED FOR REPLACEMENT OF ALL STRUCTURAL COMPONENTS.

*REPLACE ANY DAMAGED ROOFING MATERIAL. PER CITY CODE SHINGLES LIMITED TO ONE LAYER. ANY STRUCTURAL REPAIRS WILL REQUIRE A PERMIT

*REPLACE ALL DAMAGED ROOFING COMPONENTS BY OBTAINING A BUILDING PERMIT.

*REPAIR/REPLACE ANY BROKEN, MISSING, DAMAGED OR ROTTED SIDING. ANY REPAIRS TO THE STRUCTURE WILL REQUIRE A BUILDING PERMIT.

*UNABLE TO GAIN ACCESS INTO STRUCTURE, POSSIBLE MORE VIOLATIONS EXIST.

60-192(5) - Dangerous Structure or Premise - Dilapidated or Deteriorated

MAIN STRUCTURE THROUGHOUT

07/22/2022

Repair or replace the building or structure, or part of a structure which is likely to partially or completely collapse because of dilapidation, deterioration, decay, faulty construction, the removal of movement of some portion of the ground necessary for the support, or for any other reason, or some portion of the foundation or underpinning of the building or structure is likely to fail or give way.

60-192(6) - Dangerous Structure or Premise - Unsafe

MAIN STRUCTURE THROUGHOUT

07/22/2022

Vacate and secure any structure that is clearly unsafe for its use and occupancy, OR, demolish the structure after obtaining required permit, OR repair or replace the building or structure, or any portion thereof, that is clearly unsafe for its use and occupancy.

60-192(7) - Dangerous Structure or Premise - Attractive Nuisance, Harbor for Vagrants

MAIN STRUCTURE THROUGHOUT

07/22/2022

Vacate and secure the structure, OR, repair or replace the building or structure that is neglected, damaged, dilapidated, unsecured or abandoned so as to become an attractive nuisance to children, becomes a harbor for vagrants, criminals or immoral persons, or enables persons to resort to the building or structure for committing a nuisance or an unlawful act.

60-192(9) - Dangerous Structure or Premise - Unsanitary, Unfit for Habitation

MAIN STRUCTURE THROUGHOUT

07/22/2022

Vacate and secure the structure or premises, OR, repair, replace, and/or sanitize any

repair, replace, and/or sanitize any building or structure determined to be unsanitary, unfit for human habitation, or in such a condition that it is likely to cause sickness or disease.

60-194 - Defacing and Removing Placard

Replace or restore defaced or removed

07/22/2022

placard.

If not occupied, the structure is to remain vacant and unoccupied until occupancy is authorized by this office.

If the structure is occupied, it must be vacated immediately. If procedures to vacate the premises are not undertaken immediately upon receipt of this notice, and in no case later than seven (7) days, the City may seek a court order directing you to vacate the structure, pursuant to Section 60-191 and 60-192 of the Municipal Code of the City of Des Moines, lowa.

ALL ELECTRICAL, MECHANICAL, PLUMBING, AND STRUCTURAL COMPONENTS IN NEED OF REPLACEMENT OR REPAIR, ARE TO BE BROUGHT TO MINIMUM CODE REQUIREMENTS WITH NECESSARY PERMITS AS REQUIRED TO MEET CITY CODES. Should you have any questions regarding permits, contact the Permit and Development Center at (515) 283-4200. All work performed by a contractor or you must be completed in a workmanlike manner.

If you plan to renovate the structure and it has been vacant for over a year, there may be zoning issues, which may affect the renovation plans. Please contact the Development Zoning Division at (515) 283-4207 to determine if there is anything you should be aware of.

If you decide to demolish the building or take the structure down, you will need a demolition permit.

If you cannot renovate or demolish the structure, contact me to discuss allowing the City to remove the structure. There will be costs billed out to you and possibly a judgment. It may be cheaper for you to remove the structure yourself.

If you no longer own this property, please let us know.

Unpaid costs may be collected by personal judgment, collection, or assessment to be collected as a property tax.

Should you have any questions, feel free to call. I can usually be reached between 8:00 a.m. and 9:00 a.m., Monday through Friday.

Thank you for your help,

Respectfully,

NUIS-2022-000090

Page 5 of 6

Kevin Pyles
Neighborhood Inspector
Neighborhood Services
602 Robert D. Ray Drive, Des Moines, IA 50309
(515) 283-4122
KEPyles@dmgov.org

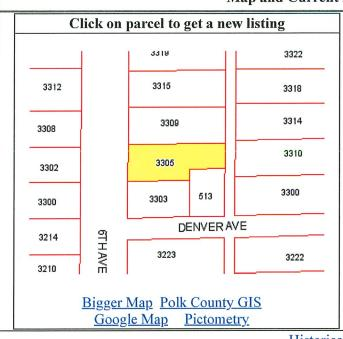
NUIS-2022-000090 Page 6 of 6


Polk County Assessor

111 Court Avenue #195 Des Moines, IA 50309-0904 (515) 286-3014 Fax (515) 286-3386 polkweb@assess.co.polk.ia.us

Location								
Address	3305 6TH AVE	9						
City	DES MOINES	Zip	50313	Jurisdiction	Des Moines			
District/Parcel	070/05084-000-000	Geoparcel	7924-27-276-004	Status	Active			
School	Des Moines	Nbhd/Pocket	DM82/Z	Tax Authority Group	DEM-C-DEM- 77131			
Submarket	Northwest Des Moines	Appraiser	Andrew Rand 515- 286-3368					

Map and Current Photos - 1 Record





Historical Photos

	Ownership - 1 Record						
Ownership	Num	Name	Recorded	Book/Page			
Title Holder	1	TAYLOR, TIMOTHY M	2019-12-26	<u>17643/3</u>			

Legal Description and Mailing Address

-EX S 15F E 50F- LOT 16 TREMONT PLACE

TIMOTHY TAYLOR 2925 NE 53RD CT DES MOINES, IA 50317-4953

Current Values

Type	Class	Kind	Land	Bldg	Total			
2022 Value	Residential	Full	\$18,900	\$7,500	\$26,400			
Market Adjusted Cost Report								
Zoning - 1 Record								

Zoning	Description		Assesse	or Zoning
NX1	NX1 Neighborhood Mix District		Resi	idential
City of Des M	oines Community Development Planning and Urho	an Design 5	15 283-4182	(2012-03-20)

.06 PIVI		Folk County Asse	,,,,,,,,,,,,,,,,,,,,,,,,,,,,,,,,,,,,,,,		
		Land			
Square Feet	6,100	Acres	0.140	Frontage	50.0
Depth	122.0	Topography	Normal	Shape	Rectangle
Vacancy	No	Unbuildable	No		
		Residences - 1 R	Record		
		Residence #1			
Occupancy	Single Family	Residence Type	1 Story	Building Style	Bungalow
Year Built	1919	Number Families	1	Grade	4+05
Condition	Very Poor	Total Square Foot Living Area		Main Living Area	1426
Basement Area	1378	Open Porch Area	154	Foundation	Brick
Exterior Wall Type	Asbestos	Roof Type	Gable	Roof Material	Asphalt Shingle
Heating	Gas Forced Air	Air Conditioning	0	Number Bathrooms	1
Bedrooms	4	Rooms	7		
	1 1	3	1 53 T		
		26 22 7 Porch	7		

Sales - 2 Records



Seller	Buyer	Sale Date	Sale Price	Instrument	Book/Page
KOTTOR SAIDU, SAHR	TAYLOR, TIMOTHY MICHAEL	2019-11-29	\$12,000	Deed	<u>17643/3</u>
MEREDITH, LAVERN L. ESTATE	SAIDU, SAHR KOTTOR	2018-08-08	\$17,000	Deed	17034/643

Recent Ownership Transfers

Grantor	Grantee	Instrument Date	Recording Date	Instrument Type	Book/Pg
KOTTOR SAIDU, SAHR SAIDU, ISHA	TAYLOR, TIMOTHY MICHAEL	2019-12-03	2019-12-26	Warranty Deed	<u>17643/3</u>
MEREDITH, LAVERNE MEREDITH, LISA (Executor)	KOTTOR SAIDU, SAHR	2018-08-08	2018-08-10	Court Officer Deed	17034/643

Permits - 9 Records

	THE RESIDENCE OF THE PARTY OF T	T			
Year	Туре	Permit Status	Application	Reason	Reason1
Current	Permit	To Work	2019-12-03	Fix Damage	FOUNDATION
2022	Permit	Pass	2019-12-03	Fix Damage	FOUNDATION
2022	Permit	Cancel	2018-09-07	Fix Damage	FOUNDATION
2021	Permit	Pass	2019-12-03	Fix Damage	FOUNDATION
2021	Permit	Pass	2018-09-07	Fix Damage	FOUNDATION
2020	Permit	Pass	2019-12-03	Fix Damage	FOUNDATION
2020	Permit	Pass	2018-09-07	Fix Damage	FOUNDATION
2019	Permit	Pass	2018-09-07	Fix Damage	FOUNDATION
2007	Pickup	Complete	2006-08-10	Remove	GARAGE

Historical Values

Yr	Туре	Class	Kind	Land	Bldg	Total
2021	Assessment Roll	Residential	Full	\$18,900	\$7,500	\$26,400
2019	Assessment Roll	Residential	Full	\$16,900	\$6,600	\$23,500
2017	Assessment Roll	Residential	Full	\$15,400	\$6,100	\$21,500
2015	Assessment Roll	Residential	Full	\$13,800	\$5,500	\$19,300
2013	Assessment Roll	Residential	Full	\$12,400	\$5,000	\$17,400
2011	Assessment Roll	Residential	Full	\$12,400	\$4,900	\$17,300
2009	Assessment Roll	Residential	Full	\$14,000	\$5,400	\$19,400
2007	Assessment Roll	Residential	Full	\$13,800	\$5,400	\$19,200
2005	Board Action	Residential	Full	\$11,700	\$20,500	\$32,200
2005	Assessment Roll	Residential	Full	\$11,700	\$20,500	\$32,200
2003	Board Action	Residential	Full	\$9,830	\$16,980	\$26,810
2003	Assessment Roll	Residential	Full	\$9,830	\$19,780	\$29,610
2001	Board Action	Residential	Full	\$8,310	\$17,760	\$26,070

\mathbf{Yr}	Type	Class	Kind	Land	Bldg	Total
2001	Assessment Roll	Residential	Full	\$8,310	\$19,620	\$27,930
1999	Assessment Roll	Residential	Full	\$8,110	\$10,490	\$18,600
1997	Board Action	Residential	Full	\$7,590	\$9,820	\$17,410
1997	Assessment Roll	Residential	Full	\$7,590	\$11,110	\$18,700
1995	Board Action	Residential	Full	\$6,710	\$9,820	\$16,530
1995	Assessment Roll	Residential	Full	\$6,710	\$12,390	\$19,100
1993	Assessment Roll	Residential	Full	\$5,810	\$10,720	\$16,530
1990	Assessment Roll	Residential	Full	\$5,810	\$8,950	\$14,760
1989	Board Action	Residential	Full	\$5,810	\$8,950	\$14,760

This template was last modified on Thu Jun 3 19:39:49 2021 .



