

Agenda Item Number
29

Date June 27, 2022

RESOLUTION SETTING PUBLIC HEARING REGARDING REQUEST FROM 4021 PROPERTIES, LLC (OWNER), REPRESENTED BY JENNY SMITH (OFFICER), FOR PROPERTY LOCATED AT 4019 AND 4021 INGERSOLL AVENUE, TO AMEND PLANDSM CREATING OUR TOMORROW PLAN TO REVISE THE FUTURE LAND USE CLASSIFICATION FROM MEDIUM DENSITY RESIDENTIAL TO COMMUNITY MIXED USE, AND TO REZONE THE PROPERTY FROM "NX2" NEIGHBORHOOD MIX DISTRICT TO "RX2" MIXED-USE DISTRICT TO ALLOW A 2-STORY BUILDING ADDITION FOR EXPANSION OF OFFICE USE

WHEREAS, the City Plan and Zoning Commission has advised that at a public hearing held on June 16, 2022, its members voted 12-0 in support of a motion to recommend APPROVAL of a request from 4021 Properties, LLC (owner), represented by Jenny Smith (officer), to Amend PlanDSM Creating Our Tomorrow Plan to Revise the Future Land Use Classification from Medium density residential to community mixed use, to rezone the Property from "NX2" Neighborhood Mix District to "RX2" Mixed-Use District, to allow a 2-story building addition for expansion of office use, and determined the requested rezoning is in conformance with the PlanDSM Creating Our Tomorrow Comprehensive Plan:

WHEREAS, the Property is legally described as follows:

The East 80 feet of the North 200 feet of the South 217 ½ feet of Lot 7 in Greenwood Park, an Official Plat, now included in and forming a part of the City of Des Moines, Polk County.

NOW, THEREFORE, BE IT RESOLVED, by the City Council of the City of Des Moines, Iowa, as follows:

- 1. That the attached communication from the Plan and Zoning Commission is hereby received and filed.
- 2. That the meeting of the City Council at which the proposed amendment to PlanDSM Creating Our Tomorrow comprehensive Plan and proposed rezoning are to be considered, and at which time the City Council will hear both those who oppose and those who favor the proposals, shall be held at City Hall, 400 Robert D. Ray Drive, Des Moines, Iowa, at 5:00 p.m. on July 18, 2022, at which time the City Council will hear both those who oppose and those who favor the proposals.
- 3. That the City Clerk is hereby authorized and directed to cause notice of said proposal in the accompanying form to be given by publication once, not less than seven (7) days and not more than twenty (20) days before the date of hearing, all as specified in Section 362.3 and Section 414.4 of the Iowa Code.

Roll Call Number	Agenda Item Number
Date June 27, 2022	

MOVED BY	TO ADOPT.	SECOND BY	

FORM APPROVED:

/s/ Lisa A. Wieland Lisa A. Wieland Assistant City Attorney

(ZONG-2022-000054)

COUNCIL ACTION	YEAS	NAYS	PASS	ABSENT
COWNIE				
BOESEN				
GATTO				
SHEUMAKER				
MANDELBAUM				
VOSS				
WESTERGAARD				
TOTAL				
MOTION CARRIED	APPROVED		PROVED	

CERTIFICATE

I, LAURA BAUMGARTNER, Acting City Clerk of said City hereby certify that at a meeting of the City Council of said City of Des Moines, held on the above date, among other proceedings the above was adopted.

IN WITNESS WHEREOF, I have hereunto set my hand and affixed my seal the day and year first above written.

Mayor	Acting	Citv	Clerk



Agenda Item

Roll Call #

June 22, 2022

Communication from the City Plan and Zoning Commission advising that at their June 16, 2022 meeting, the following action was taken regarding a request from 4021 Properties, LLC (owner), represented by Jenny Smith (officer) to rezone property located at 4019 and 4021 Ingersoll Avenue from "NX2" Neighborhood Mix District to "RX2" Mixed-Use District to allow a 2-story building addition for expansion of office use.

COMMISSION RECOMMENDATION:

After public hearing, the members voted 12-0 as follows

Commission Action:	Yes	Nays	Pass	Absent
Francis Boggus	Χ			
Dan Drendel				X
Leah Rudolphi	X			
Dory Briles	X			
Abby Chungath	X			
Kayla Berkson	X			
Chris Draper	X			
Todd Garner	X			
Johnny Alcivar	X			
Justyn Lewis	X			
Carolyn Jenison	X			
William Page				X
Andrew Lorentzen	X			
Emily Webb	X			

APPROVAL of Part A) The requested rezoning be found not in conformance with the PlanDSM: Creating Our Tomorrow Comprehensive Plan.

Part B) Approval of the request to amend the PlanDSM: Creating Our Tomorrow Plan Future Land Use designation from Medium Density Residential to Community Mixed-Use.

Part C) Approval of the proposed rezoning of the subject property from "NX2" Neighborhood Mix District to "RX2" Mixed-Use District, subject to the condition that any future construction on the site be in accordance with "Preservation Brief 14: New Exterior Additions to Historic Buildings" to the satisfaction of the City's Planning and Urban Design Administrator.

STAFF RECOMMENDATION TO THE P&Z COMMISSION

Part A) Staff recommends that the requested rezoning be found not in conformance with the PlanDSM: Creating Our Tomorrow Comprehensive Plan.

Part B) Staff recommends approval of the request to amend the PlanDSM: Creating Our Tomorrow Plan Future Land Use designation from Medium Density Residential to Community Mixed-Use.

Part C) Staff recommends approval of the proposed rezoning of the subject property from "NX2" Neighborhood Mix District to "RX2" Mixed-Use District, subject to the condition that any future construction on the site be in accordance with "Preservation Brief 14: New Exterior Additions to Historic Buildings" to the satisfaction of the City's Planning Administrator.

Written Responses

2 in Favor

2 in opposition

STAFF REPORT TO THE PLANNING COMMISSION

I. GENERAL INFORMATION

- 1. Purpose of Request: The proposed rezoning would allow redevelopment of the southern portion of the subject property and the existing commercial building. The applicant is proposing to construct a new 2-story addition to the building's east façade side wall, which would have a roof patio.
- 2. Size of Site: 16,000 square feet (0.367 acre).
- 3. Existing Zoning (site): "NX2" Neighborhood Mix District.
- 4. Existing Land Use (site): Office use.
- 5. Adjacent Land Use and Zoning:

North – "N1b"; Use is one-household residential.

South – "PUD"; Uses include a mix of religious assembly, one-household residential, and multiple-household residential.

East – "N5" & "RX2"; Uses include one-household residential and office.

West – "NX3"; Use is multiple-household residential.

- **6. General Neighborhood/Area Land Uses:** The subject property is located on the southern portion of the parcel located along the north side of Ingersoll Avenue between 40th Street and 41st Street.
- 7. Applicable Recognized Neighborhood(s): The subject property is located within the North of Grand Neighborhood Association. All neighborhood associations were notified of the public hearing by mailing of the Preliminary Agenda on May 27, 2022 and by

mailing of the Final Agenda on June 10, 2022. Additionally, separate notifications of the hearing for this specific item were mailed on May 27, 2022 (20 days prior to the public hearing) and June 6, 2022 (10 days prior to the public hearing) to the North of Grand Neighborhood Association and to the primary titleholder on file with the Polk County Assessor for each property within 250 feet of the site.

All agendas and notices are mailed to the primary contact(s) designated by the recognized neighborhood association to the City of Des Moines Neighborhood Services Department on the date of the mailing. The North of Grand Neighborhood Association mailings were sent to Jim Stavneak, 637 41st Street, Des Moines, IA 50312.

The applicant can provide a summary of the neighborhood outreach at the public hearing.

- 8. Relevant Zoning History: None.
- 9. PlanDSM: Creating Our Tomorrow Plan Land Use Plan Designation: Medium Density Residential.
- 10. Applicable Regulations: Taking into consideration the criteria set forth in Chapter 18B of the Iowa Code, the Commission reviews all proposals to amend zoning boundaries or regulations within the City of Des Moines. Such amendments must be in conformance with the comprehensive plan for the City and designed to meet the criteria in 414.3 of the Iowa Code. The Commission may make recommendations to the City Council on conditions to be made in addition to the existing regulations so long as the subject property owner agrees to them in writing. The recommendation of the Commission will be forwarded to the City Council.

II. ADDITIONAL APPLICABLE INFORMATION

1. PlanDSM Creating Our Tomorrow: The applicant is requesting that the future land use designation for the property be amended from "Medium Density Residential" to "Community Mixed Use." PlanDSM describes these designations as follows:

<u>Medium Density Residential</u>: Areas developed with mix of single family, two family and multi-family residential up to 17 dwelling units per net acre.

<u>Community Mixed-Use</u>: Small- to medium-scale mixed use development, located on high-capacity transit corridors or at the intersection of transportation corridors. Community mixed use areas include both a mix of medium density residential and a mix of retail and service establishments designed to attract customers from a large service area encompassing multiple neighborhoods and may include specialty retail that attracts regional customers.

The subject property is currently zoned "NX2" Neighborhood Mix District. The Zoning Ordinance describes this district as "intended for a mix of single household houses with appropriately scaled and detailed multiple-household building types in the same neighborhood."

The applicant is requesting to rezone the subject property to "RX2" Mixed-Use District in order to construct a two-story building addition and allow an increased office use. The Zoning Ordinance describes the "RX2" District as "intended for transitional areas between MX districts and N districts, providing for residential and office buildings at a scale and intensity higher than RX1."

- 2. Greenwood Park Plats National Historic District: Both 4019 and 4021 Ingersoll are contributing structures to the Greenwood Park Plats National Historic District, which is listed on the National Register of Historic Places. Staff recommends that the *Preservation Brief 14: New Exterior Additions to Historic Buildings* be utilized to guide design development of any addition to 4019 Ingersoll Avenue prior to and through the Site Plan process, which is required for any future construction.
- 3. Planning and Design Ordinance: Any development must comply with all applicable site plan and design regulations of the Planning and Design Ordinance. Should the rezoning be approved, the applicant would be required to prepare a site plan and building elevations for any proposed additions or modifications.
- 4. Grading & Storm Water Management: Any grading is subject to an approved grading permit and soil erosion control plan, as well as a Stormwater Pollution Protection Plan (SWPPP) approved by the Iowa DNR. Tree removal and mitigation calculations must be submitted with any site plan in accordance with Section 42-550 of the Municipal Code.

SUMMARY OF DISCUSSION

Bert Drost presented staff report and recommendation.

Anna Squire, MA Architecture stated they are familiar with Preservation Brief 14 and will ensure the addition complements the existing architecture as well the neighborhood.

CHAIRPERSON OPENED THE PUBLIC HEARING

<u>Jim Stavneak</u>, President of North of Grand Neighborhood Association, 637 41st Street read submitted letter verbatim.

<u>Carol Maher</u>, 701 Polk Blvd stated she hopes the final design will be in line with Preservation Brief 14 as the concept is not meeting those requirements. She would like to see the addition of bike racks and noted the separated bike lanes along Ingersoll Avenue.

Anna Squire stated if the rezoning is approved, the next step will be the site plan review which will address their parking and preservation brief 14 requirements. The residential building at 4021 is not a part of the project at this time as all units are occupied and the owner wishes to maintain the structure.

Abby Chungath asked if the parking located behind the building is being used to the maximum and does it serve this building.

<u>Anna Squire</u> stated it does serve the building. Depending on the day, as they have embraced remote work, it could be used to the maximum.

Abby Chungath asked if expansion of parking is expected.

Anna Squire stated they have yet to discuss parking but it's not in the plans at this time.

CHAIRPERSON CLOSED THE PUBLIC HEARING

COMMISSION ACTION:

Dory Briles made a motion for:

Part A) The requested rezoning be found not in conformance with the PlanDSM: Creating Our Tomorrow Comprehensive Plan.

Part B) Approval of the request to amend the PlanDSM: Creating Our Tomorrow Plan Future Land Use designation from Medium Density Residential to Community Mixed-Use.

Part C) Approval of the proposed rezoning of the subject property from "NX2" Neighborhood Mix District to "RX2" Mixed-Use District, subject to the condition that any future construction on the site be in accordance with "Preservation Brief 14: New Exterior Additions to Historic Buildings" to the satisfaction of the City's Planning and Urban Design Administrator.

Motion passed: 12-0

Respectfully submitted,

Jason Van Essen, AICP

Jula Con

Planning & Urban Design Administrator

JMV:tjh

20NG-2022-000054

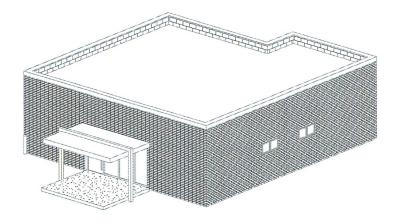


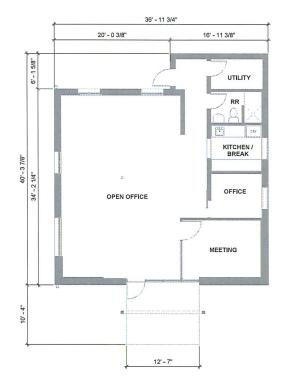
1 inch = 100 feet





EXISTING BUILDING





BUILDING AREAS:

Total Building Area 1,368 GSF

Private Offices: I
Conference: I
Open Office Seats: 12

4019 INGERSOLLDes Moines, IA
May 31, 2022

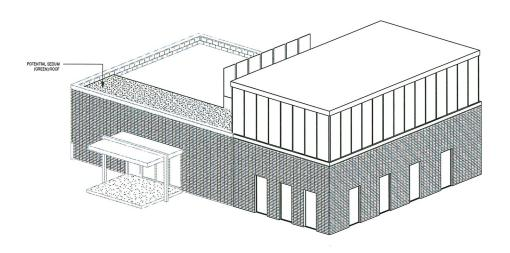
new walls
existing walls







PROPOSED BUILDING PLAN



DESCRIPTION:

Two-story side addition with rooftop patio over portion of existing roof. Level 1 is primarily work space: open office work area, private offices, drop-in rooms, and meeting spaces. Level 2 is additional work space (possibly for an additional tenant), restroom, and shared kitchenette.

BUILDING AREAS:

Renovation 1,270 SF Addition 1,775 SF Total Building Area 3,412 GSF

> 2,256 SF (Level 1) 926 SF (Level 2)

230 SF (Patio)

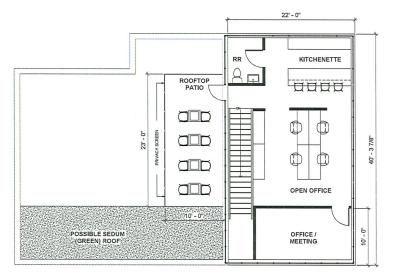
Private Offices: 4
Conference: 2
Drop-in Rooms: 3
Open Office Seats: 10



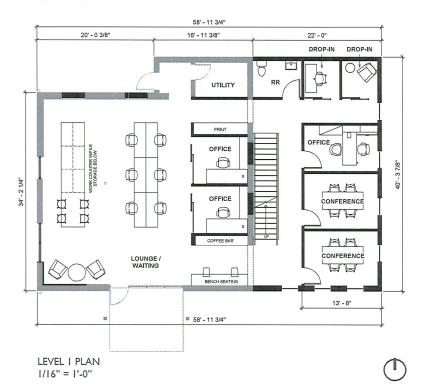
4019 INGERSOLL

Des Moines, IA May 31, 2022

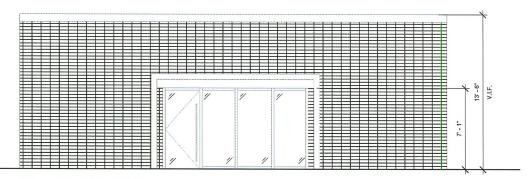




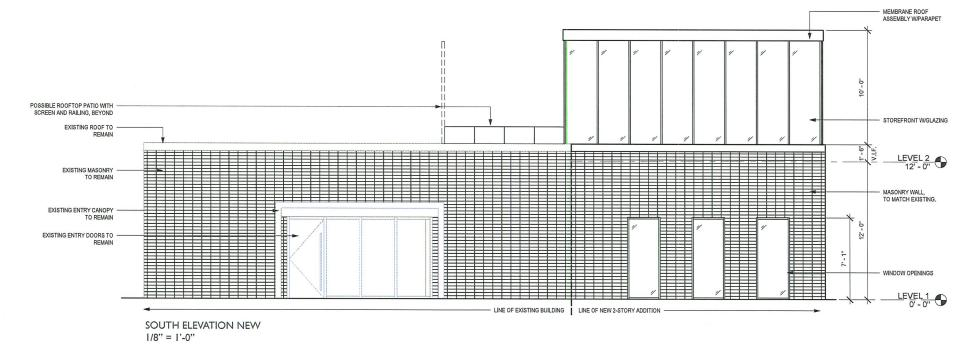
LEVEL 2 PLAN 1/16" = 1'-0"



4019 INGERSOLL CONCEPT

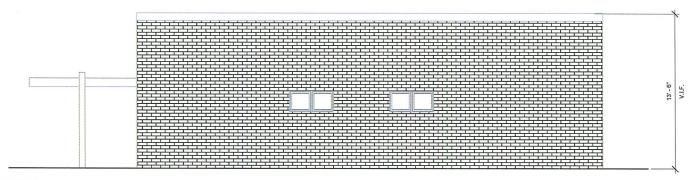


SOUTH ELEVATION EXISTING 1/8" = 1'-0"

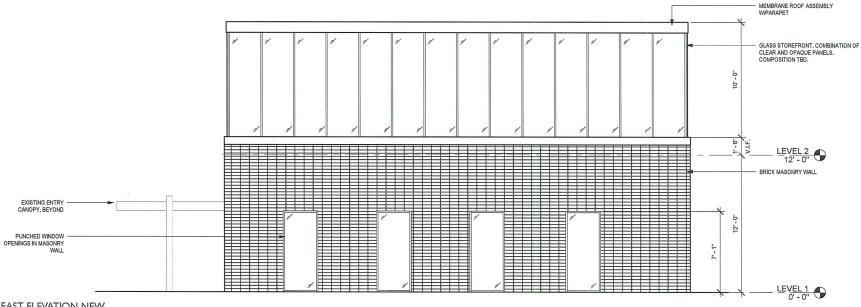




4019 INGERSOLL CONCEPT



EAST ELEVATION EXISTING 1/8" = 1'-0"



EAST ELEVATION NEW 1/8" = 1'-0"



4019 INGERSOLL

Des Moines, IA May 31, 2022



4019 PRECEDENTS

EXTERIOR IMAGERY



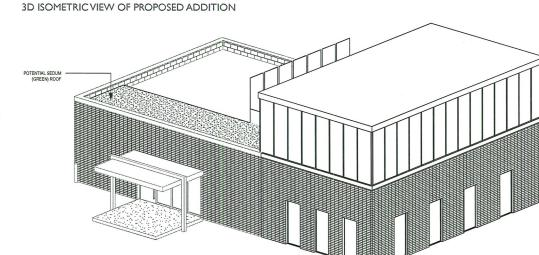










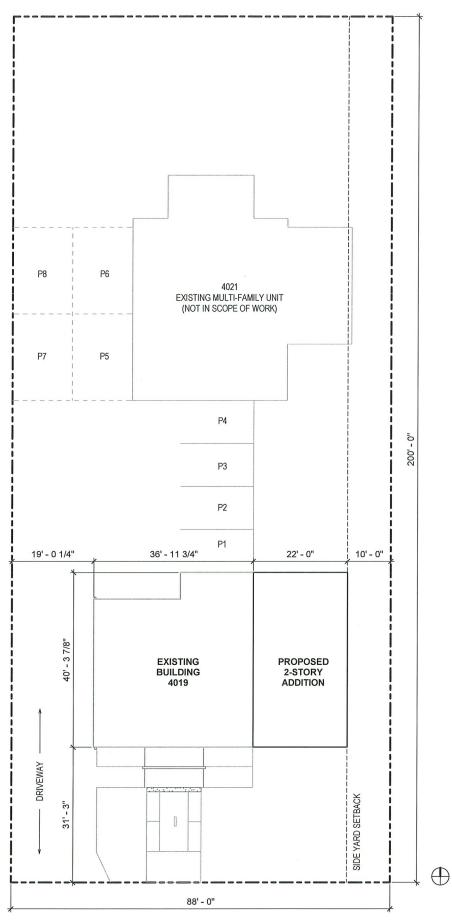




4019 INGERSOLLDes Moines, IA

May 13, 2022

4019 INGERSOLL SITE PLAN



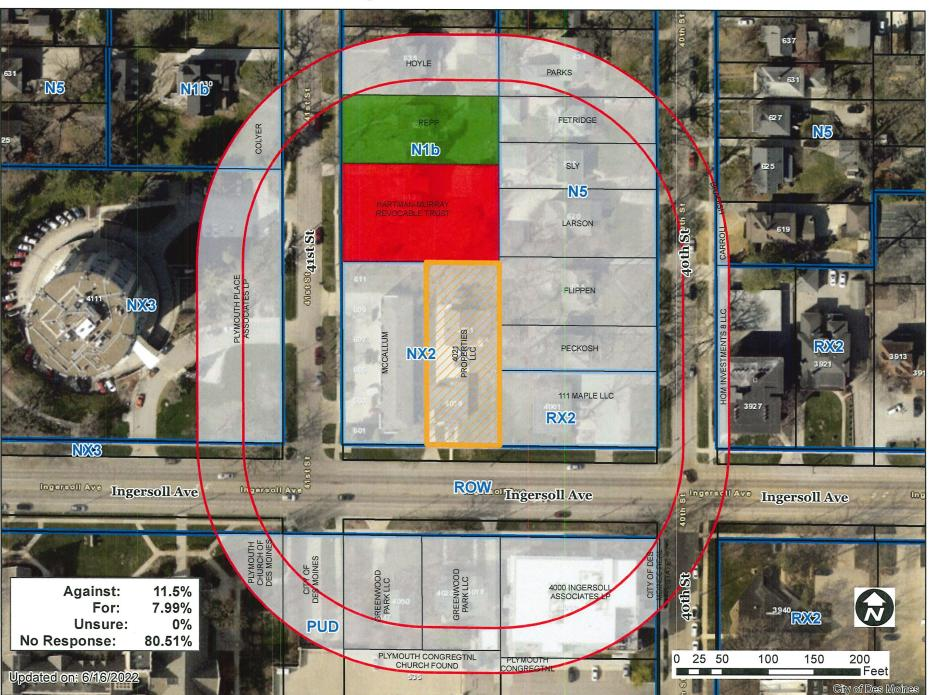


4019 INGERSOLL

Des Moines, IA May 31, 2022

INGERSOLL AVE

4021 Properties, LLC, 4019 and 4021 Ingersoll Avenue



Item: ZONG-2022-00005	ate: 6-8-22			
Please mark one of the following				
am in favor of the request	Staff Use Only			
Signature: Name: 1 am not in favor of the request Signature: Name: 1 Ames Stavneak Address: 637 41 St	RECEIVED COMMUNITY DEVELOPMENT JUN 13 2022			
Reason for opposing or approving this request may be listed below:				
1 have seen the Siteplan details of				
the Bldg Adolption. I support it As Long				
As the City Approves the proposed parking				
plan. Jim 515-78	92-0511			

Item:	Date: 6-9-22 0
Please mark one of the following I am in favor of the request I am not in favor of the request Signature: Name: Address: Address: Reason for opposing or approving this request may be list	Staff Use Only RECEIVED COMMUNITY DEVELOPMENT JUN 13 2022
	Date: 6-11-22
Please mark one of the following I am in favor of the request I am not in favor of the request ature: Aaron Lindebak address: 609 415± Street	Staff Use Only RECEIVED COMMUNITY DEVELOPMENT JUN 1 3 2022
Reason for oppusing or approving this request may be listed	ed below:

-

Item: <u>ZONG-2022-000054</u> Da	ate:			
Please mark one of the following				
I am in favor of the request	Staff Use Only			
I am not in favor of the request	RECEIVED			
Signature: White Signature:	COMMUNITY DEVELOPMENT JUN 15 2022			
Name: Jost Huntyur	JOIN I 9 , 2022			
Address: (2 13 415)				
Reason for opposing or approving this request may be listed below:				
This end of Thersol dues not				
need 2 stony commercial/business				
needs musile housing as 20 had.				

.

Talking points on 4019/4021 Ingersoll

June 16, 2022 DSM P&Z meeting

- My name is Jim Stavneak, I live at 637 41st street, and I appreciate the
 opportunity to be a part of this discussion. I am president of the North of
 Grand Neighborhood Assn, which the city of DSM recognizes as the official
 neighborhood association for the area including 4019 Ingersoll.
- The North of Grand's board consists of members who also live in close proximity to 4019 Ingersoll.
- In your packet listed as point #2 under Additional Applicable Information, both 4019 and 4021 Ingersoll are contributing structures to the Greenwood Park Plats National Historic District, which is listed on the National Register of Historic Places. The North of Grand board supports P&Z staff's recommendation that the Preservation Brief 14: in reference to New Exterior Additions to Historic Buildings, be utilized to guide design development of any addition to 4019 Ingersoll Avenue, prior to and through the Site Plan process, and will be a requirement for any future construction. The goal, of course, is a new addition that preserves the building's historic character.
- We assume you will approve the required parking spaces as proposed, if it requires additional off-street parking then we have concerns about the ability to keep the house at 4021 Ingersoll from being torn down for parking.

- The North of Grand's board, and I as a resident living close to this property, are supportive of the rezoning of 4019 Ingersoll.
- Thank you for the opportunity to speak, and thank you for volunteering to serve on this important DSM committee



1 inch = 100 feet