

Agenda Item Number

Date March 21, 2022

### ABATEMENT OF PUBLIC NUISANCE AT 3004 COLUMBIA STREET

WHEREAS, the property located at 3004 Columbia Street, Des Moines, Iowa, was inspected by representatives of the City of Des Moines who determined that the main structure in its present condition constitutes not only a menace to health and safety but is also a public nuisance; and

WHEREAS, the Titleholder, Daniel R. Martinez, was notified more than thirty days ago to repair or demolish the main structure and as of this date has failed to abate the nuisance.

NOW THEREFORE, BE IT RESOLVED BY THE CITY COUNCIL OF THE CITY OF DES MOINES, IOWA:

The main structure on the real estate legally described as Lot 12 in Block 24 in Plat One of AUBURN HEIGHTS, an Official Plat, now included in and forming a part of the City of Des Moines, Polk County, Iowa, and locally known as 3004 Columbia Street, has previously been declared a public nuisance;

The City Legal Department is hereby authorized to file an action in district court to obtain a decree ordering the abatement of the public nuisance, and should the owner(s) fail to abate the nuisance, as ordered, that the matter may be referred to the Department of Engineering which will take all necessary action to demolish and remove said structure.

Moved by \_\_\_\_\_to adopt. Second by \_\_\_\_\_

FORM APPROVED:

Mily K. Parks-Kruse, Assistant City Attorney

COUNCIL ACTION	YEAS	NAYS	PASS	ABSENT	CERTIFICATE
COWNIE					
BOESEN					I, P. Kay Cmelik, City Clerk of said City hereby
GATTO					certify that at a meeting of the City Council of said
SHEUMAKER					City of Des Moines, held on the above date, among other proceedings the above was adopted.
MANDELBAUM					other proceedings the above was adopted.
VOSS					IN WITNESS WHEREOF, I have hereunto set my
WESTERGAARD	(				hand and affixed my seal the day and year first
TOTAL					above written.
MOTION CARRIED			API	PROVED	
					City Clerk
			]	Mayor	City Clerk



**City of Des Moines** 400 Robert D. Ray Drive Des Moines, IA 50309

Case Number: NUIS-2021-000048

Notice of Violation Case Type: Public Nuisance Case Opened: 10/29/2021 Date of Notice: 12/14/2021 Date of Inspection: 06/11/2021

DANIEL R MARTINEZ 3105 30TH ST APT 4 DES MOINES IA 50310

# Address of Property:3004 COLUMBIA ST, DES MOINES IA 50313Parcel Number:792426180025Legal Description:LOT 12 BLK 24 AUBURN HEIGHTS PLT 1

Upon inspection of the property located at and locally knows as the Address of Property shown above, located in Des Moines, lowa, ("Property"), there was/were found to be violation(s) of the Municipal Code of the City of Des Moines, lowa. It has been determined from that inspection that the dwelling currently constitutes a danger to health and safety to the public and is a public nuisance.

We are notifying you that you have the **time set out in this notice (below under "Compliance Due Date")** to abate the following violation(s) and complete the required remedial action.

#### VIOLATION(S)

Violation	Corrective Action	Compliance Due Date
60-191 - Vacation and Abatement	Vacate the structure until nuisance has been abated and is no longer declared a public nuisance.	01/11/2022
60-192(12) - Dangerous Structure or Premise - Abandoned	Demolish the abandoned structure or premises, OR, repair, replace, or renovate the abandoned building or structure to a state such that it is no longer a nuisance or hazard to the public.	01/11/2022
60-192(13) - Unsafe or dangerous structure	Repair or replace the building or structure that is in a condition that it presents either a substantial risk of fire, building collapse, or any other threat to life and safety, OR, demolish the structure.	01/11/2022
60-192(15) - Unsafe or dangerous structure	Repair or replace the unsafe or unlawful	01/11/2022
	structure OR demolish the structure.	

..

60-192(3) - Dangerous Structure or Premise - Damaged

Repair or replace any portion of a building, structure or appurtenance that has been damaged by fire, earthquake, wind, flood, deterioration, neglect, abandonment, vandalism or by any other cause to such an extent that it is likely to partially or completely collapse, or to become detached or dislodged.

HIRE ELECTRICAL CONTRACTOR TO VERIFY SAFETY OF SYSTEM AND ALL VIOLATIONS CORRECTED PRIOR TO SERVICE BEING **RESTORED. PERMIT REQUIRED.** 

HIRE LICENSED CONTRACTOR TO CORRECT ALL PLUMBING VIOLATIONS PRIOR TO SERVICE BEING RESTORED. PERMIT REQUIRED.

GAS SERVICE HAS BEEN SHUT OFF NEED LICENSED MECHANICAL CONTRACTOR TO VERIFY SAFETY OF MECHANICAL SYSTEMS AND CORRECT ANY VIOLATIONS PRIOR TO SERVICE BEING RESTORED. PERMIT REQUIRED.

**REPAIR/REPLACE ANY MISSING, ROTTED OR** DAMAGED WINDOWS/WINDOW FRAMES. ANY REPAIRS TO THE STRUCTURE WILL **REQUIRE A BUILDING PERMIT.** 

SCRAPE LOOSE PAINT, REPAIR WHERE NEEDED AND PAINT TO MATCH.

REPAIR/REPLACE ANY BROKEN, MISSING, DAMAGED OR ROTTED DRYWALL/PANELING/WALL COVERING. ANY REPAIRS TO THE STRUCTURE WILL **REQUIRE A BUILDING PERMIT.** 

60-192(5) - Dangerous Structure or Premise - Dilapidated or Deteriorated

Repair or replace the building or structure, or part of a structure which is likely to partially or completely collapse because of dilapidation, deterioration, decay, faulty construction, the removal of movement of some portion of the ground necessary for the support, or for any other reason, or some portion of the foundation or underpinning of the building or structure is likely to fail or give way.

#### 01/11/2022

Page 2 of 4

60-192(6) - Dangerous Structure or Premise - Unsafe	Vacate and secure any structure that is clearly unsafe for its use and occupancy, OR, demolish the structure after obtaining required permit, OR repair or replace the building or structure, or any portion thereof, that is clearly unsafe for its use and occupancy.	01/11/2022
60-192(7) - Dangerous Structure or Premise - Attractive Nuisance, Harbor for Vagrants	Vacate and secure the structure, OR, repair or replace the building or structure that is neglected, damaged, dilapidated, unsecured or abandoned so as to become an attractive nuisance to children, becomes a harbor for vagrants, criminals or immoral persons, or enables persons to resort to the building or structure for committing a nuisance or an unlawful act.	01/11/2022
60-192(9) - Dangerous Structure or Premise - Unsanitary, Unfit for Habitation	Vacate and secure the structure or premises, OR, repair, replace, and/or sanitize any building or structure determined to be unsanitary, unfit for human habitation, or in such a condition that it is likely to cause sickness or disease.	01/11/2022
60-194 - Defacing and Removing Placard	Replace or restore defaced or removed placard.	01/11/2022

If not occupied, the structure is to remain vacant and unoccupied until occupancy is authorized by this office.

If the structure is occupied, it must be vacated immediately. If procedures to vacate the premises are not undertaken immediately upon receipt of this notice, and in no case later than seven (7) days, the City may seek a court order directing you to vacate the structure, pursuant to Section 60-191 and 60-192 of the Municipal Code of the City of Des Moines, Iowa.

ALL ELECTRICAL, MECHANICAL, PLUMBING, AND STRUCTURAL COMPONENTS IN NEED OF REPLACEMENT OR REPAIR, ARE TO BE BROUGHT TO MINIMUM CODE REQUIREMENTS WITH NECESSARY PERMITS AS REQUIRED TO MEET CITY CODES. Should you have any questions regarding permits, contact the Permit and Development Center at (515) 283-4200. All work performed by a contractor or you must be completed in a workmanlike manner.

If you plan to renovate the structure and it has been vacant for over a year, there may be zoning issues, which may affect the renovation plans. Please contact the Development Zoning Division at (515) 283-4207 to determine if there is anything you should be aware of.

If you decide to demolish the building or take the structure down, you will need a demolition permit.

If you cannot renovate or demolish the structure, contact me to discuss allowing the City to remove the structure. There will be costs billed out to you and possibly a judgment. It may be cheaper for you to remove the structure yourself.

If you no longer own this property, please let us know.

Unpaid costs may be collected by personal judgment, collection, or assessment to be collected as a property tax.

Should you have any questions, feel free to call. I can usually be reached between 8:00 a.m. and 9:00 a.m., Monday through Friday.


Thank you for your help,

Respectfully,


**Kevin Pyles** 

Neighborhood Inspector Neighborhood Services 602 Robert D. Ray Drive, Des Moines, IA 50309 (515) 283-4122 KEPyles@dmgov.org




















## Polk County Assessor

111 Court Avenue #195 Des Moines, IA 50309-0904 (515) 286-3014 Fax (515) 286-3386 polkweb@assess.co.polk.ia.us

					L	ocatio	on												
Address	300	4 COLUM	BIA	ST															
City		DES MOI	NES		<b>Zip</b> 50313				Jurisdiction	Des Moines									
District/Parcel	070	070/00548-000-000		Ge	oparcel	792	4-26-	180-025		Status	Active								
School	Des Moines		Des Moines		Des Moines		Des Moines		Des Moines I		Ioines Nbhd/Pocke		/Pocket		DM86/Z			Tax Authority Group	DEM-C-DEM- 77131
Submarket	No	ortheast Des N	loines	Ар	praiser	A	Andrew Rand 515- 286-3368												
				Map	and Cur	rent	Photo	os - 1 Re	cor	d									
Clic	k on	parcel to g	get a r	new lis	ting														
3019		3011	, B		3019			P	hot	o Processed on 2	013-02-28 a								
3015		3014	4		3015	_			(	AT A	14								
3007		3010 SOLUM BIA 3011				The All													
3005	3004 BA 3005																		
300 3002			002		3001														
	E-H	ULL-AV-E				-		Case I	The state	TYLE	State of the								
				]		-				The second									
		<u>Map Polk</u> <u>gle Map – F</u>	Coun Picton					And the second	and some										
					Hist	orical	Pho	tos											
				0	)wnersh	ip - 2	Reco	ords											
Ownership		Num			Nan					Recorded	Book/Page								
Title Holder		1			EZ, DAI					1974-07-17	4461/379								
Title Holder		2			EZ, BAI														
			Leg	gal Des	scription	and	Mail	ing Add	ress	5									
LOT 12 BLK	24 A	UBURN H	EIGH	ITS PI	.Т 1			3105	30	L R MARTINEZ TH ST APT 4 DINES, IA 50310	-5716								
					Curre	ent Va	alues												
Туре		Class		X	Kir	ıd		Land	1	Bldg	Total								

Туре	Class	Kind	Land	Bldg	Total				
2021 Value	Residential	Full	\$20,500	\$30,800	\$51,300				
Assessment Roll Notice Market Adjusted Cost Report									

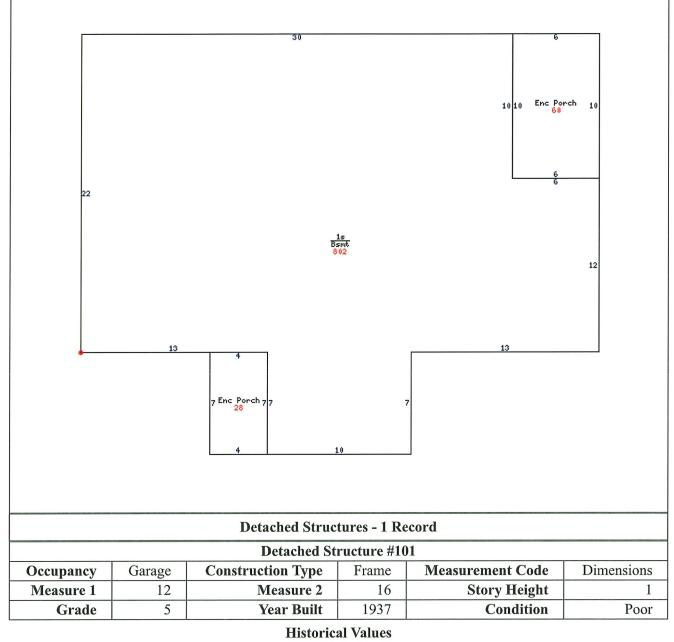
#### Auditor Adjustments to Value

Category	Name	Information		
2021 Homestead Credit	MARTINEZ, DANIEL R	Application #106986		

web.assess.co.polk.ia.us/cgi-bin/web/tt/infoqry.cgi?tt=card/card&dp=07000548000000

Polk County Assessor 070/00548-000-000

Category		Name			Information			
2021 Military Ex	emption	MARTINEZ, DANIEL R				Korean Application #101756		
		Zoning - 1 F	Record					
Zoning		Description		SI	F	Assess	or Zoning	
N5 N5 Neighborhood District						Res	idential	
City of Des Moin	nes Community	Development Planning	g and Ui	rban 1	Design	n 515 283-4182	(2012-03	-20
		Land						
Square Feet	6,650	Acres	(	0.153		Frontage		50.
Depth	133.0	Topography	No	ormal		Shape	Recta	angl
Vacancy	No	Unbuildable		No				
		Residences -	1 Reco	rd				
		Residence	e #1					
Occupancy	Single Family	Residence Type		1 ory		Building Style	e Bung	alov
Year Built	1925	Number Families		1		Grade		5+1
Condition	Poor	Total Square Foot Living Area	8	802		Main Living Area		802
Basement Area	802	Finished Basement Area 1	2	400		Finished Basement Quality 1	:	Lov
Total Basement Finish	400	Enclosed Porch Area		88		Foundation	I	Bric
Exterior Wall Type	Wood Siding	Roof Type	Ga	ıble		<b>Roof Material</b>		phal ingl
Heating	Gas Forced Air	Air Conditioning		0		Number Bathrooms		
Bedrooms	2	Rooms		5				



Yr	Туре	Class	Kind	Land	Bldg	Total
2021	Assessment Roll	Residential	Full	\$20,500	\$30,800	\$51,300
2019	Assessment Roll	Residential	Full	\$18,100	\$26,900	\$45,000
2017	Assessment Roll	Residential	Full	\$16,000	\$42,600	\$58,600
2015	Assessment Roll	Residential	Full	\$14,600	\$39,000	\$53,600
2013	Assessment Roll	Residential	Full	\$14,900	\$40,400	\$55,300
2011	Assessment Roll	Residential	Full	\$15,500	\$42,700	\$58,200
2009	Assessment Roll	Residential	Full	\$16,900	\$47,300	\$64,200
2007	Assessment Roll	Residential	Full	\$16,100	\$45,000	\$61,100
2005	Assessment Roll	Residential	Full	\$14,600	\$49,000	\$63,600
2003	Assessment Roll	Residential	Full	\$13,280	\$45,420	\$58,700
2001	Assessment Roll	Residential	Full	\$12,240	\$40,720	\$52,960
1999	Assessment Roll	Residential	Full	\$9,300	\$37,820	\$47,120
1997	Assessment Roll	Residential	Full	\$8,350	\$33,950	\$42,300

web.assess.co.polk.ia.us/cgi-bin/web/tt/infoqry.cgi?tt=card/card&dp=07000548000000

Polk County Assessor 070/00548-000-000

Yr	Туре	Class	Kind	Land	Bldg	Total
1995	Assessment Roll	Residential	Full	\$7,410	\$30,110	\$37,520
1993	Assessment Roll	Residential	Full	\$6,280	\$25,530	\$31,810
1990	Assessment Roll	Residential	Full	\$6,280	\$24,220	\$30,500

This template was last modified on Thu Jun 3 19:39:49 2021 .