	•						3		()				((2	1		The same of			-			L	J		r	ľ	1	1	k	כ) (E	2	4	ľ	q			
-	-	-	 -		 		-	-				-	-			-	-	-	-			 	-	-	-	-	-	-	-	-	-	-	-	-	-	-	-	-	-	-	-	-		

Agenda Item	Number
74	,

Date December 20, 2021

RESOLUTION HOLDING HEARING ON CITY-INITIATED REQUEST TO AMEND PLANDSM FUTURE LAND USE DESIGNATION AND TO REZONE PROPERTY GENERALLY LOCATED ALONG EAST 21ST STREET AND TICHENOR STREET BETWEEN GUTHRIE AVENUE TO THE NORTH AND INTERSTATE 235 (FREEWAY) TO THE SOUTH

WHEREAS, on December 6, 2021, by Roll Call No. 21-1824, the City Council received a communication from the City Plan and Zoning Commission advising that at a public hearing held on November 18, 2021, its members voted 11-0 in support of a motion to recommend APPROVAL of a City-initiated request to amend the PlanDSM: Creating Our Tomorrow future land use designation for real property generally located along East 21st Street and Tichenor Street between Guthrie Avenue to the north and Interstate 235 (freeway) to the south ("Property") from Industrial to Low Density Residential, to allow rezoning; and

WHEREAS, on December 6, 2021, by Roll Call No. 21-1824, the City Council received a communication from the City Plan and Zoning Commission further advising that at a public hearing held on November 18, 2021, its members voted 11-0 in support of a motion to recommend APPROVAL of a city-initiated request to rezone real property generally located along East 21st Street and Tichenor Street between Guthrie Avenue to the north and Interstate 235 (freeway) to the south from '11' Industrial District to 'N3a' Neighborhood District; and

WHEREAS, on December 6, 2021, by Roll Call No. 21-1824, it was duly resolved by the City Council that the request to amend the land use designation and to rezone the Property be set down for hearing on December 20, 2021, at 5:00 p.m., at the City Council Chambers; and

WHEREAS, due notice of said hearing was published in the Des Moines Register, as provided by law, setting forth the time and place for hearing on said proposed land use amendment and rezoning; and

WHEREAS, the Legal Department has prepared an amendment to the Zoning Ordinance of the City of Des Moines to rezone the Property generally located along East 21st Street and Tichenor Street between Guthrie Avenue to the north and Interstate 235 (freeway) to the south, legally described as:

A PARCEL OF LAND BEING LOTS 69 THROUGH 187 AND A PART OF LOTS A, B AND C, ALL IN DELEWARE PLACE, AN OFFICIAL PLAT, AND BEING LOTS 1 THROUGH 10 AND LOTS 22 THROUGH 32 OF BLOCK 27 IN EASTON PLACE, AN OFFICIAL PLAT, AND THE NORTH/SOUTH ALLEY ADJOINING SAID LOTS 1 THROUGH 11 OF SAID BLOCK 27, AND BEING LOTS 1 THROUGH 11, AND A PART OF THE VACATED NORTH/SOUTH ALLEY ADJOINING SAID LOTS 1 THROUGH 11 OF BLOCK 28, ALL IN SAID EASTON PLACE, AND A PART OF GUTHRIE AVENUE RIGHT OF WAY LYING NORTH OF SAID BLOCKS 27 AND 28, ALL NOW INCLUDED IN AND FORMING A PART OF THE CITY OF DES MOINES, POLK COUNTY, IOWA AND DESCRIBED AS FOLLOWS:

BEGINNING AT THE SOUTHWEST CORNER OF SAID LOT 69; THENCE NORTH ALONG THE WEST LINES OF SAID LOTS 69 THROUGH 89 TO THE NORTHWEST CORNER OF SAID LOT 89; THENCE CONTINUING NORTH ALONG A STRAIGHT LINE TO THE SOUTHWEST CORNER OF SAID LOT 90; THENCE CONTINUING NORTH

Roll Call Number	'	
------------------	---	--

Agenda Item Number

Date December 20, 2021

ALONG THE WEST LINES OF SAID LOTS 90 THROUGH 132 TO THE NORTHWEST CORNER OF SAID LOT 132, SAID NORTHWEST CORNER ALSO BEING ON THE SOUTH LINE OF SAID BLOCK 28; THENCE WEST ALONG THE SOUTH LINE OF SAID BLOCK 28 TO THE CENTERLINE OF THE VACATED NORTH/SOUTH ALLEY RIGHT OF WAY IN SAID BLOCK 28; THENCE NORTH ALONG SAID CENTERLINE AND ALONG THE NORTHERLY EXTENSION OF SAID CENTERLINE TO THE NORTH LINE OF SAID EASTON PLACE; THENCE EAST ALONG SAID NORTH LINE TO THE NORTHERLY EXTENSION OF THE CENTERLINE OF TICHENOR STREET RIGHT OF WAY; THENCE SOUTH ALONG SAID NORTHERLY EXTENSION AND ALONG SAID CENTERLINE OF TICHENOR STREET RIGHT OF WAY TO THE EASTERLY EXTENSION OF THE SOUTH LINE OF LOT 10 IN SAID BLOCK 27; THENCE WEST ALONG SAID EASTERLY EXTENSION AND ALONG SAID SOUTH LINE OF LOT 10 IN SAID BLOCK 27 TO THE SOUTHWEST CORNER OF LOT 10 IN SAID BLOCK 27; THENCE SOUTH ALONG THE WEST LINE OF LOT 11 IN SAID BLOCK 27 TO THE SOUTH LINE OF SAID BLOCK 27; THENCE WEST ALONG THE SOUTH LINE OF SAID BLOCK 27 TO THE NORTHEAST CORNER OF SAID LOT 133; THENCE SOUTH ALONG THE EAST LINES OF SAID LOTS 133 THROUGH 175 TO THE SOUTHEAST CORNER OF SAID LOT 175; THENCE CONTINUING SOUTH ALONG A STRAIGHT LINE TO THE NORTHEAST CORNER OF SAID LOT 176; THENCE CONTINUING SOUTH ALONG THE EAST LINES OF SAID LOTS 176 THROUGH 187 TO THE SOUTHEAST CORNER OF SAID LOT 187; THENCE WEST ALONG THE SOUTH LINE OF SAID LOT 187 AND ALONG THE WESTERLY EXTENSION OF THE SOUTH LINE OF SAID LOT 187 TO THE CENTERLINE OF EAST 21ST STREET RIGHT OF WAY; THENCE SOUTH ALONG SAID CENTERLINE OF EAST 21ST STREET RIGHT OF WAY TO THE EASTERLY EXTENSION OF THE SOUTH LINE OF SAID LOT 69; THENCE WEST ALONG SAID EASTERLY EXTENSION OF THE SOUTH LINE OF SAID LOT 69 AND ALONG THE SOUTH LINE OF SAID LOT 69 TO THE POINT OF BEGINNING, AND CONTAINING APPROXIMATELY 27.2 ACRES (1,183,311 SQUARE FEET).

from 'I1' Industrial District to 'N3a' Neighborhood District; and

WHEREAS, in accordance with said notice, those interested in said proposed land use amendment and rezoning, both for and against, have been given opportunity to be heard with respect thereto and have presented their views to the City Council.

NOW, THEREFORE, BE IT RESOLVED, by the City Council of the City of Des Moines, Iowa, as follows:

- 1. Upon due consideration of the facts, and any and all statements of interested persons and arguments of counsel, any objections to the proposed land use amendment and the proposed rezoning of the Property to 'N3a' Neighborhood District are hereby overruled, and the hearing is closed.
- 2. The proposed amendment to PlanDSM: Creating Our Tomorrow comprehensive plan, to amend the future land

*	Roll	Call	Number	
---	------	------	--------	--

Agenda Item Number

Date	December 20, 2021	

......

use classification for the Property from Industrial to Low Density Residential, is hereby approved.

3. The proposed rezoning of the Property, as legally described above, to 'N3a' Neighborhood District, is hereby found to be in conformance with the PlanDSM: Creating Our Tomorrow Land Use Plan and is approved, subject to the above-stated conditions and final passage of an ordinance rezoning the Property as set forth herein.

MOVED BY	TO ADOPT.
IVIO VED DI	1012011.

APPROVED AS TO FORM:

Judy K. Parks-Kruse Assistant City Attorney

(ZONG2021-000034) (ZONG2021-000035)

COUNCIL ACTION	YEAS	NAYS	PASS	ABSENT
COWNIE				
BOESEN				
GATTO				
GRAY				
MANDELBAUM				
voss				
WESTERGAARD				
TOTAL				
MOTION CARRIED			APP	ROVED

Mayor

CERTIFICATE

I, P. Kay Cmelik, City Clerk of said City, hereby certify that at a meeting of the City Council of said City of Des Moines, held on the above date, among other proceedings the above was adopted.

IN WITNESS WHEREOF, I have hereunto set my hand and affixed my seal the day and year first above written.

City	Clerk



Date 12/72/71
Agenda Item 74
Roll Call #

November 29, 2021

Communication from the City Plan and Zoning Commission advising that at their November 18, 2021 meeting, the following action was taken regarding a City-initiated request to rezone properties generally located along East 21st Street and Tichenor Street between Guthrie Avenue to the north and Interstate 235 (freeway) to the south from "I1" Industrial District to "N3a" Neighborhood District.

COMMISSION RECOMMENDATION:

After public hearing, the members voted 11-0 as follows:

Commission Action:	Yes	Nays	Pass	Absent
Francis Boggus	Χ			
Dory Briles	X			
Abby Chungath	X			
Kayla Berkson	X			
Chris Draper	X			
Jann Freed	X			
Todd Garner	X			-
Johnny Alcivar				X
Lisa Howard				Х
Carolyn Jenison	X			
William Page				Х
Steve Wallace	X			
Greg Wattier	X			
Emily Webb	X			

APPROVAL of Part A) The requested "N3a" District be found not in conformance with the existing PlanDSM future land use designation of Industrial.

Part B) Approval of the request to amend the PlanDSM: Creating Our Tomorrow Comprehensive Plan to revise the future land use designation from Industrial to Low Density Residential.

Part C) Approval of the request to rezone the property from "I1" Industrial District to "N3a" Neighborhood District. (ZONG-2021-000034 & ZONG-2021-000035)

Written Responses
14 in Favor
2 in opposition

STAFF RECOMMENDATION TO THE P&Z COMMISSION

Part A) Staff recommends that the requested "N3a" District be found not in conformance with the existing PlanDSM future land use designation of Industrial.

Part B) Staff recommends approval of the request to amend the PlanDSM: Creating Our Tomorrow Comprehensive Plan to revise the future land use designation from Industrial to Low Density Residential.

Part C) Staff recommends approval of the request to rezone the property from "I1" Industrial District to "N3a" Neighborhood District.

STAFF REPORT TO THE PLANNING COMMISSION

I. GENERAL INFORMATION

- 1. Purpose of Request: The subject area is currently zoned "I1" Industrial District, which does not allow for new residential uses. The area primarily contains one-household residential uses that are considered to legal non-conforming uses within the "I1" District. The City is proposing to rezone this area to "N3a" Neighborhood District to better accommodate the existing residential character of the area. Any future construction or redevelopment of any lot within this area must comply with all applicable site plan and design regulations contained in the Planning and Design Ordinance (Chapter 135 of City Code).
- 2. Size of Site: Approximately 27.2 acres.
- 3. Existing Zoning (site): "I1" Industrial District.
- 4. Existing Land Use (site): The subject area consists of primarily of one-household residential uses.

5. Adjacent Land Use and Zoning:

- North "I1"; Uses include commercial and industrial businesses to the north of Guthrie Avenue.
- South "P1"; Uses include a cemetery and Interstate 235.
- East "P2"; "I1", "N3a", Uses includes public, industrial, and one-household residential uses to the east of Interstate 235.
- West "I1": Uses include industrial businesses along Delaware Avenue.
- **6. General Neighborhood/Area Land Uses:** The subject property is comprised of residential uses located along East 21st Street and Tichenor Street between Guthrie Avenue to the north and Interstate 235 to the south.

7. Applicable Recognized Neighborhood(s): The subject property is in the Fairmont Park Neighborhood Association. All neighborhood associations were notified of the November 18, 2021 public hearing by mailing of the Preliminary Agenda on October 29, 2021 and by mailing of the Final Agenda on November 10, 2021. Additionally, separate notifications of the hearing for this specific item were mailed on October 29, 2021 (20 days prior to the public hearing) and November 8, 2021 (10 days prior to the public hearing) to the Fairmont Park Neighborhood Association and to the primary titleholder on file with the Polk County Assessor for each property within 250 feet of the site.

All agendas and notices are mailed to the primary contact(s) designated by the recognized neighborhood association to the City of Des Moines Neighborhood Development Division on the date of the mailing. The Fairmont Park Neighborhood Association mailings were sent to Jeff Witte, 2501 Morton Avenue, Des Moines, IA 50317.

A neighborhood outreach meeting was held on October 12, 2021. A summary of the neighborhood outreach can be provided at the public hearing.

- 8. Relevant Zoning History: In 2019, the City adopted the current zoning map, which rezoned this area from "R1-60" One-Family Low-Density Residential District to "I1" Industrial District since the new zoning had to be in conformance with the PlanDSM Comprehensive Land Use Plan, which designates this area as Industrial.
- 9. PlanDSM: Creating Our Tomorrow Plan Land Use Plan Designation: Industrial.
- 10. Applicable Regulations: Taking into consideration the criteria set forth in Chapter 18B of the Iowa Code, the Commission reviews all proposals to amend zoning boundaries or regulations within the City of Des Moines. Such amendments must be in conformance with the comprehensive plan for the City and designed to meet the criteria in 414.3 of the Iowa Code. The Commission may make recommendations to the City Council on conditions to be made in addition to the existing regulations so long as the subject property owner agrees to them in writing. The recommendation of the Commission will be forwarded to the City Council.

II. ADDITIONAL APPLICABLE INFORMATION

1. PlanDSM Creating Our Tomorrow: The City is requesting that the future land use designation for the property be amended from "Industrial" to "Low Density Residential." Plan DSM describes these designations as follows:

Industrial: Accommodates industrial development and limited supporting commercial uses. Development in this classification could have a large impact on adjoining properties and the environment which would need to be mitigated.

<u>Low Density Residential:</u> Areas developed with primarily single-family and two-family residential units with up to 6 dwelling units per net acre.

The subject area is currently zoned "I1" District. The Zoning Ordinance describes this district as "intended for general industrial uses, warehousing, and transportation

terminals." Building types allowed in this district by Chapter 135 include the General Building, Workshop/Warehouse, Civic Building and Principal-Use Parking Structure.

The City is proposing to rezone the area to the "N3a" District. The Zoning Ordinance describes this district as "intended to preserve the scale and character of residential neighborhoods developed predominantly during the 1950s, 1960s and 1970s, typically in the ranch or split-level style pursuant to House B building type in section 135-2.14 of this code. House Type B is the only building type allowed in this district by Chapter 135.

2. Planning and Design Ordinance: Any development must comply with all applicable Site Plan and Design regulations of the Chapter 135 Planning and Design Ordinance.

SUMMARY OF DISCUSSION

Srevoshi Chakraborty presented staff report and recommendation.

<u>Chris Draper</u> asked if there were any businesses within the residential area that would be affected by this change.

<u>Jason Van Essen</u> stated he wasn't aware of any active businesses within the residential area being rezoned.

Abby Chungath asked if there were any residential lots not included in this rezoning request.

Jason Van Essen stated no

<u>Chris Draper</u> asked if a homeowner was operating a business out of their home, would they be able to continue operating after the rezoning.

<u>Jason Van Essen</u> stated if they were established legally, they would have legal nonconforming rights.

CHAIRPERSON OPENED THE PUBLIC HEARING

<u>Jeff Witte</u>, 2501 Morton Avenue, stated the Fairmont Park Neighborhood Association is in favor of the rezoning. He asks for the commission to vote in favor of this request so residents of the area have the ability to make future improvements to their homes.

<u>Debra Wear</u>, 2112 E. 21st Street, stated the area is a residential area with approximately 136 homes and 85% of those are owner-occupied. She asks for this request to be taken before City Council and changed back to residential so residents are able to make improvements to their properties.

CHAIRPERSON CLOSED THE PUBLIC HEARING

COMMISSION ACTION:

Francis Boggus made a motion for approval of:

Part A) The requested "N3a" District be found not in conformance with the existing PlanDSM future land use designation of Industrial.

Part B) Approval of the request to amend the PlanDSM: Creating Our Tomorrow Comprehensive Plan to revise the future land use designation from Industrial to Low Density Residential.

Part C) Approval of the request to rezone the property from "I1" Industrial District to "N3a" Neighborhood District.

Motion passed: 11-0

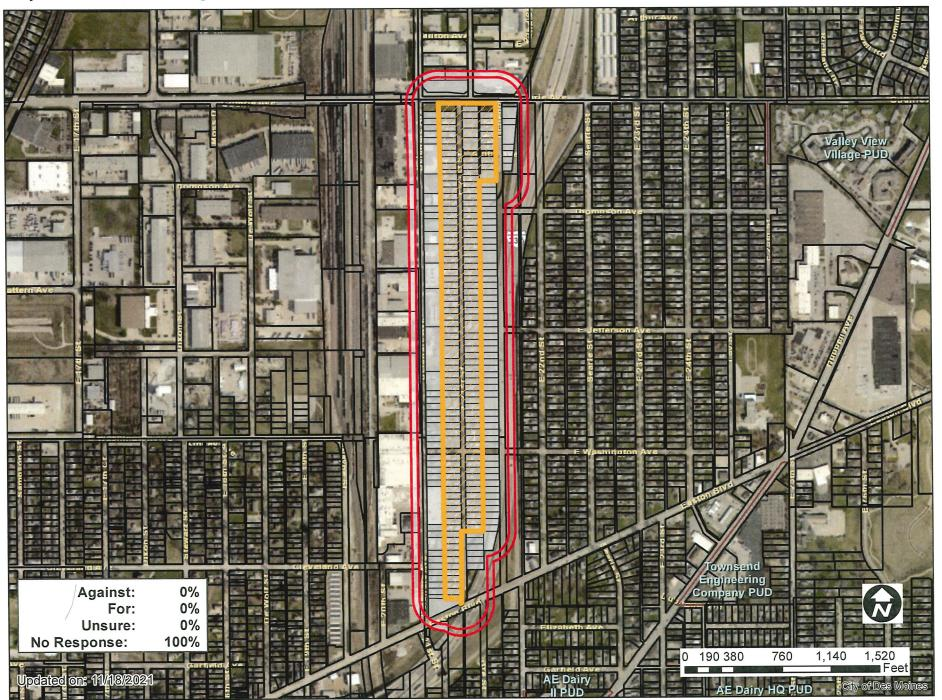
Respectfully submitted,

Bert Drost, AICP

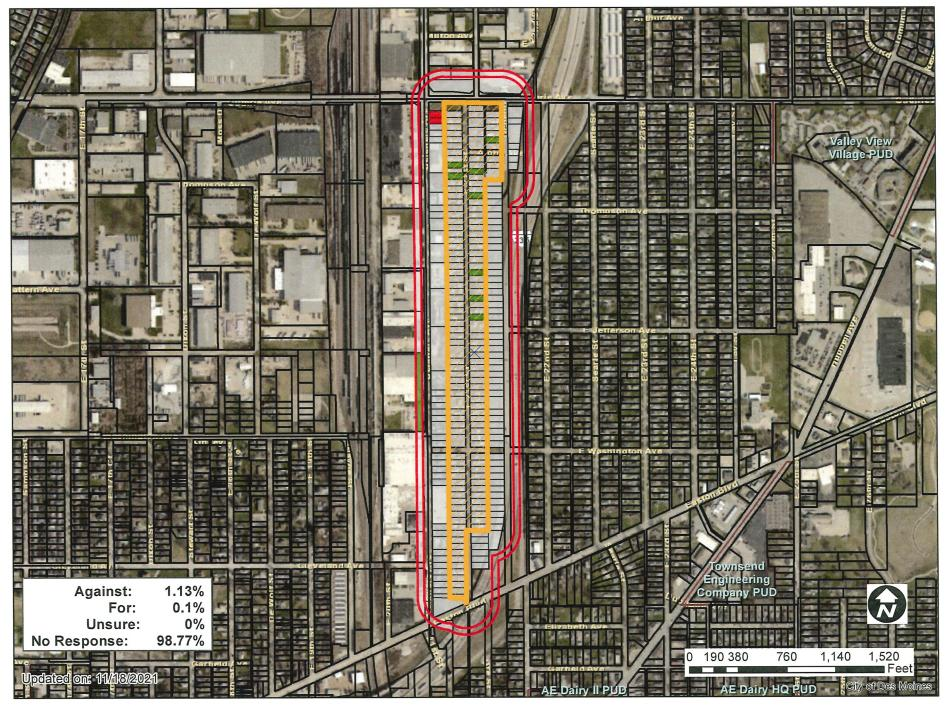
BANT


Planning & Urban Design Deputy Administrator

BAD:tjh



City Initiated Rezoning ZONG-2021-000035





Item: ZONG-2021-000035	_ Date:
Please mark one of the following	2, 5, 5, 6
I am in favor of the request	Staff Use Only
I am not in favor of the request	RECEIVED COMMUNITY DEVELOPMENT
Signature: Dobra Wear (Walke	NOV 1 6 2021
Name: Debra Wear	
Address: 2112 EZISTST	
Reason for opposing or approving this request may be	listed below:
There are approx. 136 homes or	more that is a
neighborhood not an in dustri	I district, we
are asking that we be chang	feel buck to Resident
mostly owner occupied a hom	Thank You
Item: ZONG-2021-000035	_ Date: 1110000000000000000000000000000000000
Please mark one of the following	Staff Use Only
I am in favor of the request	
I am not in favor of the request	RECEIVED COMMUNITY DEVELOPMENT
Signature: WWWW WWW WWW Name: NOW WWW.	NOV 1 6 2021
Address AUL ASSAULT	-
Reason for opposing or approving this request may be	listed below:
MODIUME OF DELL RECORDS TO	
	POTE THE CHAIR STEPPE
national us alturis correction	Thank you
Thursday of the state of the st	

. 1	Item: ZONG-2021-000035	Date: 11/13/2/
	Please mark one of the following I am in favor of the request Signature: Name:	Staff Use Only RECEIVED COMMUNITY DEVELOPMENT NOV 15 2021
	Address: 2501 Mortin Auz	-
	Reason for opposing or approving this request may be Fairmant Park Wrighton hood in Favor of the rezerois Jeff Witte President	1 Assoc. 15
	ZONG-2021-000035	
	Please mark one of the following	Staff Use Only
	I am not in favor of the request Signature: Earl Collaboration Name: EARL C ABULT Address: 2135	RECEIVED COMMUNITY DEVELOPMENT NOV 15 2021
	Reason for opposing or approving this request may be	e listed below:

	Item: ZONG-2021-000035	Date: Nav. 11, 2021
	Please mark one of the following	. (
	I am in favor of the request	Staff Use Only
	I am not in favor, of the request	
	M. (L)	RECEIVED
	Signature: Hent Chully Calecutor	COMMUNITY DEVELOPMENT
	Name: Loren W. Dudley (deceased)	NOV 1 5 2021
	Address: 2116 E. 21 St D.M. Towa	
	50317	
	Reason for opposing or approving this request may be li	sted below:
	70NC 2024 00000	
	ZONG-2021-000035	Date: 11 10 2 1
	Please mark one of the following	
•	am in favor of the request	Staff Use Only
	I am not in favor of the request	RECEIVED
	-	COMMUNITY DEVELOPMENT
	Signature:	NOV 1 5 2021
	Name: Adam Schwitters	
	Address: 2208 Tichenol ST	
	Decree for annexing or approxing this request may be li	stod bolow:
	Reason for opposing or approving this request may be li	sted below.
		· · · · · · · · · · · · · · · · · · ·

Item: ZONG-2021-000035 Da	te: 11 10 2 1			
Please mark one of the following I am in favor of the request I am not in favor of the request Signature:	Staff Use Only RECEIVED COMMUNITY DEVELOPMENT NOV 15 2021			
Reason for opposing or approving this request may be listed below:				
Item: Please mark one of the following I am in favor of the request I am not in favor of the request Signature: Name: CHERYL HAVES Address: 210 E 21 AM Ju 50317	Staff Use Only RECEIVED COMMUNITY DEVELOPMENT NOV 15 2021			
Reason for opposing or approving this request may be listed below: A showland have been an Ardustial				
It shouldn't have been an Industral area especially when assorting officere has us as hesekentral				
this as as besidential				

.

ZONG-2021-000035	Date: _// /10/2/
Please mark one of the form why	21 (51) 22-1-1
Tam in favor of the request	Staff Use Only
I am not in favor of the request	BECEIVED
Signature: Michael K 77000	COMMUNITY DEVELOPMENT NOV 15 2021
Name: Michaela Debra Moore	1/01 7 2 565
Address: Alao E als+	
Reason for opposing or approving this request may be lis	ted below:
Because this is our home	and we done
a got to this home. We a	wed here for
37 years and to paid for.	
Item: ZONG-2021-000035	Date:
Please mark one of the following	Staff Use Only
I am in favor of the request	,
Signature: Avoy L Color	RECEIVED COMMUNITY DEVELOPMENT
	GOIVIIVIOIVITTI DEVELOT MILLO
	NOV 1 5 2021
	i i
Name: Jerry L ColeUr	NOV 1 5 2021
Name: Jerry L ColeUr	NOV 1 5 2021
Name: Jerry L ColeUr	NOV 1 5 2021
Name: Jerry L ColeUr	NOV 1 5 2021

Please mark one of the following	
I am in favor of the request	Staff Use Only
I am not in favor of the request	tion liver are less the comme
Tall not in lavor of the request	COMMUNITY DEVELO
Signature:	NOV 15 202
Name: Daniel Anadondo	
Address: 2225 Delaware Me	
Reason for opposing or approving this request may be	listed below:
There are industrial grace	and that area
	ma 700:00
it should keep the san	The control
70NG 2004 20 20 20 20 20 20 20 20 20 20 20 20 20	
Item: ZONG-2021-000035 Please mark one of the following I am in favor of the request	Date: 11 / 11 / 702 Staff Use Only
Item: ZONG-2021-000035 Please mark one of the following I am in favor of the request	_ Date: _ \\
Item: ZONG-2021-000035 Please mark one of the following I am not in favor of the request Signature:	Date: _\\ / \\ / \/ \/ \/ \/ \/ \/ \/ \/ \/ \/
Item: ZONG-2021-000035 Please mark one of the following I am in favor of the request	Date: _\\ / (1 / 702 Staff Use Only RECEIVED COMMUNITY DEVELOPME
Item: ZONG-2021-000035 Please mark one of the following I am not in favor of the request Signature:	Date: _\\ / (1 / 702 Staff Use Only RECEIVED COMMUNITY DEVELOPME
Item: ZONG-2021-000035 Please mark one of the following I am in favor of the request Signature: Name: Daniel Accedondo	Staff Use Only RECEIVED COMMUNITY DEVELOPME NOV 1 5 2021
Item: ZONG-2021-000035 Please mark one of the following I am in favor of the request I am not in favor of the request Signature: Accedende Address: Z223 Delaure Accedende Reason for opposing or approving this request may be	Staff Use Only RECEIVED COMMUNITY DEVELOPME NOV 1 5 2021

	ltem:Da	ate:
· :	Please mark one of the following I am in favor of the request I am not in favor of the request	Staff Use Only RECEIVED COMMUNITY DEVELOPMENT
	Signature: Name:	NOV 1 7 2021
	Reason for opposing or approving this request may be liste	d below:
	Item: ZONG-2021-000035 Day Please mark one of the following I am in favor of the request	Staff Use Only
. ide	Signature: Name: Poble Report E. O'MARA Address: LOZO DELAMBRE MMZ	RECEIVED COMMUNITY DEVELOPMENT NOV 17 2021
	Reason for opposing or approving this request may be liste	ed below:

 ϵ

Item: ZONG-2021-000035 Please mark one of the following I am in favor of the request	Oate: //-/5-2 Staff Use Only
I am not in favor of the request Signature: AMU Mattingale	RECEIVED COMMUNITY DEVELOPMENT NOV 17 2021
Markety Connie Martindale Address: 1405 E 215 5	
Reason for opposing or approving this request may be list	ed below:
70NC 2024 000	
,	ate:
Please mark one of the following I am in favor of the request I am not in favor of the request	Staff Use Only
Signature:	RECEIVED COMMUNITY DEVELOPMENT NOV 17 2021
Name: <u>CQU KUPTUVU</u> Address: <u>2121 E 218+ S</u> +	
Reason for opposing or approving this request may be listed Should be Weighbounded district	aready!!!