



Date October 4, 2021

An Ordinance entitled, "AN ORDINANCE vacating segments of City of Des Moines Street rightof-way generally bounded by East Vine Street on the north, East Martin Luther King, Jr. Parkway on the south, Southeast 5th Street on the east, and Southeast 3rd Street on the west",

presented.

Moved by______ that this ordinance be considered and given first vote for passage.

FORM APPROVED:

(First of three required readings)

/s/ Lisa A. Wieland

Lisa A. Wieland Assistant City Attorney

COUNCIL ACTION	YEAS	NAYS	PASS	ABSENT	CERTIFICATE
COWNIE					
BOESEN					I, P. Kay Cmelik, City Clerk of said City hereby
GATTO					certify that at a meeting of the City Council of said City of Des Moines, held on the above date, among
GRAY					other proceedings the above was adopted.
MANDELBAUM					
VOSS					IN WITNESS WHEREOF, I have hereunto set my hand and affixed my seal the day and year first
WESTERGAARD					above written.
TOTAL					
MOTION CARRIED			APP	ROVED	
			I	Mayor	City Clerk

Prepared by: Lisa A. Wieland, Assistant City Attorney, 400 Robert D. Ray Drive, Des Moines, Iowa 50309 (515) 283-4124 Return to: City Clerk's Office, 400 Robert D. Ray Drive, Des Moines, Iowa 50309

ORDINANCE NO.

AN ORDINANCE vacating segments of City of Des Moines Street right-of-way generally bounded by East Vine Street on the north, East Martin Luther King, Jr. Parkway on the south, Southeast 5th Street on the east, and Southeast 3rd Street on the west.

WHEREAS, all prior requirements of law pertaining to the vacation of public right-of-way have been fully observed; and

WHEREAS, it is desirable that the public right-of-way herein described be vacated;

NOW, THEREFORE, BE IT ORDAINED by the City Council of the City of Des Moines, Iowa:

Sec. 1. That segments of City of Des Moines Street right-of-way generally bounded by East Vine Street on the north, East Martin Luther King, Jr. Parkway on the south, Southeast 5th Street on the east, and Southeast 3rd Street on the west, more specifically described as follows, be and are hereby vacated:

All that part of the alley Right of Way located in Block 7, Scott and Dean's Addition, an Official Plat now included in and forming a part of the City of Des Moines, Polk County, Iowa is described as follows:

Alley Right of Way lying between the southerly line of the vacated Raccoon Street Right of Way and the northerly line of the East Martin Luther King Jr Parkway Right of Way and between Lots 5 and 6, said Block 7. Area contains 1,130 square feet.

AND

That part of SE 4th Street Right of Way lying westerly of Block 17, Town of De Moine, an Official Plat now included in and forming a part of the City of Des Moines, Polk County, Iowa is described as follows:

Commencing at the northwest corner of said Block 17; thence South 15 degrees 03 minutes 44 seconds East, along the westerly line of said Block 17, a distance of 110.56 feet to the

point of beginning; thence South 74 degrees 50 minutes 39 seconds West, 0.57 feet; thence South 15 degrees 03 minutes 55 seconds East, 165.12 feet; thence North 74 degrees 46 minutes 32 seconds East, 0.56 feet to a point on said westerly line; thence North 15 degrees 03 minutes 44 seconds West, along said westerly line, a distance of 165.12 feet to the Point of Beginning.

Area contains 93 square feet.

BASIS OF BEARING: The orientation of this bearing system is based on the westerly line of Block 17. Said line bears North 15 degrees 03 minutes 44 seconds West.

IARCS - Zone 8

AND

That part of SE 4th Street Right of Way lying easterly of Block 5, Scott and Dean's Addition, an Official Plat now included in and forming a part of the City of Des Moines, Polk County, Iowa is described as follows:

Commencing at the northeast corner of said Block 5; thence South 15 degrees 03 minutes 42 seconds East, along the easterly line of said Block 5, a distance of 2.03 feet to the Point of Beginning; thence North 74 degrees 46 minutes 32 seconds East, 0.54 feet; thence South 15 degrees 03 minutes 55 seconds East, 271.52 feet; thence South 74 degrees 44 minutes 00 seconds West, 0.56 feet to a point on said easterly line; thence North 15 degrees 03 minutes 42 seconds West, along said easterly line, a distance of 271.52 feet to said Point of Beginning.

Area contains 148 square feet.

BASIS OF BEARING: The orientation of this bearing system is based on the easterly line of Block 5. Said line bears North 15 degrees 03 minutes 42 seconds West.

IARCS - Zone 8

AND

That part of SE 4th Street Right of Way lying westerly of Block 44, Town of De Moine, an Official Plat now included in and forming a part of the City of Des Moines, Polk County, Iowa is described as follows:

Beginning at the northwest corner of said Block 44; thence South 74 degrees 48 minutes 36 seconds West, 0.58 feet; thence South 15 degrees 03 minutes 55 seconds West, 91.87 feet; thence North 89 degrees 20 minutes 27 seconds East, 0.81 feet to a point on the westerly line of said Block 44; thence North 15 degrees 11 minutes 37 seconds West, on said westerly line, a distance of 92.07 feet to said Point of Beginning.

Area contains 63 square feet.

BASIS OF BEARING: The orientation of this bearing system is based on the West line Block 44. Said line bears North 15 degrees 11 minutes 37 seconds West.

IARCS - Zone 8

AND

That part of SE 5th Street right of way lying easterly of Lots 9 and 10, Block 44, Town of De Moine, an Official Plat, now included in and forming a part of the City of Des Moines, Polk County, Iowa is described as follows:

Beginning at the northeast corner of said Block 44; thence North 74 degrees 48 minutes 41 seconds East, 6.15 feet; thence South 15 degrees 00 minutes 20 seconds East, 111.88 feet; thence South 74 degrees 49 minutes 48 seconds West, 6.27 feet to a point on the easterly line of said Block 44; thence North 14 degrees 56 minutes 39 seconds West, along said easterly line, a distance of 111.88 feet to said Point of Beginning.

Area contains 695 square feet.

BASIS OF BEARING: The orientation of this bearing system is based on the East line Block 44. Said line bears North 14 degrees 56 minutes 39 seconds West.

IARCS - Zone 8

AND

That part of SE 4th Street Right of Way lying westerly of Block 31, Town of De Moine, an Official Plat now included in and forming a part of the City of Des Moines, Polk County, Iowa is described as follows:

Beginning at the southwest corner of said Block 31; thence South 74 degrees 47 minutes 47 seconds West, 0.74 feet; thence North 15 degrees 03 minutes 55 seconds West, 274.48 feet; thence North 74 degrees 44 minutes 00 seconds East, 1.24 feet to a point on the westerly line of said Block 31; thence South 14 degrees 57 minutes 38 seconds East along said westerly line, a distance of 274.48 feet to said Point of Beginning.

Area contains 271 square feet.

AND

That part of SE 5th Street Right of Way lying easterly of Block 31, Town of De Moine, an Official Plat included in and forming a part of the City of Des Moines, Polk County, Iowa is described as follows:

Beginning at the southeast corner of said Block 31; thence North 75 degrees 51 minutes 49 seconds East, 6.08 feet; thence North 14 degrees 57 minutes 22 seconds West, 274.95 feet; thence South 74 degrees 44 minutes 00 seconds West, 6.02 feet to a point on the easterly line of said Block 31; thence South 14 degrees 56 minutes 39 seconds East, along said easterly line, a distance of 274.83 feet to the Point of Beginning.

Area contains 1,664 square feet.

BASIS OF BEARING: The orientation of this bearing system is based on the East line Block 31. Said line bears South 14 degrees 56 minutes 39 seconds East.

IARCS - ZONE 8

AND

That part of SE 4th Street Right of Way lying westerly of Block 30, Town of De Moine, an Official Plat now included in and forming a part of the City of Des Moines, Polk County, Iowa is described as follows:

Commencing at the southwest corner of said Block 30; thence North 15 degrees 14 minutes 56 seconds West, 5.34 feet to the Point of Beginning; thence South 74 degrees 44 minutes 00 seconds West, 1.33 feet; thence North 15 degrees 03 minutes 55 seconds West, 271.46 feet; thence North 74 degrees 46 minutes 32 seconds East, 0.46 feet to a point on the westerly line of said Block 30; thence South 15 degrees 14 minutes 56 seconds East along said westerly line, a distance of 271.45 feet to said Point of Beginning.

Area contains 244 square feet.

AND

That part of SE 5th Street Right of Way lying easterly of Block 30, Town of De Moine, an Official Plat now included in and forming a part of the City of Des Moines, Polk County, Iowa is described as follows:

Commencing at the southeast corner of said Block 30; thence North 14 degrees 58 minutes 36 seconds West, 5.14 feet to the Point of Beginning; thence North 74 degrees 44 minutes 00 seconds East, 11.90 feet; thence North 14 degrees 57 minutes 22 seconds West, 271.21 feet; thence North 15 degrees 58 minutes 03 seconds West, 75.01 feet; thence South 74 degrees 46 minutes 32 seconds West, 10.96 feet; thence South 14 degrees 59 minutes 11 seconds East, 6.08 feet; thence South 15 degrees 11 minutes 10 seconds East, 70.50 feet to the northeast corner of said Block 30; thence South 14 degrees 58 minutes 36 seconds East, along the easterly line of said Block 30, a distance of 269.64 feet to said Point of Beginning.

Area contains 4,103 square feet.

BASIS OF BEARING: The orientation of this bearing system is based on the East line of Block 30. Said line bears South 14 degrees 58 minutes 36 seconds East.

IARCS - Zone 8

AND

That part of SE 5th Street Right of Way lying easterly of Block 17, Town of De Moine, an Official Plat now included in and forming a part of the City of Des Moines, Polk County, Iowa is described as follows:

Commencing at the northeast corner of said Block 17; thence South 14 degrees 59 minutes 11 seconds East, along the easterly line of said Block 17, a distance of 20.58 feet to the Point of Beginning; thence North 74 degrees 40 minutes 51 seconds East, 11.00 feet; thence South 14 degrees 58 minutes 44 seconds East, 254.73 feet; thence South 74 degrees 46 minutes 32 seconds West, 10.96 feet to a point on the easterly right of way line of SE 5th Street; thence North 14 degrees 59 minutes 11 seconds West, along said easterly right of way line, a distance of 254.71 feet to said Point of Beginning.

Area contains 2,796 square feet.

AND

That part of SE 5th Street Right of Way lying westerly of N 1/2 Market Square Town of De Moine, an Official Plat now included in and forming a part of the City of Des Moines, Polk County, Iowa is described as follows:

Commencing at the northwest corner of said N 1/2 Market Square; thence South 14 degrees 59 minutes 12 seconds East, along the westerly line of said N 1/2 Market Square, a distance of 21.00 feet to the Point of Beginning; thence South 74 degrees 40 minutes 51 seconds West, 13.00 feet; thence South 14 degrees 58 minutes 44 seconds East, 254.83 feet; thence North 74 degrees 46 minutes 32 seconds East, 13.03 feet to a point on the southerly extension of said westerly line; thence North 14 degrees 59 minutes 12 seconds West, along said southerly extension and along said westerly line, a distance of 254.85 feet to said Point of Beginning.

Area contains 3,317 square feet.

BASIS OF BEARING: The orientation of this bearing system is based on the easterly line of Block 17. Said line bears North 14 degrees 59 minutes 11 seconds West.

IARCS - Zone 8

AND

That part of SE 4th Street Right of Way lying between Blocks 31 and 44, Town of De Moine, an Official Plat now included in and forming a part of the City of Des Moines, Polk County, Iowa is described as follows:

Beginning at the northwest corner of said Block 44; thence South 74 degrees 48 minutes 36 seconds West, 0.58 feet; thence North 15 degrees 03 minutes 55 seconds West, 66.06 feet; thence North 74 degrees 47 minutes 47 seconds East, 0.74 feet to the southwest corner of said Block 31; thence South 14 degrees 55 minutes 59 seconds East, along the southerly extension of the easterly right of way line of SE 4th Street, a distance of 66.06 feet to the Point of Beginning.

Area contains 43 square feet.

AND

That part of SE 5th Street Right of Way lying between Blocks 31 and 44, Town of De Moine, an Official Plat now included in and forming a part of the City of Des Moines, Polk County, Iowa is described as follows:

Beginning at the northeast corner of said Block 44; thence North 74 degrees 48 minutes 41 seconds East, 6.15 feet; thence North 15 degrees 00 minutes 20 seconds West, 66.02 feet; thence South 75 degrees 51 minutes 49 seconds West, 6.08 feet to the southeast corner of said Block 31; thence South 14 degrees 56 minutes 39 seconds East, along the southerly extension of the westerly right of way line of SE 5th Street, a distance of 66.14 feet to the Point of Beginning.

Area contains 404 square feet.

BASIS OF BEARING: The orientation of this bearing system is based on the West line Block 44. Said line bears South 15 degrees 03 minutes 55 seconds East.

IARCS - Zone 8

Sec. 2. The City of Des Moines hereby reserves an easement upon the property described above for the continued use and maintenance of any utilities now in place, with the right of entry for servicing same.

Sec. 3. That the City Clerk is hereby authorized and directed to cause certified copies of this ordinance and proof of publication thereof together with proof of publication of the notice of the public hearing on this matter to be properly filed in the office of the Recorder of Polk County, Iowa.

Sec. 4. This ordinance shall be in full force and effect from and after its passage and publication as provided by law.

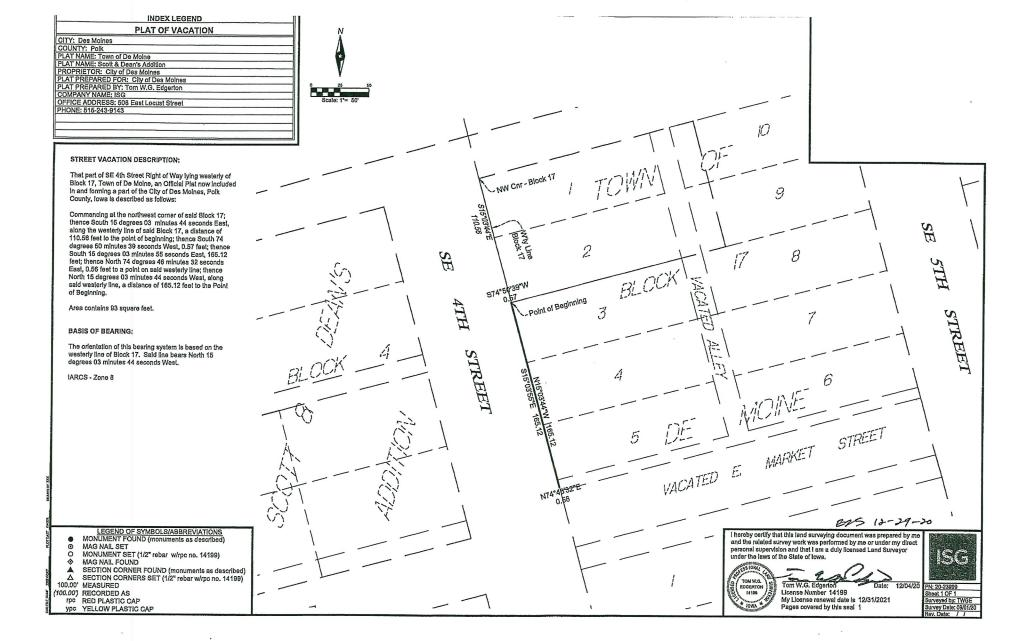
FORM APPROVED:

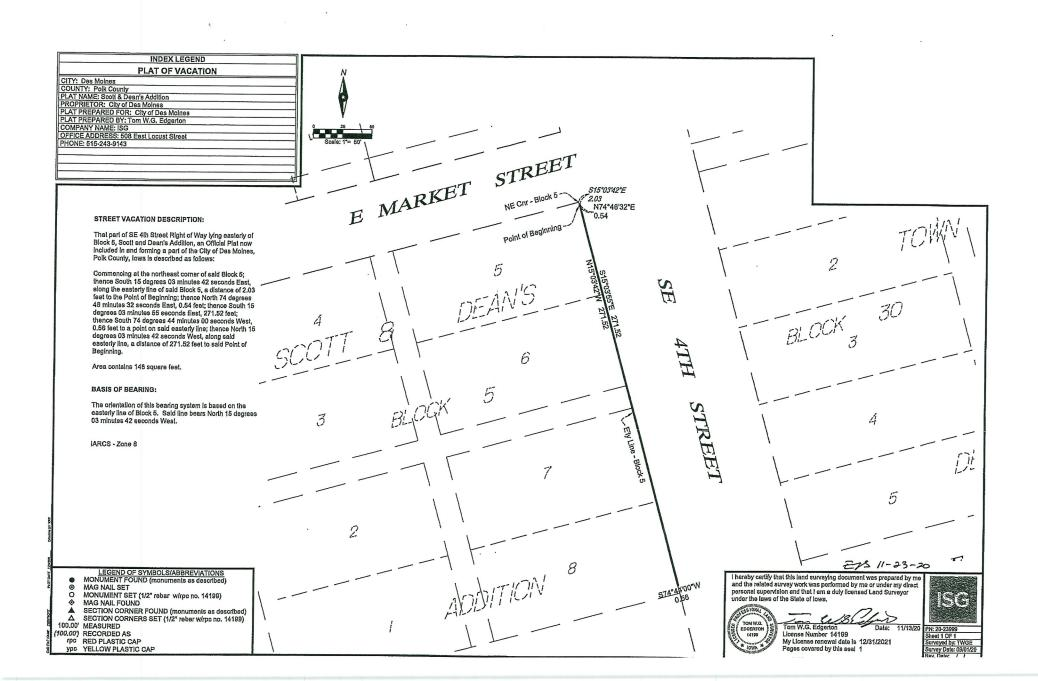
eland ia Lisa A. Wieland

Assistant City Attorney

PLAT OF VACATION CITY: Des Molnes COUNTY: Palk County PLAT NAME: South and Deam's Addition PROPRIETOR: City of Des Molnes PLAT PREPARED FOR: City of Des Molnes PLAT PREPARED FOR: City of Des Molnes PLAT PREPARED FOR: City of Des Molnes PLAT PREPARED FOR: City of Des Molnes PLAT PREPARED FOR: City of Des Molnes PLAT PREPARED FOR: City of Des Molnes PLAT PREPARED FOR: City of Des Molnes PLAT PREPARED FOR: City of Des Molnes PLAT PREPARED FOR: City of Des Molnes PLAT PREPARED FOR: City of Des Molnes PLAT PREPARED FOR: City of Des Molnes PLAT PREPARED FOR: City of Des Molnes PLAT PREPARED FOR: City of Des Molnes PLAT PREPARED FOR: City of Des Molnes PLAT PREPARED FOR: City of Des Molnes PLAT PREPARED FOR: City of Des Molnes OFFICE ADDRESS: 600 East Locust Street PHONE: 516-243-9143 DESCRIPTION: STREET VACATION DESCRIPTION:	
All that part of the alley Right of Way located in Block 7, Scott and Dean's Addition, an Official Plat now included in and forming a part o the City of Des Molnes, Polk County, Iowa is described as follows:	
Alley Right of Way lying between the southerly line of the vacated Raccoon Street Right of Way and the northerly line of the East Martin Luther King Jr Parkway Right of Way and between Lots 5 and 6, said Block 7.	1 2 DEFINIT B DEFINIT
Area contains 1,130 square feet.	
BASIS OF BEARING:	THE THE THE T
IARCS - Zone B	NACATED RACCOON STREET NACATED BLOCK 7 F T H H H H H H H H H H H H H
Decision of the second s	EAST MARTIN LUTHER KING JR PARKWAY
LEGEND OF SYMBOLS/ABBREVIATIONS MONUMENT FOUND (monuments as described) MAG NALL SET MAG NALL SET MAG NALL FOUND ASECTION CORNER FOUND (monuments as described) ASECTION CORNERS SET (1/2" rebar w/rpc no. 14199) 100.00" MEASURED (100.00" RESCORED AS rpc RED PLASTIC CAP ypc YELLOW PLASTIC CAP	Interest cartify that this land surveying document was prepared by ma and the related survey work was performed by me or under my direct personal supervision and that I me duly licensed Land Surveyor under the laws of the State of lows. Image: Total Content of the State of lows.
· ·	

с. Х





PLAT OF VACATION	
CITY: Des Molnes	
COUNTY: Polk County	
PLAT NAME: Town of De Moine	
PROPRIETOR: City of Des Moines	
PLAT PREPARED FOR: City of Des Molnes	
PLAT PREPARED BY: Tom W.G. Edgerton	
COMPANY NAME: ISG	
OFFICE ADDRESS: 508 East Locust Street	
PHONE: 515-243-9143	

That part of SE 4th Street Right of Way lying westerly of Block 44, Town of De Moine, an Official Plat now included in and forming a part of the City of Des Moines, Polk County, lowa is described as follows:

Beginning at the northwest corner of said Block 44; thence South 74 degrees 48 minutes 36 seconds West, 0.68 feel there South 15 degrees 03 minutes to seconds Vrest, 0.68 feel there South 15 degrees 03 minutes 55 seconds Wesl, 91.87 feel; thence North 99 degrees 20 minutes 27 seconds East, 0.81 feet to a point on the westerly line of said Block 44; thence North 15 degrees 11 minutes 37 seconds West, on said westerly line, a distance of 92.07 feet to said Point of Beginning,

Area contains 63 square feet.

BASIS OF BEARING:

The orientation of this bearing system is based on the West line Block 44. Said line bears North 15 degrees 11 minutes 37 seconds West.

LEGEND OF SYMBOLS/ABBREVIATIONS MONUMENT FOUND (monuments as described)

MONUMENT SET (1/2" rebar wirpc no. 14199)

IARCS - Zone 8

•

Ó

٢

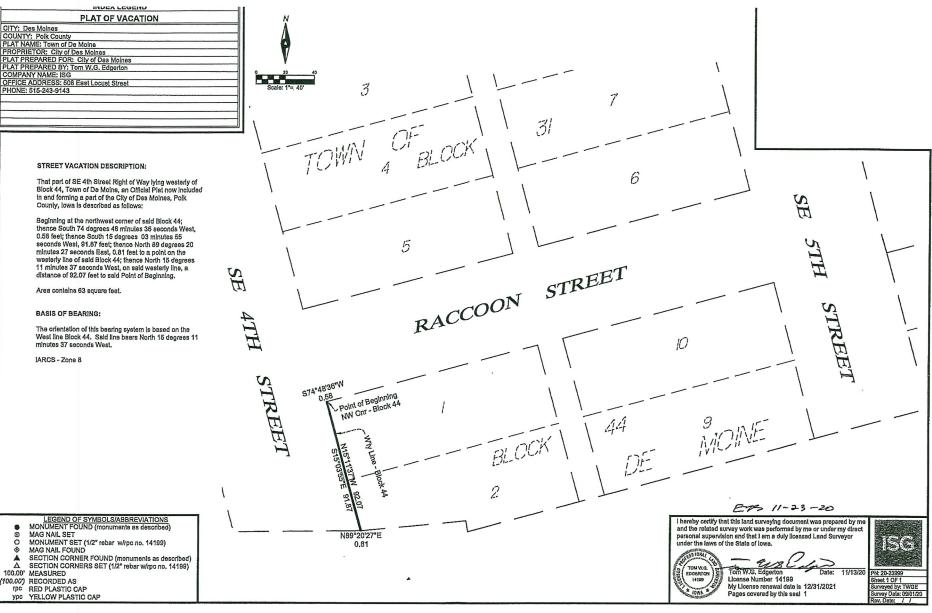
MAG NAIL SET

(100.00) RECORDED AS

IPC RED PLASTIC CAP

YPC YELLOW PLASTIC CAP

MAG NAIL FOUND



INVEA LEVENU	1
PLAT OF VACATION	
CITY: Des Molnes	
COUNTY: Polk County	
PLAT NAME: Town of De Molne	
PROPRIETOR: City of Des Moines	
PLAT PREPARED FOR; City of Des Moines	
PLAT PREPARED BY: Tom W.G. Edgerlon	
COMPANY NAME: ISG	
OFFICE ADDRESS: 508 East Locust Street	
PHONE: 515-243-9143	

That part of SE 5th Street right of way lying easterly of Lots 9 and 10, Block 44, Town of De Moine, an Official Plat, now included in and forming a part of the City of Des Moines, Polk County, Iowa is described as follows:

Beginning at the northeast corner of said Block 44; thence North 74 degrees 48 minutes 41 seconds Eest, 6.15 fest; thence South 15 degrees 00 minutes 20 seconds East, 111.88 fest; thence South 74 degrees 40 minutes 48 seconds West, 6.27 fest to a point on the easterly line of said Block 44; thence North 14 degrees 56 minutes 38 seconds West, along said easterly line, a distance of 11.88 fest to said Point of Beginning.

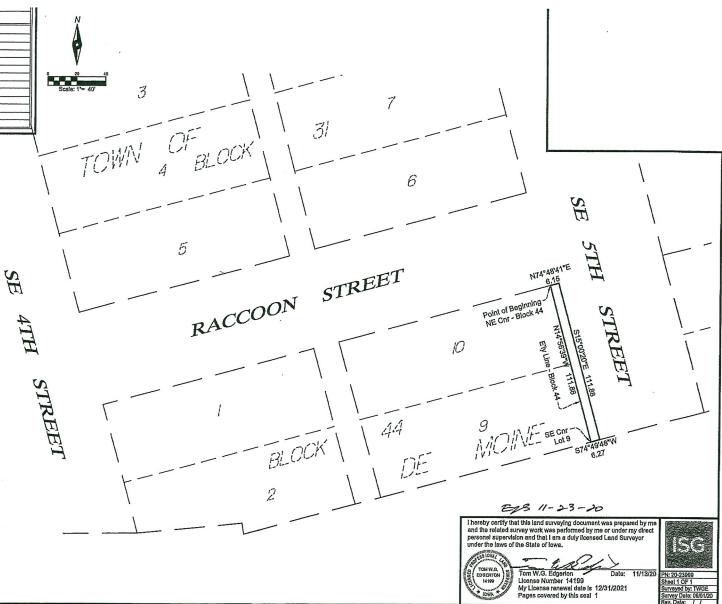
Area contains 695 square feet.

BASIS OF BEARING:

The orientation of this bearing system is based on the East line Block 44. Said line bears North 14 degrees 56 minutes 39 seconds West.

IARCS - Zone 8





PLAT OF VACATION	
CITY: Des Moines	
COUNTY: Polk County	
PLAT NAME: Town of De Moine	
PROPRIETOR: City of Des Moines	
PLAT PREPARED FOR: City of Des Moines	
PLAT PREPARED BY: Tom W.G. Edgerton	
COMPANY NAME: ISG	
OFFICE ADDRESS: 508 East Locust Street	
PHONE: 515-243-9143	

Thal part of SE 4lh Street Right of Way lying westerly of Block 31, Town of De Moine, an Official Plat now included In and forming a part of the City of Des Moines, Polk County, Iowa Is described as follows;

Beginning at the southwest comer of said Block 31; thence South 74 degrees 47 minutes 47 seconds West, 0.74 feet; thence North 15 degrees 03 minutes 55 seconds West, 274.48 feet; thence North 74 degrees 44 minutes 00 seconds East; 1.24 feet to a point on the westerly line of said Block 31; thence South 14 degrees 57 minutes 38 seconds East; ald Point of Beginning.

Area contains 271 square feel.

AND

That part of SE 5th Street Right of Way lying easterty of Block 31, Town of De Moine, an Official Plat Included in and forming a part of the City of Des Moines, Polk County, low as described as follows:

Beginning at the southeast corner of said Block 31; thence North 75 degrees 51 minutes 49 seconds East, 6.08 feet; thence North 14 degrees 57 minutes 22 seconds West, 274.95 feet; thence South 74 degrees 44 minutes 00 seconds West, 6.02 feet to a point on the easterly line of said Block 31; thence South 14 degrees 66 minutes 09 seconds East, along said easterly line, a distance of 274.63 feet to the Point of Beginning.

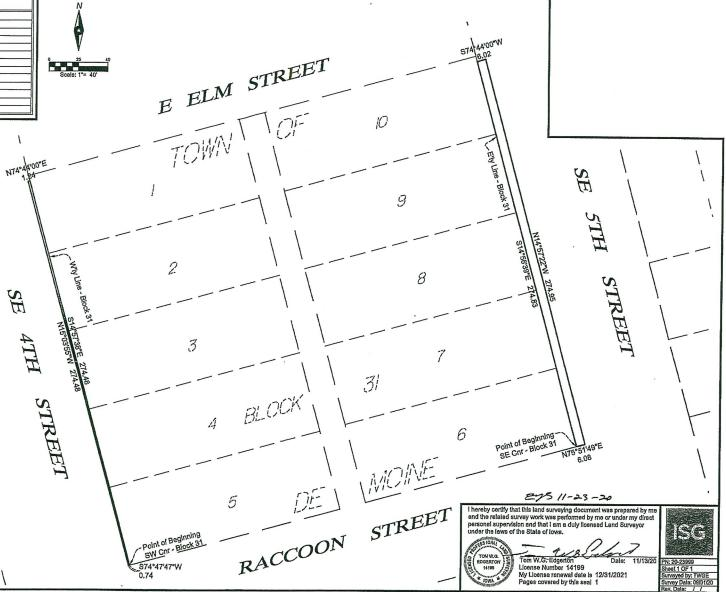
Area contains 1,664 square feet.

BASIS OF BEARING:

The orientation of this bearing system is based on the East line Block 31. Said line bears South 14 degrees 56 minutes 39 seconds East.

IARCS - ZONE 8

H			
		LEGEND OF SYMBOLS/ABBREVIATIONS	1
ł	•	MONUMENT FOUND (monuments as described)	
1	0	MAG NAIL SET	
ļ	0	MONUMENT SET (1/2" rebar w/rpc no. 14199)	
	٢	MAG NAIL FOUND	
		SECTION CORNER FOUND (monumenis as described)	1
	Δ	SECTION CORNERS SET (1/2" rebar w/rpc no. 14199)	
	100.00'	MEASURED	· ·
	(100.007)	RECORDED AS	
	rpc	RED PLASTIC CAP	
į	ypc	YELLOW PLASTIC CAP	1



INDEX LEGEND	
PLAT OF VACATION	
CITY: Des Moines	
COUNTY: Polk	
PLAT NAME: Town of De Moine	
PROPRIETOR: City of Des Molnes	
PLAT PREPARED FOR: City of Des Molnes	
PLAT PREPARED BY: Tom W.G. Edgerton	
COMPANY NAME: ISG	
OFFICE ADDRESS: 508 East Locust Street	
PHONE: 515-243-9143	

That part of SE 4lh Street Right of Way lying westerly of Block 30, Town of De Moine, an Official Plat now included in and forming a part of the City of Des Moines, Polk County, Iowa is described as follows:

Commancing at the southwest corner of said Block 30; thence North 15 degrees 14 minutes 56 seconds West, 5,34 feet to the Point of Beginning; thence South 74 degrees 44 minutes 05 seconds West, 1.33 feet; thence North 16 degrees 40 minutes 55 seconds West, 271 46 feet; thence North 74 degrees 46 minutes 32 seconds East, 0.45 feet to a point on the westerly line of said Block 30; thence South 15 degrees 14 minutes 55 seconds East along said westerly line, a distance of 271.45 feet to said Point of Beginning.

Area contains 244 square feet,

AND

That part of SE 5th Street Right of Way lying easterly of Block 30, Town of De Moine, an Official Plat now included in and forming a part of the City of Des Moines, Polk County, Iowa is described as follows:

Commencing at the southeast corner of said Block 30; thence North 14 degrees 58 minutes 36 seconds West, 5.14 feet to the Point of Beginning; thence North 74 degrees 44 minutes 00 seconds East, 11:80 feet; thence North 14 degrees 57 minutes 02 seconds West, 271.21 feet; thence North 15 degrees 68 minutes 03 seconds West, 75.01 feet; thence South 74 degrees 46 minutes 03 seconds West, 0.08 feet; thence South 14 degrees 59 minutes 11 seconds East, 6.08 feet; thence South 14 degrees 59 minutes 11 seconds East, 70.50 feet to the northeast corner of said Block 30; thence South 14 degrees 58 minutes 16 seconds East, 8.08 feet; thence South 14 degrees 40 Hords 20 seconds East, 70.50 feet to the northeast corner of said Block 30; thence South 14 degrees 56 minutes 36 seconds East, along the easterly line of said Block 30; befare 01 easterly line 04 set

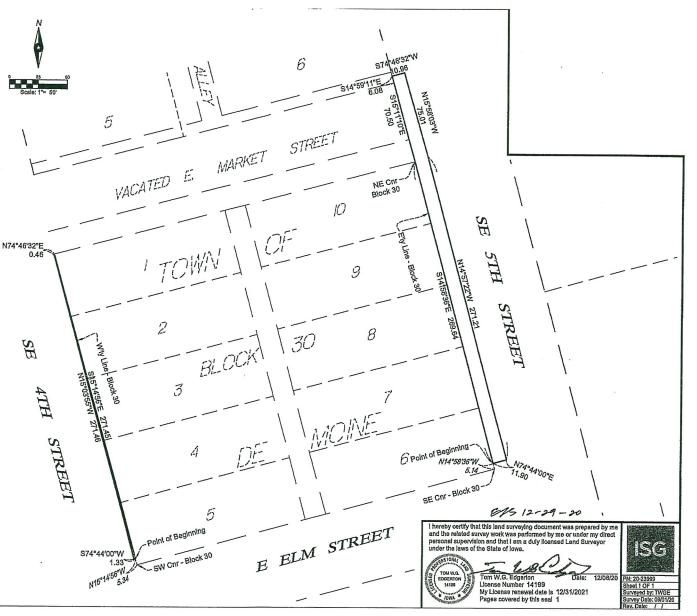
Area contains 4,103 square feel.

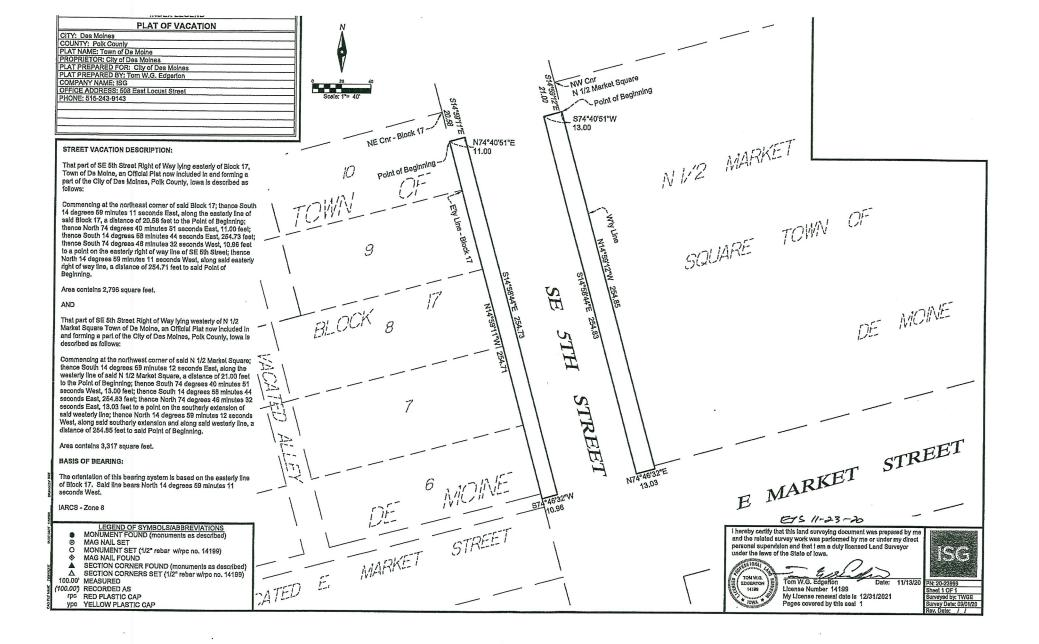
BASIS OF BEARING:

The orientation of this bearing system is based on the East line of Block 30. Said line bears South 14 degrees 58 minutes 38 seconds East.

IARCS - Zone 8

	LEGEND OF SYMBOLS/ABBREVIATIONS	1
۲	MONUMENT FOUND (monuments as described)	
۲	MAG NAIL SET	
0	MONUMENT SET (1/2" rebar w/rpc no. 14199)	
۲	MAG NAIL FOUND	
	SECTION CORNER FOUND (monuments as described)	
Δ	SECTION CORNERS SET (1/2" rebar w/rpc no. 14199)	
100.00'	MEASURED	
100.00)	RECORDED AS	
rpc	RED PLASTIC CAP	
урс	YELLOW PLASTIC CAP	





PLAT OF VACATION	
CITY: Des Moines	
COUNTY: Polk County	
PLAT NAME: Town of De Molne	
PROPRIETOR: City of Des Molnes	
PLAT PREPARED FOR: City of Des Molnes	
PLAT PREPARED BY: Tom W.G. Edgerton	
COMPANY NAME: ISG	
OFFICE ADDRESS: 508 East Locust Street	
PHONE: 515-243-9143	

That part of SE 4th Street Right of Way lying between Blocks 31 and 44, Town of De Molne, an Official Plat now included in and forming a part of the City of Das Molnes, Polk County, Iowa is described as follows:

Beginning at the northwest corner of said Block 44; thence South 74 degrees 48 minutes 36 seconds West, 0.68 feet; thence North 15 degrees 03 minutes 55 seconds West, 0.68 feet; thence North 74 degrees 47 minutes 47 seconds East, 0.74 feet to the southwest corner of said Block 31; thence South 14 degrees 55 minutes 59 seconds East, along the southerly extension of the easterly right of way line of SE 4th Street, a distance of 66.06 feet to the Point of Beginning.

Area contains 43 square feet.

AND

Thal part of SE 5th Street Right of Way lying between Blocks 31 and 44, Town of De Moine, an Official Plat now included in and forming a part of the City of Des Moines, Polk County, Iowa is described as follows:

Beginning at the northeast corner of said Block 44; thence North 74 degrees 4B minutes 41 seconds East, 6.15 feat; thence North 15 degrees 00 minutes 20 seconds West, 66.02 feet; thence South 75 degrees 51 minutes 49 seconds West, 6.08 feet to the southeast corner of said Block 31; thence South 14 degrees 56 minutes 39 seconds East, along the southerly extension of the westerly right of way line of SE 5th Street, a distance of 66.14 feet to the Point of Beginning.

Area contains 404 square feet.

BASIS OF BEARING:

The orientation of this bearing system is based on the West line Block 44. Said line bears South 15 degrees 03 minutes 55 seconds East.

IARCS - Zone 8

LEGEND OF SYMBOLS/ABBREVIATIONS MONUMENT FOUND (monuments as described) . 0 MAG NAIL SET 0 MONUMENT SET (1/2" rebar w/rpc no. 14199) ٢ MAG NAIL FOUND SECTION CORNER FOUND (monuments as described) ٨ SECTION CORNERS SET (1/2" rebar w/rpc no. 14199) 100.00' MEASURED 100.00") RECORDED AS rpc RED PLASTIC CAP YPC YELLOW PLASTIC CAP

