

Agenda Item Number

Date August 23, 2021

An Ordinance entitled, "AN ORDINANCE vacating a 6.5-foot by 43.0-foot segment of surface rights and an 11.0-foot by 9.75-foot segment of subsurface rights in Watson Powell Jr. Way right-of-way adjoining 524 4th Street",

presented.

Moved by______ that this ordinance be considered and given first vote for passage.

FORM APPROVED:

Lisa A. Wieland

Assistant City Attorney

(First of three require	red readings)
-------------------------	---------------

COUNCIL ACTION	YEAS	NAYS	PASS	ABSENT	CERTIFICATE
COWNIE					
BOESEN					 I, P. Kay Cmelik, City Clerk of said City hereby certify that at a meeting of the City Council of said City of Des Moines, held on the above date, among other proceedings the above was adopted. IN WITNESS WHEREOF, I have hereunto set my hand and affixed my seal the day and year first above written.
GATTO					
GRAY					
MANDELBAUM					
VOSS					
WESTERGAARD					
TOTAL					
MOTION CARRIED			APP	PROVED	
			1	Mayor	City Clerk

Prepared by: Lisa A. Wieland, Assistant City Attorney, 400 Robert D. Ray Drive, Des Moines, Iowa 50309 (515) 283-4124 Return to: City Clerk's Office, 400 Robert D. Ray Drive, Des Moines, Iowa 50309

ORDINANCE NO.

AN ORDINANCE vacating a 6.5-foot by 43.0-foot segment of surface rights and an 11.0-foot by 9.75-foot segment of subsurface rights in Watson Powell Jr. Way right-of-way adjoining 524 4th Street.

WHEREAS, all prior requirements of law pertaining to the vacation of public right-of-way have been fully observed; and

WHEREAS, it is desirable that the public right-of-way herein described be vacated;

NOW, THEREFORE, BE IT ORDAINED by the City Council of the City of Des Moines, Iowa:

Sec. 1. That a portion 6.5-foot by 43.0-foot segment of surface rights and an 11.0-foot by 9.75-foot segment of subsurface rights in Watson Powell Jr. Way right-of-way adjoining 524 4th Street, more specifically described as follows, be and is hereby vacated:

Surface Vacation:

A rectangular shaped portion of the Watson Powell Jr. Way Right of Way north of and adjacent to Lot 13, The New Y.M.C.A. Plat, an Official Plat, Des Moines, Polk County, Iowa, more particularly described as follows: Commencing at the northeast corner of said Lot 13; thence N89°33'20"W along the south Right of Way line of said Watson Powell Jr. Way, a distance of 55.24 feet to the point of beginning; thence continuing N89°33'20"W along said Right of Way line, a distance of 43.00 feet; thence N00°26'40"E, a distance of 6.50 feet; thence S89°33'20'E, a distance of 43.00 feet; thence S00°26'40"W, a distance of 6.50 feet to the point of beginning. Easement contains 280 square feet.

Subsurface Vacation:

A rectangular shaped portion of the Watson Powell Jr. Way Right of Way north of and adjacent to Lot 13, The New Y.M.C.A. Plat, an Official Plat, Des Moines, Polk County, Iowa, more particularly described as follows: Commencing at the northeast corner of said Lot 13; thence N89°33'20"W along the south Right of Way line of said Watson Powell Jr. Way, a distance of 59.00 feet to the point of beginning; thence continuing N89°33'20"W along said Right of Way line, a distance of 9.75 feet; thence N00°26'49"E, a distance of 11.00 feet; thence S89°33'20'E, a

distance of 9.75 feet; thence S00°26'49"W, a distance of 11.00 feet to the point of beginning. Easement contains 107 square feet.

Sec. 2. The City of Des Moines hereby reserves an easement upon the property described above for the continued use and maintenance of any utilities now in place, with the right of entry for servicing same.

Sec. 3. That the City Clerk is hereby authorized and directed to cause certified copies of this ordinance and proof of publication thereof together with proof of publication of the notice of the public hearing on this matter to be properly filed in the office of the Recorder of Polk County, Iowa.

Sec. 4. This ordinance shall be in full force and effect from and after its passage and publication as provided by law.

FORM APPROVED:

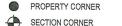
Change UA

Lisa A. Wieland Assistant City Attorney

VACATION EXHIBIT

SURFACE VACATION

LEGEND:



- MEASURED DISTANCE M
- PLATTED DISTANCE P
- D DEEDED DISTANCE
- PRA PREVIOUSLY RECORDED AS
- ROW RIGHT OF WAY
- POINT OF COMMENCEMENT POC
- POINT OF BEGINNING POB

VACATION DESCRIPTION:

A rectangular shaped portion of the Watson Powell Jr. Way Right of Way north of and adjacent to Lot 13, The New Y.M.C.A. Plat, an Official Plat, Des Moines, Polk County, Iowa, more particularly described as follows: Commencing at the northeast corner of said Lot 13; thence N89°33'20"W along the south Right of Way line of said Watson Powell Jr. Way, a distance of 55.24 feet to the point of beginning; thence continuing N89°33'20"W along said Right of Way line, a distance of 43.00 feet; thence N00°26'40"E, a distance of 6.50 feet; thence S89°33'20'E, a distance of 43.00 feet; thence S00°26'40"W, a distance of 6.50 feet to the point of beginning.

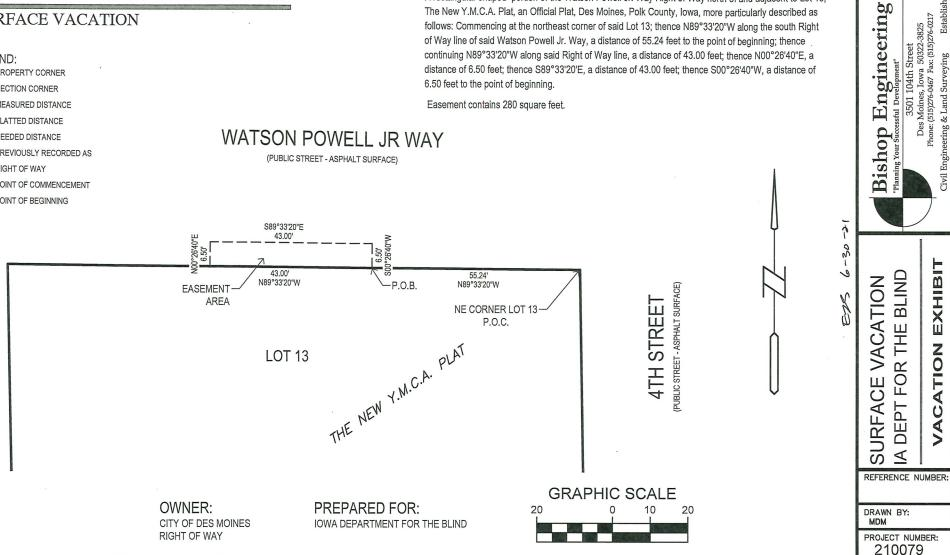
Established 1959

3501 104th Street Des Moines, Iowa 50322-3825 Phone: (515)276-0467 Fax: (515)276-0217

ssful Dev

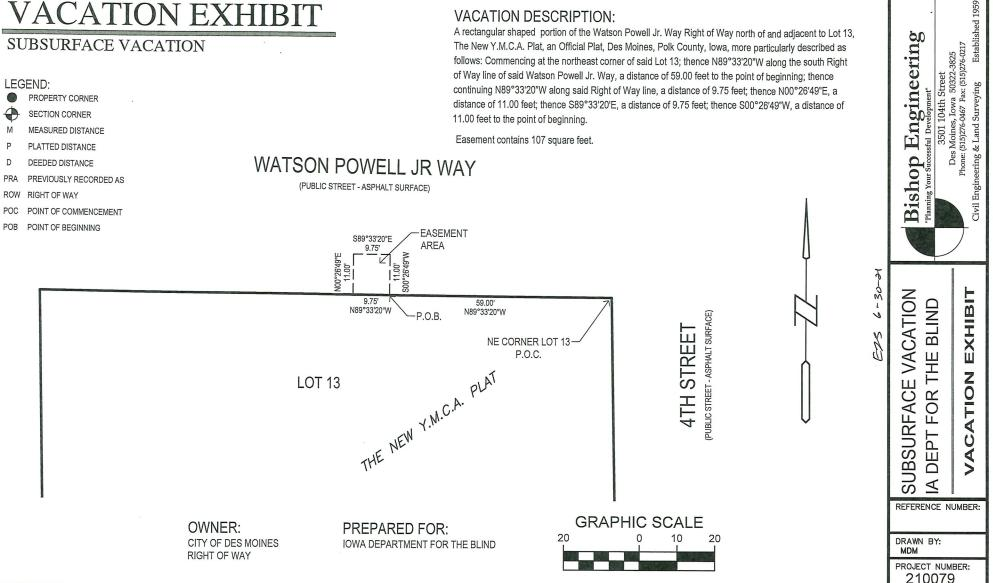
Easement contains 280 square feet.

WATSON POWELL JR WAY (PUBLIC STREET - ASPHALT SURFACE)



VACATION EXHIBIT

SUBSURFACE VACATION



VACATION DESCRIPTION:

A rectangular shaped portion of the Watson Powell Jr. Way Right of Way north of and adjacent to Lot 13, The New Y.M.C.A. Plat, an Official Plat, Des Moines, Polk County, Iowa, more particularly described as follows: Commencing at the northeast corner of said Lot 13; thence N89°33'20"W along the south Right