

Agenda Item Number

Date August 9, 2021

An Ordinance entitled, "AN ORDINANCE vacating portions of Southeast 3rd Street and Southeast 4th Street right-of-way",

presented.

Moved by______ that this ordinance be considered and given first vote for passage.

FORM APPROVED:

(First of three required readings)

Oral

Lisa A. Wieland Assistant City Attorney

COUNCIL ACTION	YEAS	NAYS	PASS	ABSENT	CERTIFICATE
COWNIE					I, P. Kay Cmelik, City Clerk of said City hereby certify that at a meeting of the City Council of said City of Des Moines, held on the above date, among other proceedings the above was adopted. IN WITNESS WHEREOF, I have hereunto set my hand and affixed my seal the day and year first above written.
BOESEN					
GATTO					
GRAY					
MANDELBAUM					
VOSS					
WESTERGAARD					
TOTAL					
MOTION CARRIED			APP	ROVED	
Mayor					City Clerk

Prepared by: Lisa A. Wieland, Assistant City Attorney, 400 Robert D. Ray Drive, Des Moines, Iowa 50309 (515) 283-4124 Return to: City Clerk's Office, 400 Robert D. Ray Drive, Des Moines, Iowa 50309

ORDINANCE NO.

AN ORDINANCE vacating portions of Southeast 3rd Street and Southeast 4th Street right-of-way.

WHEREAS, all prior requirements of law pertaining to the vacation of public right-of-way have been fully observed; and

WHEREAS, it is desirable that the public right-of-way herein described be vacated;

NOW, THEREFORE, BE IT ORDAINED by the City Council of the City of Des Moines, Iowa:

Sec. 1. That portions of Southeast 3rd Street and Southeast 4th Street right-of-way, more specifically described as follows, be and is hereby vacated:

Legal Description – SE 3rd Street

A PART OF SOUTHEAST 3RD STREET RIGHT OF WAY LYING BETWEEN BLOCK 7 AND BLOCK N IN SCOTT & DEAN'S ADDITION, AN OFFICIAL PLAT, ALL NOW INCLUDED IN AND FORMING A PART OF THE CITY OF DES MOINES, POLK COUNTY, IOWA, AND MORE PARTICULARLY DESCRIBED AS FOLLOWS:

BEGINNING AT THE NORTHWEST CORNER OF SAID BLOCK 7; THENCE SOUTHEASTERLY ALONG THE WESTERLY LINE OF SAID BLOCK 7 TO THE NORTH RIGHT OF WAY LINE OF EAST MARTIN LUTHER KING JR PARKWAY; THENCE WEST ALONG SAID NORTH RIGHT OF WAY LINE OF EAST MARTIN LUTHER KING JR PARKWAY TO THE EASTERLY LINE OF SAID BLOCK N; THENCE NORTHWESTERLY ALONG SAID EASTERLY LINE OF SAID BLOCK N TO THE NORTHEAST CORNER OF SAID BLOCK N; THENCE EAST ALONG A STRAIGHT LINE, SAID STRAIGHT LINE BEING ALSO THE SOUTH RIGHT OF WAY LINE OF VACATED RACCOON STREET, TO THE NORTHWEST CORNER OF SAID BLOCK 7 AND TO THE POINT OF BEGINNING, AND CONTAINING APPROXIMATELY 0.06 ACRES (2,703 SQUARE FEET).

AND

Legal Description - SE 4th Street

The westerly 0.57 feet of SE 4th Street Right of Way lying between Block 6, Scott and Dean's Addition, an Official Plat now included in and forming a part of the City of Des Moines and Block 31, Town of De Moine, an Official Plat now included in and forming a part of the City of Des Moines, Polk County, Iowa excepting the northerly 4.12 feet.

And,

The westerly 0.57 feet of SE 4th Street Right of Way lying between Blocks 6 and Q, Scott and Dean's Addition, an Official Plat included in and forming a part of the City of Des Moines, Polk County, Iowa. Area contains 194 square feet.

IARCS - Zone 8

AND

That part of SE 4th Street Right of Way lying easterly of Block 7, Scott and Dean's Addition, an Official Plat now included in and forming a part of the City of Des Moines, Polk County, Iowa is described as follows:

Beginning at the northeast corner of said Block 7; thence North 74 degrees 42 minutes 06 seconds East, 0.57 feet; thence South 15 degrees 04 minutes 35 seconds East, 70.23 feet; thence South 89 degrees 20 minutes 27 seconds West, 0.42 feet to a point on the easterly line of said Block 7; thence North 15 degrees 12 minutes 40 seconds West, along said easterly line, a distance of 70.12 feet to said Point of Beginning. Area contains 35 square feet.

BASIS OF BEARING:

The orientation of this bearing system is based on the easterly line of Block 7. Said line bears North 15 degrees 12 minutes 40 seconds West.

IARCS - Zone 8

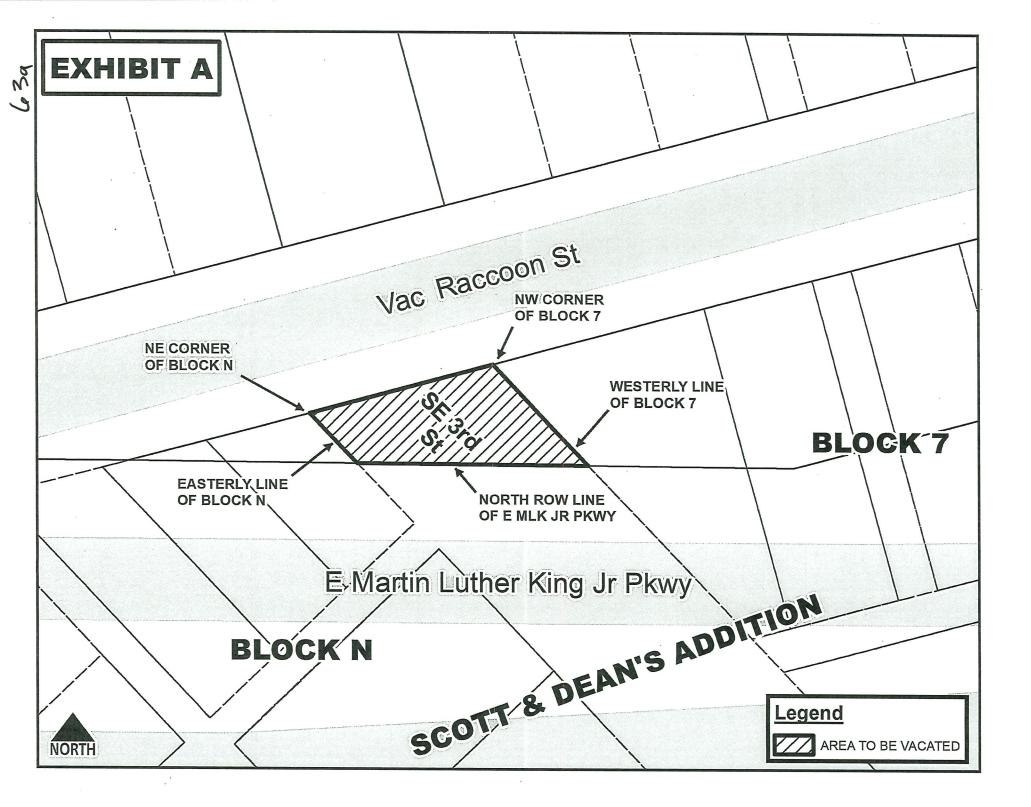
Sec. 2. The City of Des Moines hereby reserves an easement upon the property described above for the continued use and maintenance of any utilities now in place, with the right of entry for servicing same.

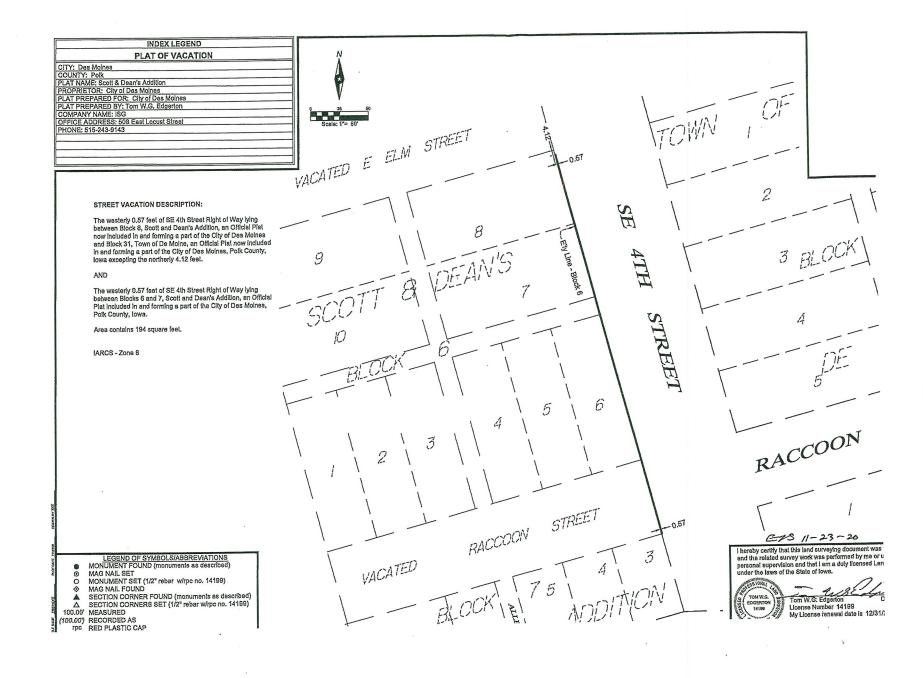
Sec. 3. That the City Clerk is hereby authorized and directed to cause certified copies of this ordinance and proof of publication thereof together with proof of publication of the notice of the public hearing on this matter to be properly filed in the office of the Recorder of Polk County, Iowa.

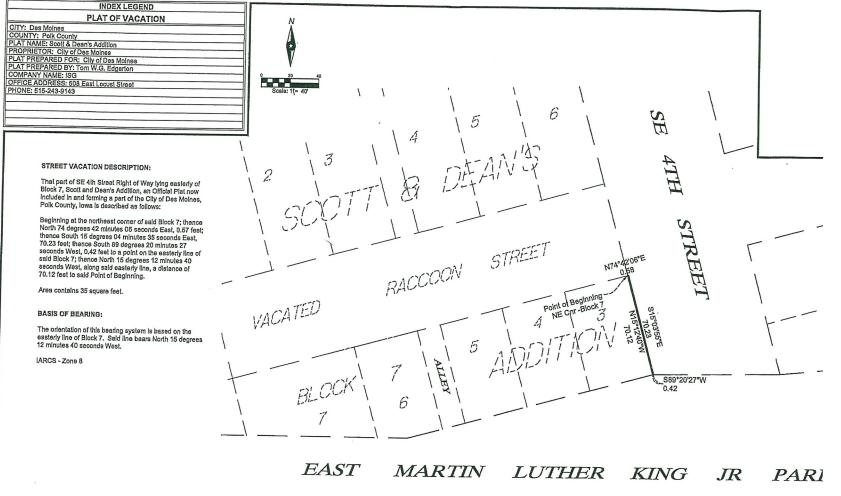
Sec. 4. This ordinance shall be in full force and effect from and after its passage and publication as provided by law.

FORM APPROVED:

Divar Cice Cand Ersa A. Wieland Assistant City Attorney







LEGEND OF SYMBOLS/ABBREVIATIONS MONUMENT FOUND (monuments as described) . õ MAG NAIL SET MONUMENT SET (1/2" rebar w/rpc no. 14199) 0 ۲ MAG NAIL FOUND

- SECTION CORNER FOUND (monuments as describely A SECTION CORNERS SET (1/2" rebar w/rpc no. 14199) SECTION CORNER FOUND (monuments as described) 100.00' MEASURED (100.00) RECORDED AS
- TPC RED PLASTIC CAP

EPS 11-23-21 I hereby certify that this land surveying document was |

and the related survey work was performed by me or u personal supervision and that I am a duly licensed Lan-under the laws of the State of Iowa. E TOM W.G

Tom W.G. Edgerion License Number 14199 EDGERTON 14199 0 Mul loanse renewal date to 19/21/5