Roll Call Number	Agenda Item Number
	25
Date February 8, 2021	

RESOLUTION SETTING HEARING ON REQUEST FROM JOPPA, LLC (OWNER) TO AMEND PLANDSM FUTURE LAND USE DESIGNATION AND TO REZONE PROPERTY LOCATED AT 1010 13TH STREET

WHEREAS, the City Plan and Zoning Commission has advised that at a public hearing held on January 21, 2021, its members voted 14-0 in support of a motion to recommend APPROVAL of a request from JOPPA, LLC (Owner), represented by Curtis Carlson (officer), to amend the PlanDSM: Creating Our Tomorrow future land use designation for real property locally known as 1010 13th Street ("Property") from Low Density Residential to Low-Medium Density Residential to allow rezoning to 'N5-2' Neighborhood District to allow the property to be developed with a Two Household Living use (duplex); and

WHEREAS, the City Plan and Zoning Commission has further advised that at a public hearing held on January 21, 2021, its members voted 14-0 in support of a motion to recommend APPROVAL of a request from JOPPA, LLC (Owner), represented by Curtis Carlson (officer), to rezone the Property from 'N5' Neighborhood District to 'N5-2' Neighborhood District for the above-stated purpose; and

WHEREAS, the Property is legally described as follows:

ALL NORTH OF A LINE EXTENDING FROM A POINT 78 FEET SOUTH OF THE NORTHEAST CORNER OF LOT 1 TO A POINT 82.78 FEET SOUTH OF THE NORTHWEST CORNER OF LOT 4, ALL IN LOTS 1, 2, 3 AND 4 OF BLOCK F OF DAY'S ADDITION TO FORT DES MOINES, POLK COUNTY, IOWA.

NOW, THEREFORE, BE IT RESOLVED, by the City Council of the City of Des Moines, Iowa, as follows:

- 1. That the attached communication from the Plan and Zoning Commission is hereby received and filed.
- 2. That the meeting of the City Council at which the proposed amendment to the comprehensive plan future land use designation and proposed rezoning are to be considered, and at which time the City Council will hear both those who oppose and those who favor the proposals, shall be held at 5:00 p.m. on February 22, 2021, by electronic means to encourage and maintain social distancing to curb the spread of COVID19 in the community, without public access to the meeting location.
- 3. That the City Clerk is hereby authorized and directed to cause notice of said proposal in the accompanying form to be given by publication once, not less than seven (7) days and not more than twenty (20) days before the date of hearing, all as specified in Section 362.3 and Section 414.4 of the Iowa Code. The City Clerk is instructed to provide this notice including information about participation in the electronic meeting as indicated above.

Roll Call Number	er		Agenda Item Number
Date February 8, 2021			
	MOVED BY	_ TO ADOPT.	
FORM APPROVED:	Judy K. Parks-Kruse Assistant City Attorney	(21-2021-4.01) (ZON2021-0000	05)

COUNCIL ACTION	YEAS	NAYS	PASS	ABSENT
COWNIE				
BOESEN				
GATTO				
GRAY				
MANDELBAUM				
VOSS				
WESTERGAARD				
TOTAL				

MOTION CARRIED APPROVED

.....

_ Mayor

IN W	ITNI	ESS	WH	ERE	OF,	I	hav	e	he	reur	ıto	set	my
hand	and	affi	ixed	my	seal	t	he	da	y	and	ye	ar f	irst

CERTIFICATE

I, P. Kay Cmelik, City Clerk of said City hereby certify that at a meeting of the City Council of said City of Des Moines, held on the above date, among other proceedings the above was adopted.

above written.

City Clerk



February	2,	2021
----------	----	------

Date February 8,700/ Agenda Item <u>25</u> Roll Call #_____

Honorable Mayor and City Council City of Des Moines, Iowa

Members:

Communication from the City Plan and Zoning Commission advising that at their January 21, 2021 meeting, the following action was taken regarding a request from JOPPA, LLC (owner) represented by Curtis Carlson (officer) to rezone property located in the vicinity of 1010 13th Street "N5" Neighborhood District to "N5-2" Neighborhood District, to allow the property to be developed with a Two-Household Living use (duplex).

COMMISSION RECOMMENDATION:

After public hearing, the members voted 14-0 as follows:

Commission Action:	Yes	Nays	Pass	Absent
Francis Boggus	X			
Dory Briles	X			
Abby Chungath	X			
Kayla Berkson	Χ			
Jann Freed	X			
Johnny Alcivar	X			
Lisa Howard	X			
Carolyn Jenison	Χ			
Greg Jones	X			
William Page	X			
Rocky Sposato	X			
Steve Wallace	X			
Greg Wattier	Χ			
Emily Webb	X			

APPROVAL of Part A) the proposed rezoning to "N5-2" District be found not in conformance with the PlanDSM: Creating Our Tomorrow Plan Land Use Plan designation of "Low Density Residential.", Part B) **APPROVAL** of an amendment to the PlanDSM Creating Our Tomorrow Plan to revise the future land use classification from Low Density Residential to Low-Medium Density Residential and Part C) **APPROVAL** of rezoning the

25

subject property from "N5" Neighborhood District to "N5-2" Neighborhood District. (ZON2021-00005)

Written Responses 2 in Favor

0 in opposition

STAFF RECOMMENDATION TO THE P&Z COMMISSION

Part A) Staff recommends that the proposed rezoning to "N5-2" District be found not in conformance with the PlanDSM: Creating Our Tomorrow Plan Land Use Plan designation of "Low Density Residential."

Part B) Staff recommends approval of an amendment to the PlanDSM Creating Our Tomorrow Plan to revise the future land use classification from Low Density Residential to Low-Medium Density Residential.

Part C) Staff recommends approval of rezoning the subject property from "N5" Neighborhood District to "N5-2" Neighborhood District.

STAFF REPORT TO THE PLANNING COMMISSION

I. GENERAL INFORMATION

- **1. Purpose of Request:** The proposed rezoning would allow construction of a two-household dwelling.
- 2. Size of Site: 12,862 square feet (0.295 acres).
- 3. Existing Zoning (site): "N5" Neighborhood District.
- 4. Existing Land Use (site): Undeveloped lot.
- 5. Adjacent Land Use and Zoning:

North – "N5"; Use is a two-household dwelling.

South – "N5"; Use is Interstate 235.

East – "P2"; Use is a church (St. Paul' African Methodist Episcopal Church).

West – "N5"; Use is a community garden.

- **6. General Neighborhood/Area Land Uses:** The subject property is located along the west side of 13th Street just to the north of the freeway in an area that contains a mix of residential uses.
- 7. Applicable Recognized Neighborhood(s): The subject property is in the Cheatom Park Neighborhood. The neighborhood association was notified of the public hearing by mailing of the Preliminary Agenda on January 7, 2021 and by mailing of the Final Agenda on January 15, 2021. Additionally, separate notifications of the hearing for this



specific item were mailed on December 30, 2020 (20 days prior to the public hearing) and January 11, 2021 (10 days prior to the public hearing) to the neighborhood association and to the primary titleholder on file with the Polk County Assessor for each property within 250 feet of the site.

All agendas and notices are mailed to the primary contact(s) designated by the recognized neighborhood association to the City of Des Moines Neighborhood Development Division on the date of the mailing. The Cheatom Park Neighborhood Association mailings were sent to Susan Wells, 1157 14th Place, Des Moines, IA 50314.

Due to the COVID-19 pandemic, the applicant was unable to hold a neighborhood meeting. However, on December 7, 2020, the applicant mailed a letter to the neighboring property owners and neighborhood association to explain their proposal and to provide contact information in case they had any questions or comments. The applicant will provide a summary of any communications with neighboring property owners prior to the public hearing.

8. Relevant Zoning History: On June 26, 2019, by Docket ZON2019-00088, the Board of Adjustment granted an Exception of 10 feet less than the minimum required 30-foot front yard setback to allow construction of a two-family (duplex) residential structure that would be within 20 feet of the east (front) property line along 13th Street.

At the time of the Board of Adjustment's hearing, the property was zoned "R-3" Multiple-Family Residential District. However, the applicant did not obtain a building permit for a two-family residential structure prior to December 16, 2019, at which time the property was rezoned to "N5" Neighborhood District.

- **9. PlanDSM: Creating Our Tomorrow Plan Land Use Plan Designation:** Low Density Residential.
- 10. Applicable Regulations: Taking into consideration the criteria set forth in Chapter 18B of the Iowa Code, the Commission reviews all proposals to amend zoning boundaries or regulations within the City of Des Moines. Such amendments must be in conformance with the comprehensive plan for the City and designed to meet the criteria in 414.3 of the Iowa Code. The Commission may make recommendations to the City Council on conditions to be made in addition to the existing regulations so long as the subject property owner agrees to them in writing. The recommendation of the Commission will be forwarded to the City Council.

II. ADDITIONAL APPLICABLE INFORMATION

1. PlanDSM Creating Our Tomorrow: The subject property is designated as "Low-Density Residential" on the Future Land Use Map. Plan DSM describes this designation as follows:

<u>Low-Density Residential</u>: Areas developed with primarily single family and two family residential units with up to 6 dwelling units per net acre.

The applicant is proposing to rezone the property from "N5" Neighborhood District to "N5-2" Neighborhood District. The "N5-2" District allows for one- and two-household dwellings that are in accordance with either "House B" or "House C" building types. The proposed two (2) dwelling units on a 0.295-acre lot represent a new density of 6.78 units per acre. Therefore, the rezoning requires that the future land use designation be amended to Low-Medium Density Residential. Plan DSM describes this designation as follows:

<u>Low-Medium Density Residential</u>: Areas developed with primarily single family, duplex, and small multi-family residential units with up to 12 dwelling units per net acre.

2. Planning and Design Ordinance: Any development must comply with all applicable site plan and design regulations of the Planning and Design Ordinance (Chapter 135 of City Code). The proposed "N5-2" District allows for one- and two-household dwellings that are in accordance with the "House D" building type. The provisions for this building type is contained in City Code Section 135-2.16. Any deviation from these requirements would be subject to the consideration of any necessary future Type 1 or Type 2 Design Alternative(s).

SUMMARY OF DISCUSSION

<u>Jann Freed</u> asked if any member of the public or the commission desired to speak on the item. No one requested to speak.

COMMISSION ACTION:

<u>Dory Briles</u> made a motion for approval of Part A) the proposed rezoning to "N5-2" District be found not in conformance with the PlanDSM: Creating Our Tomorrow Plan Land Use Plan designation of "Low Density Residential.", Part B) **APPROVAL** of an amendment to the PlanDSM Creating Our Tomorrow Plan to revise the future land use classification from Low Density Residential to Low-Medium Density Residential and Part C) **APPROVAL** of rezoning the subject property from "N5" Neighborhood District to "N5-2" Neighborhood District.

Motion passed: 14-0

Respectfully submitted,

Michael Ludwig, AICP


Deputy Director of Development Services

MGL:tjh

JOPPA, LLC (o				Curtis Ca	rlso	n (officer) for t	he property	in		File #
the vicinity of 1	010 13 ^t	h Stree	t.						2	21-2021-4.01
Description of Action						g Our Tomorrow um Density Res		land us	e clas	sification from
PlanDSM Futur	e Land	Use				Residential. um Density Res	idential.			
Mobilizing Tom Transportation			No planned improvements.							
Current Zoning	Distric	t	"N5" N	leighborho	od D	istrict.				
Proposed Zoni	ng Distr	rict	"N5-2"	Neighborh	ood	District.				
Consent Card F	Respon	ses	In Fav	In Favor Not In Favor Undeter		Undetermi	ermined %		% Opposition	
Outside Area (2			0		0					
Within Subject	Propert	ty								
Plan and Zonin		Appro	val	Х		Required 6/7		Yes		
Commission Action Denial		ĺ			the City Council		No		Х	

JOPPA, LLC, Vicinity of 1010 13th Street

21-2021-4.01




1 inch = 81 feet

JOPPA, LLC (or				Curtis Ca	rlso	n (officer) for t	he property	in		File#
the vicinity of 1	010 13	" Stree	τ.						ZC	DN2021-00005
						hood District to ' Household Livir			d Distr	rict, to allow the
PlanDSM Futur	e Land	Use				Residential. um Density Resi	idential.			
Mobilizing Tom Transportation			No pla	nned impro	oven	nents.				
Current Zoning	Distric	t	"N5" Neighborhood District.							
Proposed Zonir	ng Distr	rict	"N5-2"	Neighborh	ood	District.				
Consent Card F			In Fav	or	No	ot In Favor	Undetermined		% Opposition	
Outside Area (2			2		0					
Within Subject	Propert	y								
Plan and Zoning		Appro	val	Х		Required 6/7		Yes		
Commission Action Denia		Denia	I			the City Coun	Council			Х

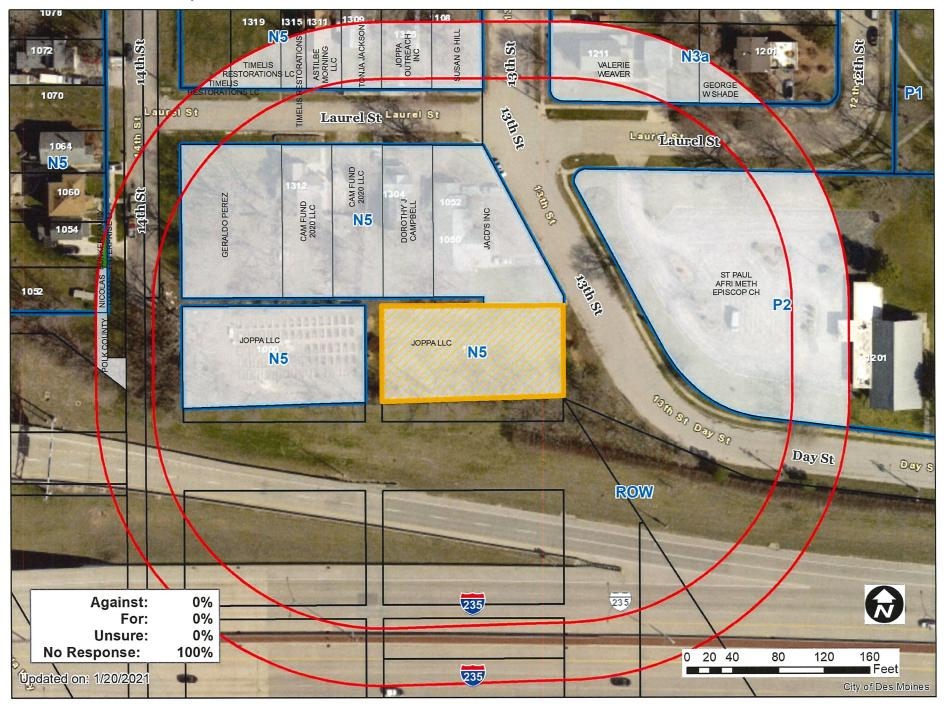
JOPPA, LLC, Vicinity of 1010 13th Street

ZON2021-00005



1 inch = 81 feet





1 inch = 81 feet

Item:	_ Date: / - 14-2/
Please mark one of the following I am in favor of the request I am not in favor of the request Signature: Curt Carlson Name: Curt Carlson Address: 2326 Exclid Arc DM 50310 Reason for opposing or approving this request may be	Staff Use Only RECEIVED COMMUNITY DEVELOPMEN JAN 1 9 2021 listed below:
Item: Please mark one of the following I am in favor of the request I am not in favor of the request Signature: Name: Address: Address: Heholder Reason for opposing or approving this request may be	Staff Use Only RECEIVED COMMUNITY DEVELOPMEN JAN 1 9 2021