

Agenda Item Number

Page 1

Date November 9, 2020

### SET HEARING FOR APPROVAL OF DOCUMENTS FOR VACATION OF THE EAST/WEST ALLEY RIGHT-OF-WAY LOCATED NORTH OF AND ADJOINING 809 VIRGINIA AVENUE, AND FOR VACATION OF THE NORTH/SOUTH ALLEY RIGHT-OF-WAY LOCATED WEST OF AND ADJOINING 809 VIRGINIA AVENUE AND CONVEYANCE OF BOTH TO DIANA L. ANCELL FOR \$200.00

WHEREAS, on September 14, 2020, by Roll Call No. 20-1438, the City Council of the City of Des Moines, Iowa voted to receive and file a recommendation from the City Plan and Zoning Commission to approve a City-initiated request to vacate the north/south alley and east/west alley in the block bounded by Broad Street, Virginia Avenue, Southwest 7<sup>th</sup> Street and Southwest 9<sup>th</sup> Street, subject to the reservation of easements for any existing utilities until such time that they are abandoned; and

**WHEREAS**, Diana L. Ancell, the owner of 809 Virginia Avenue, Des Moines, Iowa, has offered to the City of Des Moines, Iowa ("City") the purchase price of \$200.00 for the purchase of the portion of vacated alley adjoining her property, subject to the reservation of easements for all existing utilities in place until such time that they are abandoned or relocated, and further subject to the reservation of a Permanent Easement for Ingress and Egress over a portion of the property to allow the City of Des Moines continued access to the remaining portions of north/south and east/west alley right-of-way that are not being vacated, which price reflects the restricted fair market value of said portion of alley right-of-way as determined by the City's Real Estate Division; and

**WHEREAS**, there is no known current or future public need for the alley right-of-way proposed to be vacated and sold, and the City will not be inconvenienced by the vacation and sale of said property.

**NOW, THEREFORE, BE IT RESOLVED** by the City Council of the City of Des Moines, Iowa, that:

1. The City Council of the City of Des Moines, Iowa, shall consider adoption of an ordinance permanently vacating the east/west alley right-of-way located north of and adjoining 809 Virginia Avenue, and the north/south alley right-of-way located west of and adjoining 809 Virginia Avenue, legally described as follows, subject to the reservation of easements for any existing utilities until such time that they are abandoned and further subject to the reservation of a Permanent Easement for Ingress and Egress over a portion of the property:

ALL OF THE EAST/WEST ALLEY RIGHT OF WAY LYING NORTH OF AND ADJOINING THE WEST 60 FEET OF LOT 8, PROCTOR'S ADDITION, AN OFFICIAL PLAT, AND ALL OF THE NORTH/SOUTH ALLEY RIGHT OF WAY LYING SOUTH OF THE WESTERLY EXTENSION ON THE SOUTH LINE OF LOT 9 IN SAID PROCTOR'S ADDITION AND LYING NORTH OF THE WESTERLY EXTENSION OF THE SOUTH LINE OF SAID LOT 8, ALL NOW INCLUDED IN AND FORMING A PART OF THE CITY OF DES MOINES, POLK COUNTY, IOWA, AND CONTAINING APPROXIMATELY 0.12 ACRES (5,395 SQUARE FEET);



Agenda Item Number 33

Page 2

Date November 9, 2020

2. The City Council of the City of Des Moines, Iowa, further proposes to sell the vacated alley right-of-way, as legally described and to the grantee and for the consideration identified below, subject to reservation of easements therein, and further subject to the reservation of a Permanent Easement for Ingress and Egress over a portion of the conveyance:

Grantee: Diana L. Ancell

Consideration: \$200.00

Legal Description: ALL OF THE VACATED EAST/WEST ALLEY RIGHT OF WAY LYING NORTH OF AND ADJOINING THE WEST 60 FEET OF LOT 8, PROCTOR'S ADDITION, AN OFFICIAL PLAT, AND ALL OF THE VACATED NORTH/SOUTH ALLEY RIGHT OF WAY LYING SOUTH OF THE WESTERLY EXTENSION ON THE SOUTH LINE OF LOT 9 IN SAID PROCTOR'S ADDITION AND LYING NORTH OF THE WESTERLY EXTENSION OF THE SOUTH LINE OF SAID LOT 8, ALL NOW INCLUDED IN AND FORMING A PART OF THE CITY OF DES MOINES, POLK COUNTY, IOWA, AND CONTAINING APPROXIMATELY 0.12 ACRES (5,395 SQUARE FEET).

3. That the meeting of the City Council at which the adoption of said ordinance and the sale and conveyance of such right-of-way is to be considered shall be on November 23, 2020, said meeting to be held at 5:00 p.m., in the City Council Chamber, Richard A. Clark Municipal Service Center, 1551 E. Martin Luther King Jr. Parkway, Des Moines, Iowa. Given Mayor Cownie's March 17, 2020 Proclamation, as amended prohibiting indoor gatherings of ten or more persons on public property, Section One of the Governor's June 25, 2020 Proclamation strongly encouraging vulnerable Iowans to limit participation in gatherings of any size and any purpose during the COVID19 outbreak and the City Manager's decision to delay the opening of City buildings to the public due to the recent upwards spikes of positive COVID-19 cases and hospitalizations in Polk County and the need to maintain safety; it is impossible and impractical to have physical public access to the meeting location and the meeting will be conducted electronically with electronic public access to the meeting location as set forth below. To participate in the electronic meeting, access is available telephonically (details below):

Join from a PC, Mac, iPad, iPhone or Android device:

Please click this URL to join. https://dmgov-

org.zoom.us/s/94455567318?pwd=eS9USnErWTFpZkFLVERaRmlBYXB4Zz09

Passcode: 277478

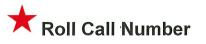
Or join by phone:

Dial (for higher quality, dial a number based on your current location):

US: +1 312 626 6799 or +1 720 928 9299 or 833 548 0276 (Toll Free) or 877 853 5257 (Toll Free)

Webinar ID: 944 5556 7318

International numbers available: https://dmgov-org.zoom.us/u/kzfspbRwY



Agenda Item Number 23

Page 3

Date November 9, 2020

In addition, the City Council shall receive written views, comments, objections and arguments from any resident or taxpayer of the City that are received by the City Clerk prior to 5:00 p.m. November 19, 2020 (City Clerk's Office, Des Moines City Hall, 400 Robert D. Ray Drive, 1<sup>st</sup> Floor, Des Moines, IA 50309; Email <u>cityclerk@dmgov.org</u>).

4. That the City Clerk is hereby authorized and directed to publish notice of said proposal in the form hereto attached all in accordance with §362.3 of the Iowa Code.

5. Non-project related land sale proceeds are used to support general operating budget expenses: Org – EG064090.

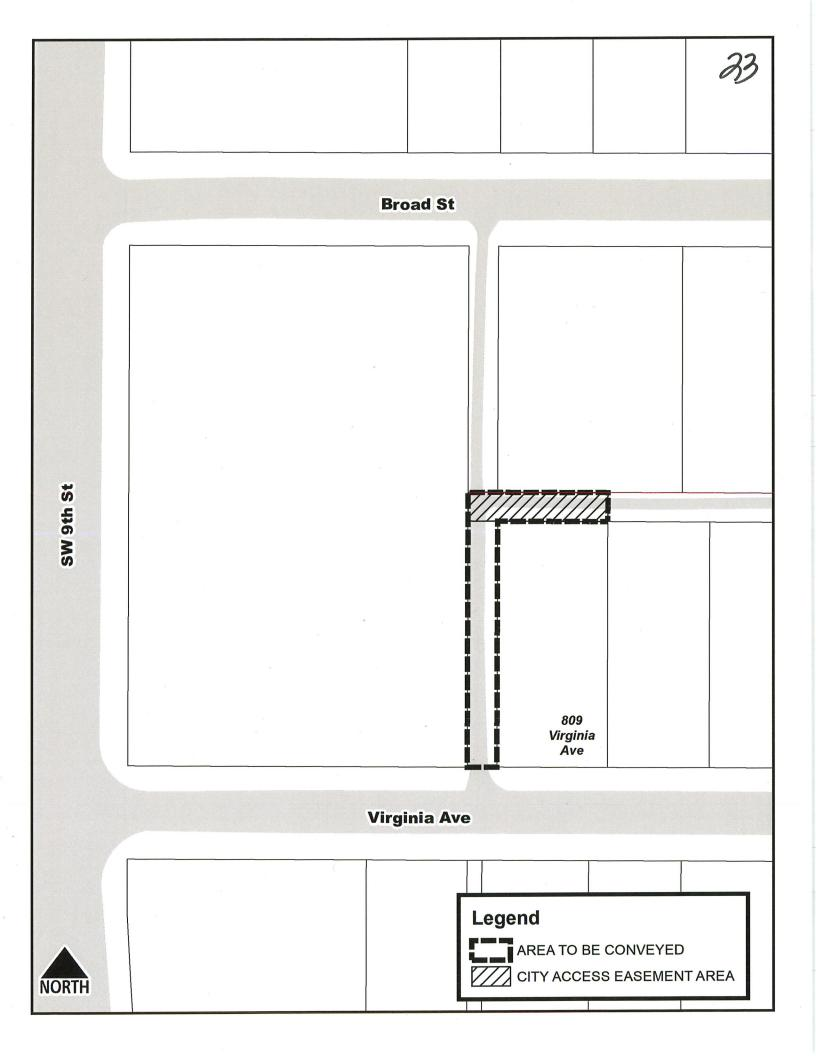
Moved by \_\_\_\_\_\_ to adopt.

#### APPROVED AS TO FORM:

/s/ Lisa A. Wieland Lisa A. Wieland, Assistant City Attorney

Par

MW					
COUNCIL ACTION	YEAS	NAYS	PASS	ABSENT	CERTIFICATE
COWNIE				-	
BOESEN					I, P. Kay Cmelik, City Clerk of said City hereby
GATTO					certify that at a meeting of the City Council of said City of Des Moines, held on the above date, among
GRAY					other proceedings the above was adopted.
MANDELBAUM					
VOSS					IN WITNESS WHEREOF, I have hereunto set my
WESTERGAARD					hand and affixed my seal the day and year first above written.
TOTAL		14			
MOTION CARRIED			API	PROVED	
			N	Iayor	City Clerk





Date November 9,2020 Agenda Item Roll Call #\_\_\_

September 8, 2020

Honorable Mayor and City Council City of Des Moines, Iowa

Members:

Communication from the City Plan and Zoning Commission advising that at their September 3, 2020 meeting, the following action was taken regarding a City initiated request for vacation of the north/south alley and east/west alley in the block bounded by Broad Street, Virginia Avenue, SW 7th Street and SW 9th Street in the vicinity of property located at 809 Virginia Avenue.

# **COMMISSION RECOMMENDATION:**

Commission Action:	Yes	Nays	Pass	Absent
Francis Boggus	Х			
Dory Briles				Х
Abby Chungath	Х			
Kayla Berkson	Х			
Jann Freed	Х			
Johnny Alcivar	Х			
Lisa Howard	Х			
Carolyn Jenison	Х			
Greg Jones	Х			
William Page	Х			
Rocky Sposato	Х			
Steve Wallace	Х			
Greg Wattier	Х			
Emily Webb	Х			

After public hearing, the members voted 13-0 as follows:

**RECOMMEND APPROVAL** of City initiated vacation subject to reservation of easements for any existing utilities until such time that they are

(11-2020-1.10)

<u>Responses</u> 3 in Favor 1 in opposition

## **RECOMMENDATION TO THE P&Z COMMISSION**

Staff recommends approval of City initiated vacation subject to reservation of easements for any existing utilities until such time that they are abandoned.

# STAFF REPORT TO THE PLANNING COMMISSION

## I. GENERAL INFORMATION

- 1. Purpose of Request: The proposed vacation was initiated by the City Council based on a request for acquisition of the Right-Of-Way (ROW) by the property owner at 809 Virginia Avenue. Neighboring property owners have indicated that undesirable vehicle traffic passing through the alley unnecessarily or standing in the alley for illicit purposes is occurring on a frequent basis.
- 2. Size of Site: Approximately 11,280 square feet.
- **3. Existing Zoning (site):** "RX1" Mixed Use District and "N5" Neighborhood District.
- 4. Existing Land Use (site): The affected area consists of public alley (ROW).
- 5. Adjacent Land Use and Zoning:

North – "N5"; Uses are one-household residential dwellings.

South – "N5", Uses are one-household residential dwellings.

East – "N5"; Uses area one-household residential dwellings.

West – "RX1"; Use is a vacant drive-through restaurant.

- **6. General Neighborhood/Area Land Uses:** The subject ROW is located within a block just east of the Southwest 9<sup>th</sup> Street mixed use corridor transitioning into a low density residential neighborhood.
- 7. Applicable Recognized Neighborhood(s): The subject property is in the Indianola Hills Neighborhood. The neighborhood association was notified of the public hearing by mailing of the Preliminary Agenda on August 14, 2020 and by mailing of the Final Agenda on August 28, 2020. Additionally, separate notifications of the hearing for this specific item were mailed on August 24, 2020 (10 days prior to public hearing) to the Neighborhood Associations and to the primary titleholder on file with the Polk County Assessor for each property adjacent to the subject alley ROW.

All agendas and notices are mailed to the primary contact(s) designated by the recognized neighborhood association to the City of Des Moines Neighborhood

2

Development Division on the date of the mailing. The Indianola Hills Neighborhood Association notices were mailed to Jeni Dooley, 712 Virginia Avenue, Des Moines, IA 50315.

- 8. Relevant Zoning History: None.
- **9. PlanDSM: Creating Our Tomorrow Land Use Plan Designation:** Community Mixed Use and Low Density Residential.
- **10. Applicable Regulations:** Taking into consideration the criteria set forth in Chapter 18B of the Iowa Code, the Commission reviews all proposals to vacate land dedicated for a specific public purpose, such as for streets and parks, to determine whether the land is still needed for such purpose or may be released (vacated) for other use. The recommendation of the Commission is forwarded to the City Council.

## **II. ADDITIONAL APPLICABLE INFORMATION**

- 1. Utilities: There is a 36-inch diameter City storm sewer main and a 10-inch diameter City sanitary sewer main located underground in the north/south segment of alley. There are not any known public franchise utilities located in the north/south segment of alley. There are not any known City or public franchise utilities located in the east/west segment of alley. Any vacation of the alley ROWs must be made subject to reservation of easements for all public utilities in place.
- 2. Traffic/Access: Both requested alley segments are traversable by vehicle. There is not exclusive access from the alley segments to any adjoining parcel with the exception of the property located at 809 Virginia Avenue, which would maintain that access with acquiring the vacated ROW. All parcels have frontage and primary access onto an improved public street. Notified property owners or the requested vacation have indicated periodic use of the adjoining alley segments for convenient access and loading to rear yard areas. However, there is no adjoining property to either alley segment that requires alley access to required off-street parking areas.

Public Works staff for the City have indicated that if the north/south segment of alley is vacated, then the east/west segment of alley must be vacated in whole as to not leave a dead-end segment of public alley remaining for the City to maintain.

## SUMMARY OF DISCUSSION

Jann Freed asked if any member of the public or the commission desired to speak on the item. None requested to speak.

3

#### **COMMISSION ACTION:**

<u>Abigail Chungath</u> made a motion for approval of City initiated vacation subject to reservation of easements for any existing utilities until such time that they are

Motion passed: 13-0

Respectfully submitted,

Michael Ludwig, AICP Planning Administrator

MGL:tjh Attachments

City initiated request for property located in the vicinity of at 809 Virginia								File #		
Avenue.							11-2020-1.10			
Description of Action		acation of the north/south alley and east/west alley in the block bounded by Broad Street, rginia Avenue, SW 7th Street and SW 9th Street.							road Street,	
PlanDSM Future Land Use			Current: Community Mixed Use and Low Density Residential. Proposed: N/A.							
Mobilizing Tomorrow Transportation Plan			No planned improvements.							
Current Zoning District			"RX1" Mixed Use District and "N5" Neighborhood District.							
Proposed Zoning District			N/A							
Consent Card Responses Outside Area (200 feet)		In Favor 3		Not In Favor 1		Undetermined		% Opposition		
Within Subject Property		-								
Plan and Zonin Commission A			val X			Required 6/7		Yes		
			I			the City Coun	cil	No		Х

City initiated, Vicinity of 809 Virginia Avenue

11-2020-1.10

23



1 inch = 113 feet

# City initiated, Vicinity of 809 Virginia Avenue


11-2020-1.10



Hall material in and out. On Oppolly 11-2020-1.10 Date: Item: I (am) (am not) in favor of the request: (Circle One) Print Name: Shannell Signature: Mannell alle COMMUNITY DEVELOPMENT AUG 2 8 2020 St. DSM. 50-Address: 714 Brond Reason for opposing or approving this request may be listed below: If the front of my have caught fire 2 UR USE the alley to load & Unload because OF Slopes front of my house Maracky AUPI. .

Yeam storm we he all <u></u>. 2 alterning suble and a 2- automa Mal The alley. publing and fince sured be defecul and sul have the texts & Charles: 60 callada tor this waren when 14AC AL + hall le ab Entertains & we have how enquered publick t loul 1A N. YAL all Lell 1-02972 7 guan here putters in the DAC. Plat Muth Z RADO MUNI Ma 1annina ULA YHO ANYA. Dara hould 2 to access and back Ŕ Yhe Celulin . Callt Z Hime Jacobinen D YAL Alley Holdon Mie 4 hat UPD, Beeck problems spannell :ln ALLE back Alle Urbour hardene Januly andrewent When has Mille. frank allic delle. AsKAMDA Wird out of spaces there is B Andura YAG Ale Malner ask to addidence. M Areal m Khat all Alwigh LARLI deliceren aller Adelse (Mart RINA Manst Ly 2020. ull appose hourts. nut Clark up profile LINU 4 Walt Calit gatherine a syland Buerd ull her leno IN JOUCOL en anne Juna 0 N N Ulsbain 1001 anna If Lyoul hore UNE IN While Aunilal SAL and all. Jult 11-2000-1.10 5BKS be `` دک س 9

11-2020-1.10 Date: 8/24/2020 Item: I (am) (am not) in favor of the request: (Circle One) Print Name: DIANOL LI ANCEII VE COMMUNICIAL Signature: Diana & Unc AUG 31 2020 Address: 809 Virginia AUE DSM Reason for opposing or approving this request may be listed below: stop people dumping trash Stop Issue's with trouble in alley way with kids + adults 11-2020-1.10 \_\_\_\_ Date: <u>8-26-2020</u> Item: I (am) (am not) in favor of the request: L. 54. COMMUNITY DEVELOPMENT Print Name: \_ Evie Miller Signature: Eun Mill AUG 91 2020 Address: 807 Virginia Reason for opposing or approving this request may be listed below: ley is generally not used and is overgrown . People dump items in it at times



1. U.S LONG They down Charge me MOLE PLOPERTY Tax 2. If There is a CURBPUTIN Supeople Lan Not Still USE STON 7.ST 3. The alley is cleane up it mowed before CLOSING 4. The properties ON CORNERS OF 74 Virginia & 7d Broad Keep IT up Note