Roll Call Number	Agenda Item Number
	26

# RESOLUTION SETTING HEARING ON REQUEST FROM GRASSO PROPERTIES ONE, LLC TO AMEND PLANDSM FUTURE LAND USE DESIGNATION AND TO REZONE PROPERTY LOCATED AT 3206 UNIVERSITY AVENUE

WHEREAS, the City Plan and Zoning Commission has advised that at a public hearing held on July 2, 2020, its members voted 12-0 in support of a motion to recommend APPROVAL of a request from Grasso Properties One, LLC (purchaser), represented by Steve Grasso (officer), to amend the PlanDSM: Creating Our Tomorrow future land use designation for real property locally known as 3206 University Avenue ("Property") from Low Density Residential and Low-Medium Density Residential to Community Mixed Use to allow rezoning to Limited MX3 Mixed Use District and reuse of the basement of the existing Drake University building for a Self-Service Storage use, subject to the following conditions:

- (1) The Property shall be brought into conformance with current landscaping standards with any site plan.
- (2) Permitted uses shall be limited to self-service storage, and uses allowed in common by the MX3 and RX1 zoning district; and

WHEREAS, the City Plan and Zoning Commission has further advised that at a public hearing held on July 2, 2020, its members voted 12-0 in support of a motion to recommend APPROVAL of a request from Grasso Properties One, LLC to rezone the Property from P2 Public, Civic and Institutional District to Limited MX3 Mixed Use District for the above-described purpose; and

WHEREAS, the Property is legally described as follows:

THE EAST HALF OF LOT 3 IN LYON'S PARK, AN OFFICIAL PLAT, NOW INCLUDED IN AND FORMING A PART OF THE CITY OF DES MOINES, IOWA, TOGETHER WITH THE EASEMENT GRANTED BY THE CITY OF DES MOINES TO THE GRANTOR DATED MARCH 6, 1987 AND RECORDED IN BOOK 5693 PAGE 210 POLK COUNTY, IOWA RECORDS.

AND

**Date** July 13, 2020

THE EAST 75 FEET OF THE SOUTH 20 FEET OF THE WEST HALF OF LOT 3 IN LYON'S PARK, AN OFFICIAL PLAT, NOW INCLUDED IN AND FORMING A PART OF THE CITY OF DES MOINES, IOWA.

**AND** 

LOT 9 AND THE EAST 30 FEET OF LOT 10 IN LYON'S PARK PLAT NO. 2, AN OFFICIAL PLAT, NOW INCLUDED IN AND FORMING A PART OF THE CITY OF DES MOINES, IOWA; EXCEPT FOR PARCEL 'A' OF LOT 10, SAID LYON'S PARK PLAT NO. 2, AS SHOWN IN PLAT OF SURVEY RECORDED IN BOOK 9910, PAGE 813.

AND

LOT 8 IN LYON'S PARK PLAT NO. 2, AN OFFICIAL PLAT, NOW INCLUDED IN AND FORMING A PART OF THE CITY OF DES MOINES, IOWA.

**AND** 

LOT 16 IN LYON'S PARK PLAT NO. 2, AN OFFICIAL PLAT, NOW INCLUDED IN AND FORMING A PART OF THE CITY OF DES MOINES, IOWA; EXCEPT FOR PARCEL 'A' OF LOT 16, SAID LYON'S PARK PLAT NO. 2, AS SHOWN IN PLAT OF SURVEY RECORDED IN BOOK 10135, PAGE 779.

ALL CONTAINING 1.73 ACRES (75,423 S.F.)

Ro	II Call Number	Agenda Item Numbe
		26
Date Ju	aly 13, 2020	
follo 1. 7 2. 7 3. 7	W, THEREFORE, BE IT RESOLVED, by the City Course. That the attached communication from the Plan and Zoning That the meeting of the City Council at which the propose future land use designation and proposed zoning are to be Council will hear both those who oppose and those who favor August 3, 2020, by electronic means to encourage and most COVID19 in the community, with or without public accertant the City Clerk is hereby authorized and directed accompanying form to be given by publication once, not leaventy (20) days before the date of hearing, all as specified Iowa Code. The City Clerk is instructed to provide this notice in the electronic meeting as indicated above.  MOVED BY	Commission is hereby received and filed. ed amendment to the comprehensive plan e considered, and at which time the City for the proposals, shall be held at 5:00 p.m. aintain social distancing to curb the spread ess to the meeting location. to cause notice of said proposal in the ess than seven (7) days and not more than in Section 362.3 and Section 414.4 of the e including information about participation
FORM A	APPROVED:	
	a K. Frank  K. Frank, Assistant City Attorney	(21-2020-4.10) (ZON2020-00062)

COUNCIL ACTION	YEAS	NAYS	PASS	ABSENT
COWNIE				
BOESEN				
GATTO				
GRAY				
MANDELBAUM				
voss				
WESTERGAARD				
TOTAL				
MOTION CARRIED			APP	ROVED

Mayor

# CERTIFICATE

I, P. KAY CMELIK, City Clerk of said City hereby certify that at a meeting of the City Council of said City of Des Moines, held on the above date, among other proceedings the above was adopted.

IN WITNESS WHEREOF, I have hereunto set my hand and affixed my seal the day and year first above written.

|--|



July 7, 2020

Date July 13, 2020
Agenda Item 26
Roll Call #\_\_\_\_\_

Honorable Mayor and City Council City of Des Moines, Iowa

### Members:

Communication from the City Plan and Zoning Commission advising that at their July 2, 2020 meeting, the following action was taken regarding a request from Grasso Properties One, LLC (purchaser) represented by Steve Grasso (officer) to rezone property located at 3206 University Avenue from "P2" Public, Civic and Institutional District to "MX3" Mixed Use District, to allow the basement of the existing Drake University building used for Office, Business or Professional to be remodeled for Self-Service Storage use.

# **COMMISSION RECOMMENDATION:**

After public hearing, the members voted 12-0 as follows:

Commission Action:	Yes	Nays	Pass	Absent
Francis Boggus		•		Χ
Dory Briles	X			
Abby Chungath	X			
Jacqueline Easley	X			
Jann Freed	X			
Johnny Alcivar	X			
Lisa Howard	X			
Carolyn Jenison	Х			
Greg Jones	X			
William Page	X			
Rocky Sposato	X			
Steve Wallace	X			
Greg Wattier	X			
Emily Webb				Х

**APPROVAL** of Part A) the Commission find the requested rezoning to be **not** in conformance with PlanDSM; Creating Our Tomorrow Plan, which designates the western portion of the property as "Low Density Residential", Part B) **APPROVAL** of the requested amendment to the PlanDSM Creating Our Tomorrow Comprehensive Plan future land use designation from "Low Density Residential" to "Community Mixed Use" and Part C)

**APPROVAL** of the requested rezoning of the property from "N3a" Neighborhood District to "MX3" Mixed Use District, subject to the following:

- 1. Allowing a Vehicle Sales and Service, Vehicle Maintenance/Repair, Minor use limited to personal vehicle washing only with either self-service or automatic equipment.
- 2. All other uses permitted by right or by Conditional Use shall only be those uses allowed in common with and as limited in the "RX1" Mixed Use District.

(21-2020-4.10) & (ZON2020-00062)

Written Responses
2 in Favor
1 in opposition

# STAFF RECOMMENDATION TO THE P&Z COMMISSION

Part A) Staff recommends that the proposed rezoning to "MX3" District be found not in conformance with the PlanDSM: Creating Our Tomorrow Plan Land Use Plan designations of "Low Density Residential" and "Low-Medium Density Residential."

Part B) Staff recommends amending the PlanDSM: Creating Our Tomorrow Plan Land Use Plan designation from "Low Density Residential" and "Low-Medium Residential" to "Community Mixed Use."

Part C) Staff recommends approval of rezoning the subject property from "P2" Public, Civic and Institutional District to "MX3" Mixed Use District subject to the following conditions:

- 1. The site shall be brought into conformance with current landscaping standards with any site plan.
- 2. Permitted uses shall be limited to self-service storage, and uses allowed in common by the "MX3" and the "RX1" Districts.

# STAFF REPORT TO THE PLANNING COMMISSION

# I. GENERAL INFORMATION

- 1. Purpose of Request: The applicant is purchasing the subject property from Drake University with the intent of using the upper levels of the building for office use and the basement for a self-service storage use. The proposed self-service storage use is not allowed in the "P2" District. It is a Conditional Use in the "MX3" District. Should the proposed rezoning be approved, the applicant would be required to obtain Conditional Use approval from the City's Zoning Board of Adjustment before any of the building or site could be used for a self-service storage use. The proposed change of use would also require a site plan and building elevations to be submitted for review and approval pursuant to the Planning and Design Ordinance.
- 2. Size of Site: 58,254 square feet or 1.337 acres.

- 3. Existing Zoning (site): "P2" Public, Civic and Institutional District.
- **4. Existing Land Use (site):** The site contains a two-story, 17,654-square foot office building.
- 5. Adjacent Land Use and Zoning:

North – "P2"; Use is a church.

**South** – "N5"; Uses are one household dwelling units.

East - "RX1"; Use is an office building.

**West** – "P2"; Use is an office building occupied by the City's Park and Recreation Department.

- **6. General Neighborhood/Area Land Uses:** The subject property is located on the south side of University Avenue just west of the 32<sup>nd</sup> Street intersection. The area contains a mix of commercial, institutional and residential uses. It is located at the southwest perimeter of the Drake University campus.
- 7. Applicable Recognized Neighborhood(s): The subject property is in the Drake Neighborhood. The neighborhood association was notified of the public hearing by mailing of the Preliminary Agenda on June 12, 2020 and by mailing of the Final Agenda on June 26, 2020. Additionally, separate notifications of the hearing for this specific item were mailed on June 12, 2020 (20 days prior to the public hearing) and on June 22, 2020 (10 days prior to the public hearing) to the Drake Neighborhood Association and to the primary titleholder on file with the Polk County Assessor for each property within 250 feet of the site.

All agendas and notices are mailed to the primary contact(s) designated by the recognized neighborhood association to the City of Des Moines Neighborhood Development Division on the date of the mailing. The Drake Neighborhood Association notices were mailed to Lori Calhoun, 2808 Cottage Grove Avenue, Des Moines, IA 50311.

- **8. Relevant Zoning History:** N/A.
- **9. PlanDSM: Creating Our Tomorrow Plan Land Use Plan Designation:** Low Density Residential and Low-Medium Residential.
- 10. Applicable Regulations: Taking into consideration the criteria set forth in Chapter 18B of the Iowa Code, the Commission reviews all proposals to amend zoning boundaries or regulations within the City of Des Moines. Such amendments must be in conformance with the comprehensive plan for the City and designed to meet the criteria in 414.3 of the Iowa Code. The Commission may make recommendations to the City Council on conditions to be made in addition to the existing regulations so long as the subject property owner agrees to them in writing. The recommendation of the Commission will be forwarded to the City Council.

# II. ADDITIONAL APPLICABLE INFORMATION

1. PlanDSM Creating Our Tomorrow: The northern 145 feet of the subject property is designated as "Low-Medium Density Residential" on the Future Land Use Map. The remaining portion of the property is designated as "Low-Density Residential. Plan DSM describes this designation as follows:

<u>Low-Medium Density Residential</u>: Areas developed with a mix of single family, duplex and small multi-family units up to 12 units per net acre.

<u>Low Density Residential</u>: Areas developed with primarily single family and two family residential units with up to 6 dwelling.

The applicant is proposing to rezone the property from "P2" District to "MX3" District. The Zoning Ordinance states that "P2 is intended for civic and institutional facilities, such as religious assembly places, cultural or art centers, community centers, schools, infrastructure, recreational facilities, and other institutional facilities." Building types allowed in this district include the General Building, Workshop/Warehouse, Civic Building, and Principal-Use Parking Structure.

The proposed "MX3" District zoning requires the "Community Mixed Use" designation on the Future Land Use Map. Plan DSM describes this designation as follows:

Community Mixed Use: Small- to medium-scale mixed use development, located on high capacity transit corridors or at the intersection of transportation corridors. Community mixed use areas include both a mix of medium density residential and a mix of retail and service establishments designed to attract customers from a large service area encompassing multiple neighborhoods and may include specialty retail that attracts regional customers.

The Zoning Ordinance states that "MX3 is intended for mixed-use nodes and corridors within the city, where residents and visitors may access multiple uses by walking and automobile. This district accommodates higher intensity commercial uses at a smaller scale." Building types allowed in this district include the Storefront Building, Commercial Cottage, Commercial Center, Civic Building and Principal-Use Parking Structure.

- 2. Planning and Design Ordinance: Any development must comply with all applicable site plan and design regulations of the Planning and Design Ordinance. Should the rezoning be approved, the applicant would be required to prepare a site plan and building elevations for review before the property can be occupied by the proposed use.
- 3. Grading & Storm Water Management: Any grading is subject to an approved grading permit and soil erosion control plan, as well as a Stormwater Pollution Protection Plan (SWPPP) approved by the Iowa DNR. Tree removal and mitigation calculations must be submitted with any site plan in accordance with Section 42-550 of the Municipal Code.

### **SUMMARY OF DISCUSSION**

<u>Jann Freed</u> stated Item #7 can be moved to the consent as the applicant agrees with staff recommendations.

<u>Jann Freed</u> asked if any members of the public or the Commission had any concerns about moving Item #7 to the consent agenda. None requested to speak.

<u>Dory Briles</u> made a motion to move Item #7 to the consent agenda. Motion Carried 12-0

# **COMMISSION ACTION:**

<u>Greg Jones</u> made a motion for approval of Part A) the proposed rezoning to "MX3" District be found **not** in conformance with the PlanDSM: Creating Our Tomorrow Plan Land Use Plan designations of "Low Density Residential" and "Low-Medium Density Residential.", Part B) amending the PlanDSM: Creating Our Tomorrow Plan Land Use Plan designation from "Low Density Residential" and "Low-Medium Residential" to "Community Mixed Use" and Part C) **APPROVAL** of rezoning the subject property from "P2" Public, Civic and Institutional District to "MX3" Mixed Use District subject to the following conditions:

- 1. The site shall be brought into conformance with current landscaping standards with any site plan.
- 2. Permitted uses shall be limited to self-service storage, and uses allowed in common by the "MX3" and the "RX1" Districts.

Motion passed: 12-0

Respectfully submitted,

Michael Ludwig, AICP Planning Administrator


MGL:tjh



Grasso Proper										File #
for property lo Drake Universi		: 3206 เ	Jniversi	ty Avenue	. Th	e subject prop	erty is own	ed by	2	1-2020-4.10
Description of Action	map de	esignati		Low Densi		errow Comprehe esidential and L				
PlanDSM Futu	re Land	Use	100			n Density Reside y Mixed Use.	ential and Lo	w Dens	ity Re	sidential.
Mobilizing Ton Transportation			No Pla	inned Impr	over	nents.				
Current Zoning	g Distric	t	"P2" P	Public, Civic and Institutional District.						
Proposed Zoni	ing Dist	rict	"MX3"	Mixed Use	Dis	trict.				
Consent Card	Respon	ses	In Fav	or	No	t In Favor	Undetermi	ned	% O	oposition
Outside Area (	200 feet	:)	0		0					
Within Subject	Proper	ty								
Plan and Zonir		Appro	val	Х		Required 6/7		Yes		_
Commission A	ction	Denia	ıl			the City Council		No		Х

# Grasso Properties One, LLC, 3206 University Avenue

#### 21-2020-4.10




1 inch = 142 feet

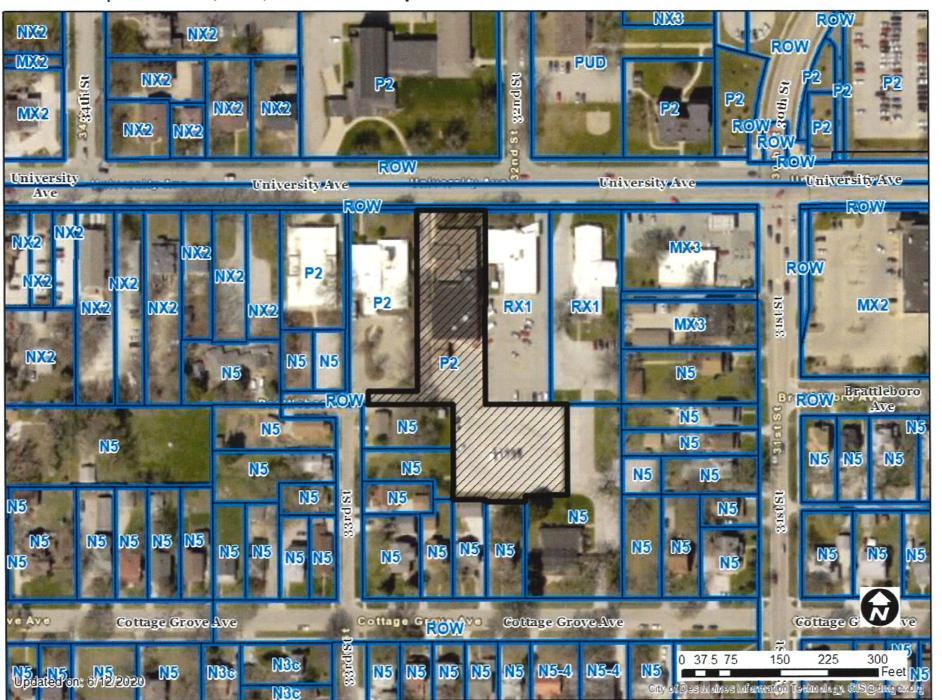
Grasso Proper										File #
for property lo Drake Univers		: 3206 l	Jniversi	ty Avenue	. Th	e subject prop	erty is own	ed by	ZC	N2020-00062
Description of Action	allow th	ne base	ment of	the existing	g Dr	vic and Institutic ake University b f-Service Storag	ouilding used			d Use District, to usiness or
PlanDSM Futu	re Land	Use				n Density Reside y Mixed Use.	ential and Lo	w Dens	ity Re	sidential.
Mobilizing Ton Transportation			No Pla	nned Impr	over	nents.				
Current Zoning	g Distric	t	"P2" P	ublic, Civic	and	I Institutional Dis	strict.			
Proposed Zoni	ing Disti	rict	"MX3"	Mixed Use	Dis	trict.				
Consent Card	Respon	ses	In Fav	or	No	t In Favor	Undetermi	ned	% 0	pposition
Outside Area (	200 feet	)	2		1					
Within Subject	Proper	ty								
Plan and Zonir	•	Appro	val	Х		Required 6/7		Yes		
Commission A	ction	Denia	I			the City Coun	ncil	No		Х

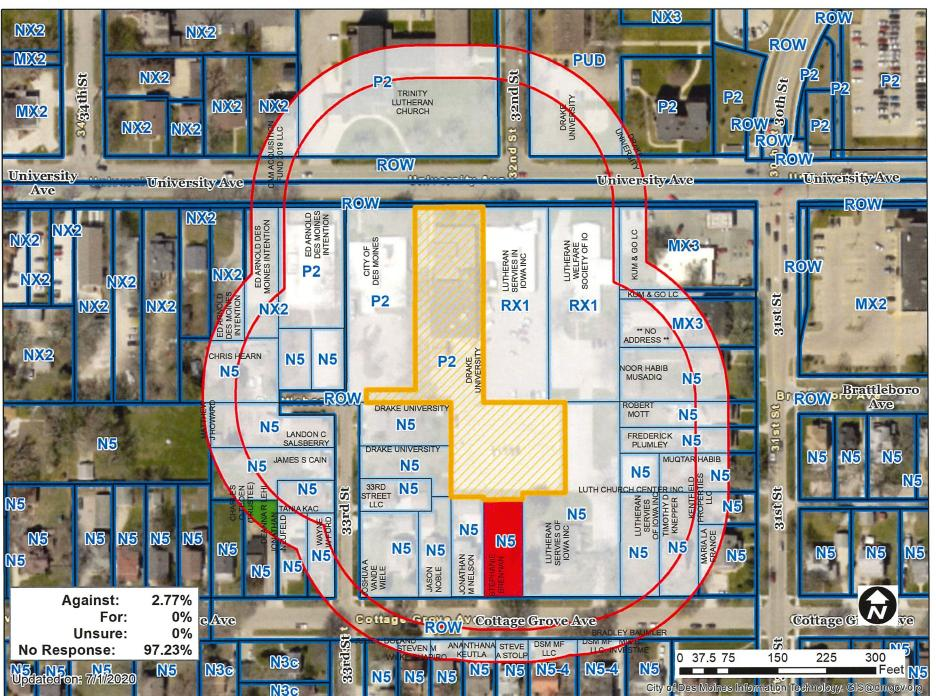
# Grasso Properties One, LLC, 3206 University Avenue

## ZON2020-00062



1 inch = 142 feet





Item: ZON2020	-00062	Date: _	6-25-20
(am) (am not) in	favor of the re	quest:	
(Circle One)	Print Name: _		
RECEIVED	Signature:		
JUN 3 0 2020	Address:	3303	ioniversity
- 2020		g this request	may be listed below:
	¥.		
		1111 1 31 1011	11

Item: ZON2020-00062 Date: <u>6-24-20</u>
L (am) (am not) in favor of the request:
(Circle One) Print Name: DEANNA LEHL
BECEIVED Signature Alguer Land
2211 C Harris Alla
Reason for opposing or approving this request may be listed below:
No Ob Jection-
: 
ZON2020-00062
Item: Date: 0/25/200
I (am) (am not) in favor of the request:
I (am) (am not) in favor of the request:  (Circle One) Print Name: Stephanie Brennah
I (am) (am not) in favor of the request:  (Circle One)  Print Name: Stephanie Brennah  RECEL  Signature: Signature: Signature: Print Name: Stephanie Brennah
I (am) (am not) in favor of the request:  (Circle One) Print Name: Stephanie Brennah
I (am) (am not) in favor of the request:  (Circle One)  Print Name: Stephanie Brennah  RECEL  Signature: Signature: Signature: Print Name: Stephanie Brennah
I (am) (am not) in favor of the request:  (Circle One)  Print Name: Stephanie Brennah  Signature: Signature: Address: 3127 CoHage Gove Ave  Reason for opposing or approving this request may be listed below:
I (am) (am not) in favor of the request:  (Circle One)  Print Name: Stephanie Brennah  Signature: Manage Grove Ave  Address: 3127 Cottage Grove Ave  Reason for opposing or approving this request may be listed below:  There is no clear plan for the property  Use and we want it to stay P2
I (am) (am not) in favor of the request:  (Circle One)  Print Name: Stephanie Brennah  Signature: Manage Grove Ave  Address: 3127 Cottage Grove Ave  Reason for opposing or approving this request may be listed below:  There is no clear plan for the property  Use and we want it to stay P2
I (am) (am not) in favor of the request:  (Circle One)  Print Name: Stephanie Brennah  Signature: Manual Signature: Manu