Roll Call Number	

Agenda	Item	Number
Ü		17

SET HEARING FOR APPROVAL OF DOCUMENTS FOR VACATION OF ALLEY RIGHT-OF-WAY AND PORTIONS OF 26TH STREET AND UNIVERSITY AVENUE RIGHT-OF-WAY ADJOINING 2530 UNIVERSITY AVENUE AND CONVEYANCE OF CERTAIN FEE AND EASEMENT INTERESTS TO ND DRAKE MULTIFAMILY, LLC FOR \$25,988.00; AND CONVEYANCE OF CERTAIN FEE AND EASEMENT INTERESTS THEREIN TO LUTHERAN CHURCH OF HOPE FOR \$1,055.00; AND ACCEPTANCE OF A PERMANENT EASEMENT FOR PUBLIC INGRESS AND EGRESS

WHEREAS, on January 27, 2020, by Roll Call No. 20-0140, the City Council of the City of Des Moines, Iowa voted to receive and file a recommendation from the City Plan and Zoning Commission to approve a request from ND Drake Multifamily, LLC, owner of property at 2530 University Avenue, to vacate the following portions of street and alley rights-of-way, subject to the reservation of any necessary easements for all existing utilities in place until such time that they are abandoned or relocated; subject to the reservation of any necessary easements to allow public access to the remaining alley right-of-way from 26th Street; subject to the provision that any construction on the proposed vacated right-of-way shall be in accordance with all administrative comments from Traffic and Transportation as part of the Site Plan review; and further subject to the conveyance of all necessary alley right-of-way and easement rights to Lutheran Church of Hope, owner of 2500 University Avenue:

- 1. Adjoining north/south alley between 25th Street and 26th Street from University Avenue to point 281 feet to the south;
- 2. Adjoining air rights in a 4-foot by 13-foot segment to the south side of University Avenue and a 2-foot by 28-foot segment to the east side of 26th Street; and
- 3. Adjoining subsurface rights in the south 2 feet of University Avenue and the east 4 feet of 26th Street; and

WHEREAS, ND Drake Multifamily, LLC, owner of property at 2530 University Avenue, has offered to the City of Des Moines ("City") the purchase price of \$25,988.00 for the purchase of a portion of the vacated north/south alley right-of-way between 25th Street and 26th Street from University Avenue to a point 281 feet to the south, a Permanent Easement for Air Space Above City-owned Property, and a Permanent Easement for Subsurface Building Encroachment in portions of vacated 27th Street and vacated University Avenue, all adjoining 2530 University Avenue, Des Moines, Iowa, for assemblage with the adjoining property for development with a 4-story mixed use building, which includes building footings, and architectural element encroachments, which price reflects the fair market value of the Property as determined by the City's Real Estate Division; and

WHEREAS, Lutheran Church of Hope, owner of property at 2500 University Avenue, has offered to the City the purchase price of \$1,055.00 for the purchase of the portion of the vacated north/south alley right-of-way adjoining 2500 University Avenue, Des Moines, Iowa, in order to eliminate an existing building encroachment into the alley, which price reflects the fair market value of the Property as determined by the City's Real Estate Division; and

WHEREAS, prior to closing on the conveyance to ND Drake Multifamily, LLC, the City of Des Moines shall convey the portion of vacated alley, a Permanent Easement for Building Setback, and a Non-

Roll Call Number		Agenda Item Number
Date	March 23, 2020	

Exclusive Permanent Easement for Ingress and Egress to Lutheran Church of Hope; in order to satisfy the fourth City Plan and Zoning Commission vacation condition; and

WHEREAS, prior to closing on the conveyance to ND Drake Multifamily, LLC, ND Drake Multifamily, LLC must deliver City with a fully executed Permanent Easement for Building Maintenance and a fully executed Permanent Easement for Subsurface Building Encroachment by and between ND Drake Multifamily, LLC as Grantor and Lutheran Church of Hope as Grantee, which shall allow Lutheran Church of Hope to access the western exterior of the church building in order to perform repairs and maintenance as necessary, and to access the existing fats, oils and grease ("FOG") discharge interceptor located below the alley in order to operate, repair and maintain said FOG interceptor; and

WHEREAS, the City has no known current or anticipated public need for the property proposed to be vacated and conveyed, subject to reservation of easements therein and further subject to ND Drake Multifamily, LLC granting City a Permanent Easement for Public Ingress and Egress, and the City will not be inconvenienced by the vacation and sale of said property.

NOW, THEREFORE, BE IT RESOLVED by the City Council of the City of Des Moines, Iowa, that:

- 1. That the City Council of the City of Des Moines, Iowa, shall consider adoption of an ordinance permanently vacating the following portions of street and alley right-of-way adjoining 2530 University Avenue, Des Moines, Iowa:
 - 1. Adjoining north/south alley between 25th Street and 26th Street from University Avenue to point 281 feet to the south;
 - 2. Adjoining air rights in a 4-foot by 13-foot segment to the south side of University Avenue and a 2-foot by 28-foot segment to the east side of 26th Street; and
 - 3. Adjoining subsurface rights in the south 2 feet of University Avenue and the east 4 feet of 26th Street;

legally described as follows:

Alley

THE NORTH/SOUTH ALLEY LYING EAST OF AND ADJOINING LOTS 38-44 EXCEPT THE NORTH 7.00 FEET OF SAID NORTH/SOUTH ALLEY, DRAKE UNIVERSITY'S SECOND ADDITION TO THE CITY OF DES MOINES, AN OFFICIAL PLAT NOW INCLUDED IN AND FORMING A PART OF THE CITY OF DES MOINES, POLK COUNTY, IOWA AND CONTAINING 0.12 ACRES (5,259 S.F.).

Air Rights Easement AREA "A"

A PART OF THE UNIVERSITY AVENUE RIGHT-OF-WAY, BEING THE EAST 13.00 FEET OF THE WEST 44.00 FEET OF THE SOUTH 4.00 FEET OF THE NORTH 7.00 FEET OF LOT 44 AND



Agenda	Item	Number
C		107

BEING A PART OF DRAKE UNIVERSITY'S SECOND ADDITION TO THE CITY OF DES MOINES, AN OFFICIAL PLAT NOW INCLUDED IN AND FORMING A PART OF THE CITY OF DES MOINES, POLK COUNTY, IOWA, AND LYING BETWEEN ELEVATIONS 197.75 AND 226.35 FEET CITY OF DES MOINES VERTICAL DATUM (REFERENCE GROUND ELEVATION OF 186.25 FEET AT BUILDING ENTRANCE ON UNIVERSITY AVENUE), AND CONTAINING 52 SQUARE FEET.

AND

AREA "B"

A PART OF THE 26TH STREET RIGHT-OF-WAY, BEING A PART OF THE SUBDIVISION OF LOTS 2 AND 4 OF THE OFFICIAL PLAT OF THE NORTHWEST 1/4 OF SECTION 5, TOWNSHIP 78 NORTH, RANGE 24 WEST OF THE 5TH P.M., ALSO BEING THE EAST 2.00 FEET LYING ADJACENT TO THE SOUTH 28.00 FEET OF LOT 43, DRAKE UNIVERSITY'S SECOND ADDITION TO THE CITY OF DES MOINES, AN OFFICIAL PLAT IN THE CITY OF DES MOINES, POLK COUNTY, IOWA, AND LYING BETWEEN ELEVATIONS 198.55 AND 200.55 FEET CITY OF DES MOINES DATUM (REFERENCE GROUND ELEVATION OF 186.25 FEET AT BUILDING ENTRANCE ON 26TH STREET), AND CONTAINING 56 SQUARE FEET.

Subsurface Easement

A PART OF THE UNIVERSITY AVENUE RIGHT-OF-WAY, BEING THE SOUTH 2.00 FEET OF THE NORTH 7.00 FEET OF LOT 44, DRAKE UNIVERSITY'S SECOND ADDITION TO THE CITY OF DES MOINES, AN OFFICIAL PLAT, AND A PART OF THE VACATED 26TH STREET RIGHT-OF-WAY, BEING A PART OF THE SUBDIVISION OF LOTS 2 AND 4 OF THE OFFICIAL PLAT OF THE NORTHWEST 1/4 OF SECTION 5, TOWNSHIP 78 NORTH, RANGE 24 WEST OF THE 5TH P.M., ALSO BEING THE EASTERLY 4.00 FEET LYING WESTERLY OF LOT 43 AND LOT 44 OF SAID DRAKE UNIVERSITY'S SECOND ADDITION, EXCEPT THE NORTH 5.00 FEET THEREOF, ALL NOW INCLUDED IN AND FORMING A PART OF THE CITY OF DES MOINES, POLK COUNTY, IOWA AND CONTAINING 0.01 ACRES (619 S.F.).

2. The City Council of the City of Des Moines, Iowa, proposes to sell a portion of the vacated alley, a Permanent Easement for Building Setback, and a Non-Exclusive Permanent Easement for Ingress and Egress, as legally described and to the grantees and for the consideration identified below, subject to reservation of easements for utilities therein:

Grantee: Lutheran Church of Hope

Consideration: \$1,055.00

Legal Description:

Alley

THE EAST 0.75 FEET OF THE SOUTH 148 FEET OF THE NORTH 192 FEET OF THE ALLEY LYING WEST OF AND ADJACENT TO LOTS 1 THROUGH 5 DRAKE UNIVERSITY'S SECOND ADDITION TO THE CITY OF DES MOINES, AN OFFICIAL PLAT, CITY OF DES MOINES, POLK COUNTY, IOWA AND CONTAINING 111 SQUARE FEET.

Agenda	Item	Number
O		17

Building Setback Easement:

THE EAST 8.6 FEET OF THE SOUTH 185.2 FEET OF THE NORTH 192.2 FEET OF THE VACATED NORTH/SOUTH ALLEY LYING WEST OF AND ADJOINING LOTS 1 THROUGH 5, DRAKE UNIVERSITY'S SECOND ADDITION TO THE CITY OF DES MOINES, AN OFFICIAL PLAT NOW INCLUDED IN AND FORMING A PART OF THE CITY OF DES MOINES, POLK COUNTY, IOWA, EXCEPT THE EAST 0.75 FEET OF THE SOUTH 148.0 FEET OF THE NORTH 192.0 FEET THEREOF, CONTAINING 0.03 ACRES (1,484 S.F.).

Ingress-Egress Easement:

THE EAST 6.0 FEET OF THE SOUTH 230.0 FEET OF THE NORTH 237.0 FEET OF THE VACATED NORTH/SOUTH ALLEY LYING WEST OF AND ADJOINING LOTS 1 THROUGH 5, DRAKE UNIVERSITY'S SECOND ADDITION TO THE CITY OF DES MOINES, AN OFFICIAL PLAT NOW INCLUDED IN AND FORMING A PART OF THE CITY OF DES MOINES, POLK COUNTY, IOWA, EXCEPT THE EAST 0.75 FEET OF THE SOUTH 148.0 FEET OF THE NORTH 192.0 FEET THEREOF, CONTAINING 0.03 ACRES (1,269 S.F.).

3. The City Council of the City of Des Moines, Iowa, further proposes to sell a portion of the vacated alley right-of-way, a Permanent Easement for Air Space Above City-owned Property, and a Permanent Easement for Subsurface Building Encroachment, as legally described and to the grantee and for the consideration identified below, subject to reservation of easements for utilities therein; subject to Grantee granting City a Permanent Easement for Public Ingress and Egress; and further subject to the provision that any construction on the proposed vacated right-of-way shall be in accordance with all administrative comments from Traffic and Transportation as part of the Site Plan review:

Grantee: ND Drake Multifamily, LLC

Consideration: \$25,988.00

Legal Description:

Alley

THE VACATED NORTH/SOUTH ALLEY LYING EAST OF AND ADJOINING LOTS 38-44 EXCEPT THE NORTH 7.00 FEET OF SAID NORTH/SOUTH ALLEY, DRAKE UNIVERSITY'S SECOND ADDITION TO THE CITY OF DES MOINES, AN OFFICIAL PLAT NOW INCLUDED IN AND FORMING A PART OF THE CITY OF DES MOINES, POLK COUNTY, IOWA, EXCEPT THE EAST 0.75 FEET OF THE SOUTH 148.0 FEET OF THE NORTH 192.0 FEET THEREOF, CONTAINING 0.12 ACRES (5,148 S.F.).

Air Rights Easement AREA "A"

A PART OF THE VACATED UNIVERSITY AVENUE RIGHT-OF-WAY, BEING THE EAST 13.00 FEET OF THE WEST 44.00 FEET OF THE SOUTH 4.00 FEET OF THE NORTH 7.00 FEET OF LOT 44 AND BEING A PART OF DRAKE UNIVERSITY'S SECOND ADDITION TO THE CITY OF DES MOINES, AN OFFICIAL PLAT NOW INCLUDED IN AND FORMING A PART OF THE CITY OF DES MOINES, POLK COUNTY, IOWA, AND LYING BETWEEN ELEVATIONS 197.75 AND 226.35 FEET CITY OF DES MOINES VERTICAL DATUM

Ag	enda Item	Number
	,	17
		1 1

(REFERENCE GROUND ELEVATION OF 186.25 FEET AT BUILDING ENTRANCE ON UNIVERSITY AVENUE), AND CONTAINING 52 SQUARE FEET.

AND

AREA "B"

A PART OF THE VACATED 26TH STREET RIGHT-OF-WAY, BEING A PART OF THE SUBDIVISION OF LOTS 2 AND 4 OF THE OFFICIAL PLAT OF THE NORTHWEST 1/4 OF SECTION 5, TOWNSHIP 78 NORTH, RANGE 24 WEST OF THE 5TH P.M., ALSO BEING THE EAST 2.00 FEET LYING ADJACENT TO THE SOUTH 28.00 FEET OF LOT 43, DRAKE UNIVERSITY'S SECOND ADDITION TO THE CITY OF DES MOINES, AN OFFICIAL PLAT IN THE CITY OF DES MOINES, POLK COUNTY, IOWA, AND LYING BETWEEN ELEVATIONS 198.55 AND 200.55 FEET CITY OF DES MOINES DATUM (REFERENCE GROUND ELEVATION OF 186.25 FEET AT BUILDING ENTRANCE ON 26TH STREET), AND CONTAINING 56 SQUARE FEET.

Subsurface Easement

A PART OF THE VACATED UNIVERSITY AVENUE RIGHT-OF-WAY, BEING THE SOUTH 2.00 FEET OF THE NORTH 7.00 FEET OF LOT 44, DRAKE UNIVERSITY'S SECOND ADDITION TO THE CITY OF DES MOINES, AN OFFICIAL PLAT, AND A PART OF THE VACATED 26TH STREET RIGHT-OF-WAY, BEING A PART OF THE SUBDIVISION OF LOTS 2 AND 4 OF THE OFFICIAL PLAT OF THE NORTHWEST 1/4 OF SECTION 5, TOWNSHIP 78 NORTH, RANGE 24 WEST OF THE 5TH P.M., ALSO BEING THE EASTERLY 4.00 FEET LYING WESTERLY OF LOT 43 AND LOT 44 OF SAID DRAKE UNIVERSITY'S SECOND ADDITION, EXCEPT THE NORTH 5.00 FEET THEREOF, ALL NOW INCLUDED IN AND FORMING A PART OF THE CITY OF DES MOINES, POLK COUNTY, IOWA AND CONTAINING 0.01 ACRES (619 S.F.).

- 4. That the meeting of the City Council at which the adoption of said ordinance, the sale and conveyance of such alley right-of-way and permanent easements, and acceptance of a Permanent Easement for Public Ingress and Egress are to be considered shall be April 20, 2020, said meeting to be held at 5:00 p.m., in the City Council Chamber, Richard A. Clark Municipal Service Center, 1551 E. Martin Luther King Jr. Parkway, Des Moines, Iowa.
- 5. That the City Clerk is hereby authorized and directed to publish notice of said proposal in the form hereto attached all in accordance with §362.3 of the Iowa Code.
- 6. Non-project related land sale proceeds are used to support general operating budget expenses: Org EG064090.

Roll Call Number	Agenda Item Number
Date March 23, 2020	
Moved by	_ to adopt.
APPROVED AS TO FORM:	

COUNCIL ACTION	YEAS	NAYS	PASS	ABSENT
COWNIE				
BOESEN				
GATTO				
GRAY				
MANDELBAUM				
VOSS				
WESTERGAARD				
TOTAL				

Lisa A. Wieland, Assistant City Attorney

MOTION CARRIED APPROVED

Mayor Mayor

CERTIFICATE

I, P. KAY CMELIK, City Clerk of said City hereby certify that at a meeting of the City Council of said City of Des Moines, held on the above date, among other proceedings the above was adopted.

IN WITNESS WHEREOF, I have hereunto set my hand and affixed my seal the day and year first above written.

(City Clerk
	-



January 21, 2020

Honorable Mayor and City Council City of Des Moines, Iowa

Members:

Communication from the City Plan and Zoning Commission advising that at their January 16, 2020 meeting, the following action was taken regarding a request from ND Drake Multifamily, LLC (owner) represented by Michael Nelson (officer) to rezone property located at 2530 University Avenue and 1157, 1159, & 1161 26th Street from "MX1" Mixed Use District and "N5" Neighborhood District to "MX2" Mixed Use District, to allow for a 4-story mixed used building with 136 household units and 6,000 square feet of ground floor retail/office use.

COMMISSION RECOMMENDATION:

After public hearing, the members voted 13-0 as follows:

Commission Action:	Yes	Nays	Pass	Absent
Francis Boggus	X			
Dory Briles	X			
Abby Chungath	X			
Jacqueline Easley	X			
Jann Freed	X			
John "Jack" Hilmes	X			
Lisa Howard	X			
Carolyn Jenison	X			
Greg Jones	Х			
William Page	Х			
Rocky Sposato				Х
Steve Wallace	X			
Greg Wattier	X			
Emily Webb	X			

APPROVAL of the proposed rezoning is not in conformance with the PlanDSM Creating Our Tomorrow future land use map, APPROVAL of the requested amendment to PlanDSM Creating Our Tomorrow Plan to revise the future land use designation from Low-Medium Density Residential to Neighborhood Mixed Use on property at 1157 26th Street

and **APPROVAL** of rezoning the subject properties from "MX1" Mixed Use District and "N5" Neighborhood District to "MX2" Mixed Use District.

(21-2019-4.27) & (ZON2019-00241)

Written Responses
2 in Favor
0 in Opposition

STAFF RECOMMENDATION TO THE P&Z COMMISSION

Staff recommends that the Commission find that the proposed rezoning is not in conformance with the PlanDSM Creating Our Tomorrow future land use map.

Staff recommends approval of the requested amendment to PlanDSM Creating Our Tomorrow Plan to revise the future land use designation from Low-Medium Density Residential to Neighborhood Mixed Use on property at 1157 26th Street.

Staff recommends approval of rezoning the subject properties from "MX1" Mixed Use District and "N5" Neighborhood District to "MX2" Mixed Use District.

STAFF REPORT TO THE PLANNING COMMISSION

I. GENERAL INFORMATION

- 1. Purpose of Request: The proposed rezoning would allow construction of a 4-story mixed-use development on the proposed site. The mixed-use development is proposed to consist of 136 residential units (65 micro, 43 studios, 12 one-bedroom, and 16 two-bedroom) and 6,000 square feet of commercial space. The proposed vacations would facilitate the development of the site.
- 2. Size of Site: 47,372 square feet (1.1 acre).
- 3. Existing Zoning (site): "MX1" Mixed Use District and "N5" Neighborhood District.

MX1 is intended for the mixed-use, neighborhood-scale nodes and corridors within the city, where daily uses are accessible by walking from surrounding neighborhoods.

N5 is intended to preserve the scale and character of neighborhoods developed with a mix of bungalow and two-story houses, predominantly in the Victorian Revival, and Arts and Crafts styles pursuant to House D building type.

4. Existing Land Use (site): The site consists of vacant land, a small metal structure, and public alley right-of-way.

5. Adjacent Land Use and Zoning:

North - "P2"; Use includes Drake University.

South – "N5"; Uses include single- and multiple-household residential.

East – "P2"; Use includes First Christian Church and parking lot.

West – "MX1": Use includes a development under construction as a new hotel.

- 6. General Neighborhood/Area Land Uses: The subject property is located in Drake Neighborhood, which is an area consisting of a mix of single-household residential, multiple-household residential, office, commercial, religious, educational, and institutional uses.
- 7. Applicable Recognized Neighborhood(s): The subject property is located in the Drake Neighborhood. The neighborhood association was notified of the public hearing by mailing of the Preliminary Agenda on December 27, 2019 and by mailing of the Final Agenda on January 10, 2020. Additionally, separate notifications of the hearing for this specific item were mailed on December 27, 2019 (20 days prior to public hearing) and January 6, 2020 (10 days prior to public hearing) to the Downtown Des Moines Neighborhood Association and to the primary titleholder on file with the Polk County Assessor for each property within 250 feet of the site.

All agendas and notices are mailed to the primary contact(s) designated by the recognized neighborhood association to the City of Des Moines Neighborhood Development Division on the date of the mailing. The Drake Neighborhood Association notices were mailed to Jennifer Sayers, 1129 28th Street, Des Moines, IA 50311.

- 8. Relevant Zoning History: None.
- 9. PlanDSM: Creating Our Tomorrow Plan Land Use Plan Designation: Neighborhood Mixed Use.
- 10. Applicable Regulations: Taking into the consideration of the criteria set forth in Chapter 18B of the Iowa Code, the Commission reviews all proposals to vacate land dedicated for a specific public purpose, such as for streets and parks, to determine whether the land is still needed for such purpose or may be released (vacated) for other use. The recommendation of the Commission is forwarded to the City Council.

Taking into the consideration of the criteria set forth in Chapter 18B of the lowa Code, the Commission reviews all proposals to amend zoning boundaries or regulations within the City of Des Moines. Such amendments must be in conformance with the comprehensive plan for the City and designed to meet the criteria in 414.3 of the lowa Code. The Commission may make recommendations to the City Council on conditions to be made in addition to the existing regulations so long as the subject property owner agrees to them in writing. The recommendation of the Commission will be forwarded to the City Council.

II. ADDITIONAL APPLICABLE INFORMATION

1. PlanDSM Creating Our Tomorrow: The applicant is requesting that the future land use designation for the property at 1157 26th Street to be amended from "Low-Medium Density Residential" to "Neighborhood Mixed Use". Plan DSM describes these designations as follows:

<u>Low-Medium Density Residential:</u> Areas developed with a mix of single family, duplex and small multi-family units up to 12 units per net acre.

<u>Neighborhood Mixed Use:</u> Small scale mixed use development typically located at the intersection of collector and/or arterial streets and along transportation corridors. Non-residential development is designed to serve the immediate neighborhood and include small retail, offices, restaurants, and service oriented development. Low-medium density residential may be included in mixed use development.

Staff believes it is appropriate to amend this subject property from Low-Medium Density Residential to Neighborhood Mixed Use as the proposed development indicates details that allow transition from University Avenue to the mix of single-household and multiple-household units within the neighborhood.

- 2. Site Plan Requirements: Any development would require compliance with all applicable site plan requirements. Applicable requirements include stormwater management, landscaping, and screening of adjoining residential properties. Any grading is subject to an approved grading permit and soil erosion control plan, as well as a Stormwater Pollution Protection Plan (SWPPP) approved by the Iowa DNR. Tree removal and mitigation calculations must be submitted with any site plan in accordance with Section 42-550 of the Municipal Code.
- 3. Utilities: While no utilities have been identified within the requested ROW, easements must be reserved for any existing utilities until such time that they are abandoned or relocated at the applicant's expense.
- 4. Alley System: The subject north/south alley right-of-way provides access to one-household and multiple-household units between University Avenue and Cottage Grove Avenue and is accessed from both streets. The proposed vacation would impact the ability to provide adequate access to the properties with vehicular access via this alley. The provided site sketch indicates that the developer intends to keep access open to the alley south of the proposed development to Cottage Grove Avenue and via a new paved driveway from 26th Street. Staff recommends approval of the requested vacations subject to reservation of any necessary easements to allow public access to the alley from 26th Street.
- 5. Streets/Sidewalk: There are no structures or individual property owners that would be impacted by the proposed vacation and restricted access. Any future use of the property is subject to compliance with zoning, site plan, and building regulations.
- 6. Parking: Staff notes that the currently proposed number of parking spaces is not compliant with the zoning Ordinance. Staff recommends rezoning of the property to MX2 (already a part of this request) and discussions with the city's engineering staff on how to achieve compliance.

Staff additionally notes that the proposed driveway from the parking lot to University Avenue does not include a pedestrian walkway and only two feet are available to provide that space. Staff notes that it is very likely even without a designated pedestrian walkway, pedestrians would still use this access regardless of provided safety measures. Staff recommends discussions with the city's engineering staff regarding appropriate design elements to facilitate safe use of this space by pedestrians.

SUMMARY OF DISCUSSION

<u>Jacqueline Easley</u> asked if any member of the audience or the Commission desired to speak regarding the item. None were present or requested to speak.

COMMISSION ACTION:

<u>Greg Jones</u> made a motion for approval of the proposed rezoning is not in conformance with the PlanDSM Creating Our Tomorrow future land use map, **APPROVAL** of the requested amendment to PlanDSM Creating Our Tomorrow Plan to revise the future land use designation from Low-Medium Density Residential to Neighborhood Mixed Use on property at 1157 26th Street and **APPROVAL** of rezoning the subject properties from "MX1" Mixed Use District and "N5" Neighborhood District to "MX2" Mixed Use District.

Motion passed: 13-0

Respectfully submitted,

Enk Zuch/


Erik Lundy, AICP Senior City Planner

EML:tjh

Request from ND Drake Multifamily, LLC (owner) represented by Michael Nelson File #							File#			
(officer) for property located at 1157 26th Street.								2	21-2019-4.27	
Description Amend PlanDSM Creating Our Tomorrow's future land use designation from Low-Medium Density Residential to Neighborhood Mixed Use.						ow-Medium				
PlanDSM Future Land Use Current: Low-Medium Density Residential. Proposed: Neighborhood Mixed Use.										
Mobilizing Ton Transportation										
Current Zoning	Distric	t	"N5" N	eighborho	od D	istrict.				
Proposed Zoni	ng Distı	rict	"MX2"	Mixed Use	Dis	trict.				
Consent Card I			In Fav	or		t In Favor	Undetermi	ned	% O	pposition
Outside Area (2 Within Subject			0 0							
Plan and Zonin	g	Appro	val X Required 6/7 Vote of Yes							
Commission A	ction	Denia	I			the City Council No		No		Х

ND Drake Multifamily, LLC, 1157 26th Street

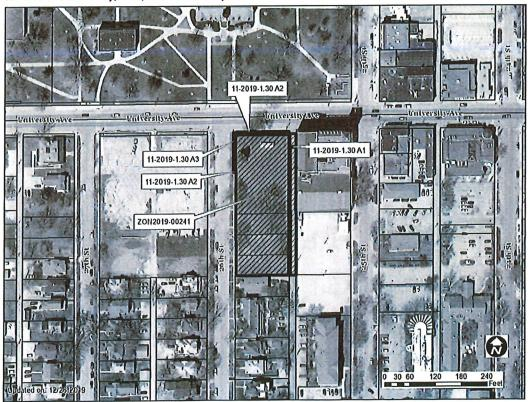
21-2019-4.27



1 Inch = 75 feet

Request from ND Drake Multifamily, LLC (owner) represented by Michael Nelson File #									File #		
(officer) for pro 26th Street.	at 2530 University Avenue and 1157, 1159, & 1161					61	ZON2019-00241				
Description of Action	Use Di	strict, to	rty from "MX1" Mixed Use District and "N5" Neighborhood District to "MX2" Mixed allow for a 4-story mixed used building with 136 household units and 6,000 ground floor retail/office use.								
PlanDSM Future Land Use			Current: Neighborhood Mixed Use and Low-Medium Density Residential. Proposed: Neighborhood Mixed Use.								
Mobilizing Tomorrow Transportation Plan			No planned improvements.								
Current Zoning District			"MX1" Mixed Use District and "N5" Neighborhood District.								
Proposed Zoning District			"MX2" Mixed Use District.								
Consent Card Responses			In Favor		Not In Favor		Undetermined		% Opposition		
Outside Area (200 feet)			2		0						
Within Subject Property											
Plan and Zonir		Approval		Х		Required 6/7		Yes			
Commission A		Denia	1			the City Coun	icil	No		Х	

ND Drake Multifamily, LLC, 2530 University Ave. and 1157, 1159, & 1161 26th St.zon2019-00241 & 11-2019-1.30



1 Inch = 123 feet

ND Drake Multifamily, LLC, 1157 26th Street

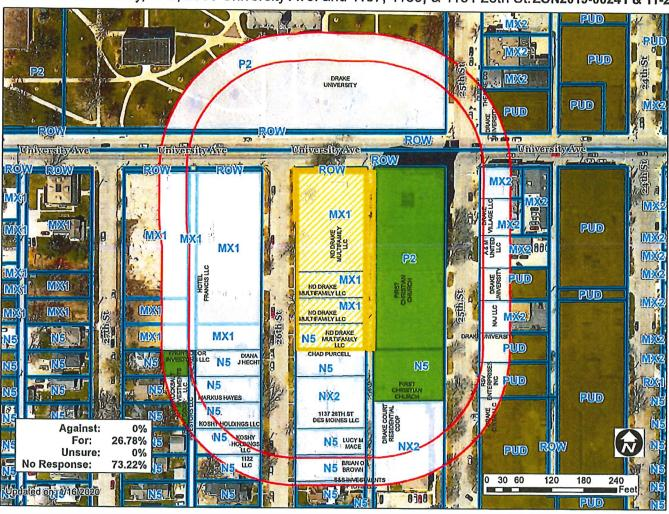
21-2019-4.27



Ū

1 inch = 75 feet

ND Drake Multifamily, LLC, 2530 University Ave. and 1157, 1159, & 1161 26th St. ZON2019-00241 & 11-2019-1.30



S

1 inch = 123 feet

Item ZON2019-00241 &	11-2019-1.30 Date /-9-20つひ	ı
(am) (am not) in favor o	1 1 1 1 1 1 1 1 1 1 1 1 1 1 1 1 1 1 1	13
RECEIVALETO THE I	Print Name Suzanne St	ext ministr
JAN 1 3 2020	Signature AA Do	A Ministr
	Address 2500 University A	ve 50311
Reason for opposing or a	pproving this request may be listed below:	
		77 - 7 - 7 - 7 - 7 - 7 - 7 - 7 - 7 - 7
		The state of the s
ZON2019-00241 & 1	11-2019-1.30 Date 1/8/2020	
(am not) in favor of		
(Circle One)	Front Door Inves	tors
RECEIVED	Print Name Ross L. Poter	son mer.
COMMUNITY DEVELOPMENT	Signature Koss Lelenson	
JAN 1 4 2020	Addites .	DM IA
	proving this request may be listed below:	
In Favor On	rly) if off-street) parki	ng
is a dequat	te for apartments an	1
retail.	, '	
		The state of the s

